

Location:
Section 8, Township 11 North, Range 26
East

Barbour WMA Timber Sale Map 2







Barbour County, AL

Location
Latitude: 31°57'20.90"N
Longitude: 85°27'20.83"W

749.1 +/- Acres

FY25 Sale

-  Clearcut [246.7 +/- Ac]
-  Pine Thinning [191.7 +/- Ac] Thin to 60^2 ft BA
-  Natural Pine/Hardwood Thinning [310.7 +/- Ac] Thin to 60^2 ft BA
-  WFF Boundary

We do not guarantee map scale
and accuracy, timberstand
information, acreage estimates
or any other information.

