

State Lands Division - 2025-2030 Hunting Lease Bid Map

#1 - Chilton County Approximately 160 ± Acres

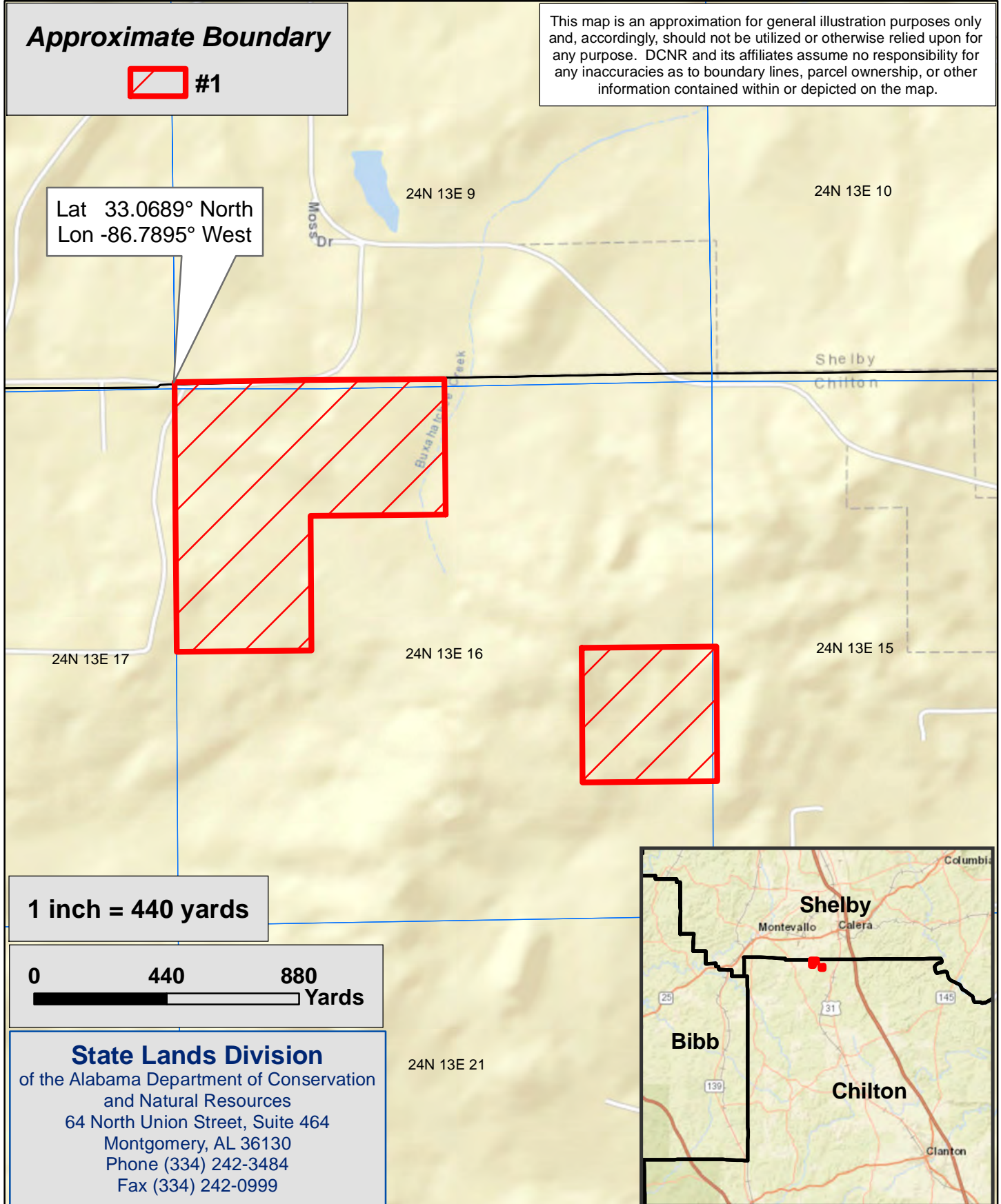


Approximate Boundary



This map is an approximation for general illustration purposes only and, accordingly, should not be utilized or otherwise relied upon for any purpose. DCNR and its affiliates assume no responsibility for any inaccuracies as to boundary lines, parcel ownership, or other information contained within or depicted on the map.

Lat 33.0689° North
Lon -86.7895° West

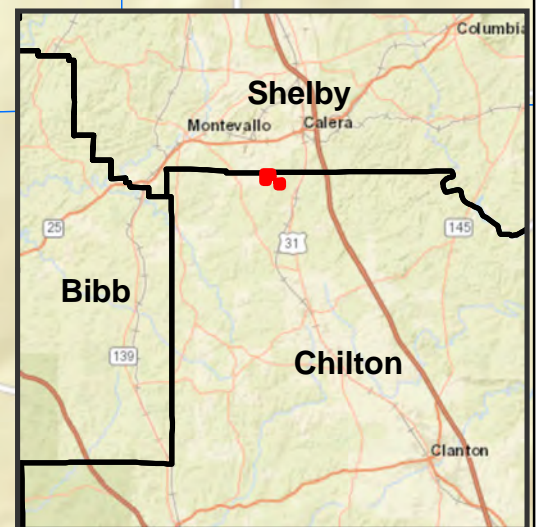


1 inch = 440 yards

0 440 880
Yards

State Lands Division

of the Alabama Department of Conservation
and Natural Resources
64 North Union Street, Suite 464
Montgomery, AL 36130
Phone (334) 242-3484
Fax (334) 242-0999



State Lands Division - 2025-2030 Hunting Lease Bid Map

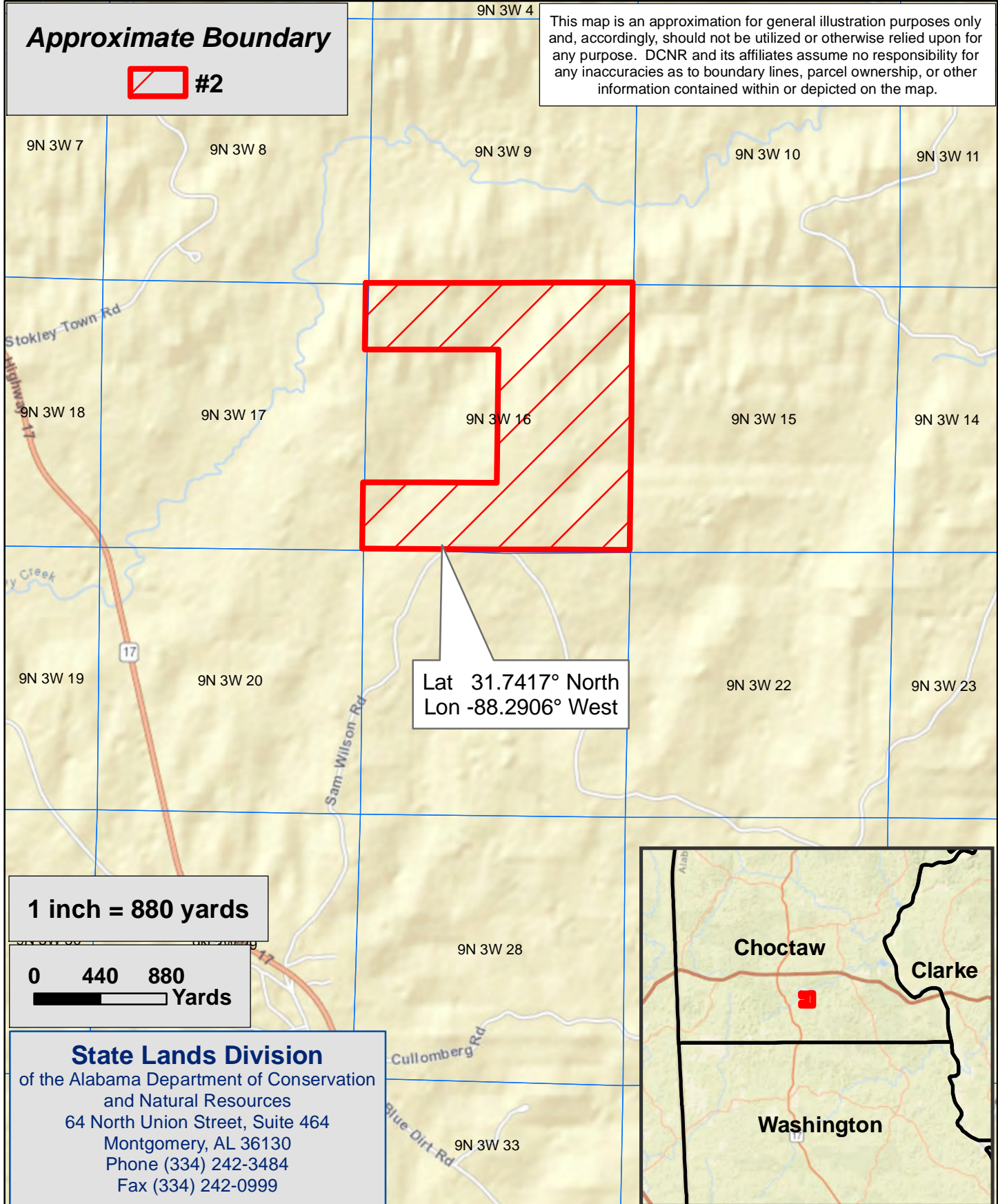
#2 - Choctaw County Approximately 481 ± Acres



Approximate Boundary



This map is an approximation for general illustration purposes only and, accordingly, should not be utilized or otherwise relied upon for any purpose. DCNR and its affiliates assume no responsibility for any inaccuracies as to boundary lines, parcel ownership, or other information contained within or depicted on the map.



State Lands Division - 2025-2030 Hunting Lease Bid Map

#3 - Choctaw County Approximately 40 ± Acres BOW HUNTING ONLY!

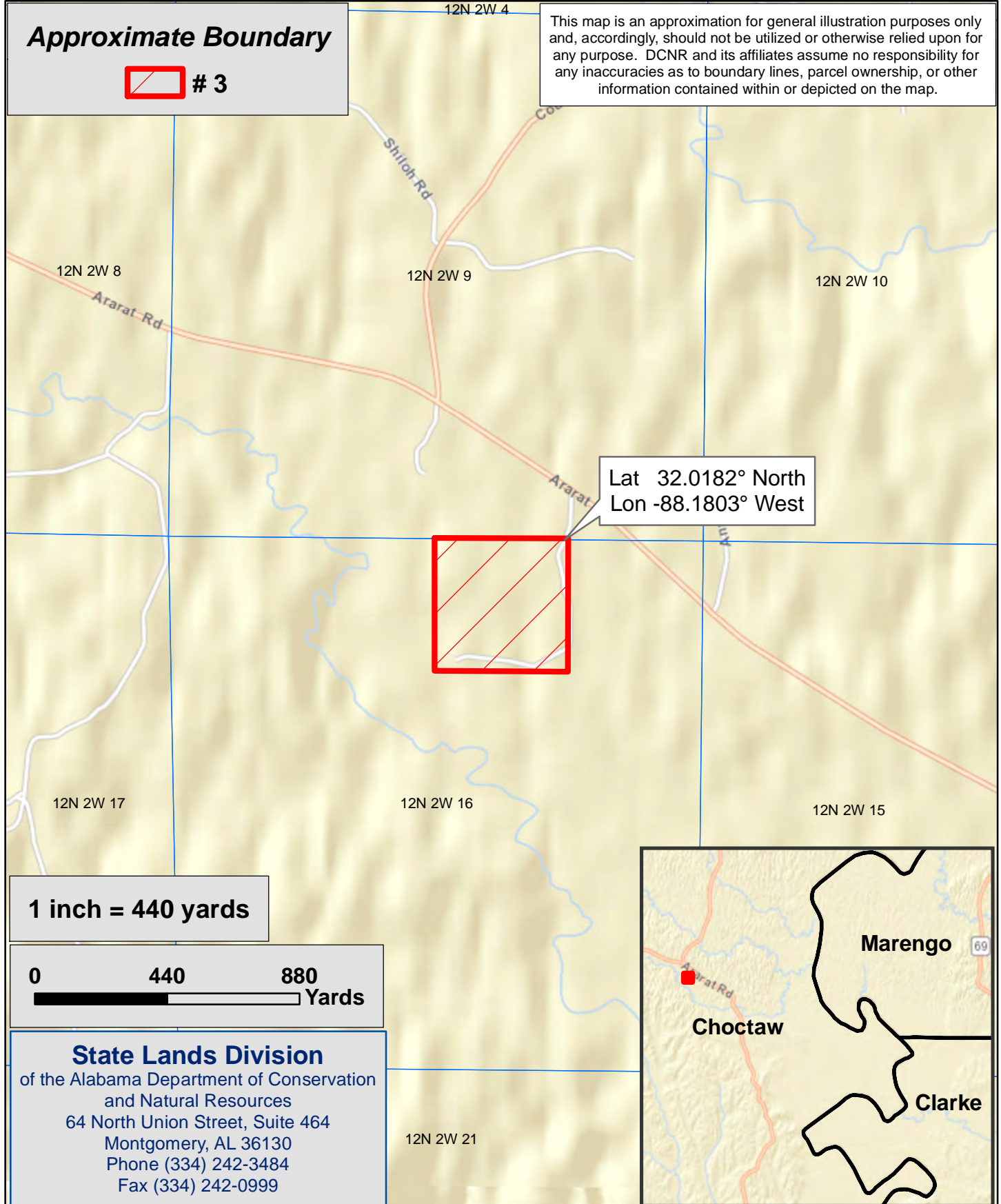


Approximate Boundary



3

This map is an approximation for general illustration purposes only and, accordingly, should not be utilized or otherwise relied upon for any purpose. DCNR and its affiliates assume no responsibility for any inaccuracies as to boundary lines, parcel ownership, or other information contained within or depicted on the map.



1 inch = 440 yards

0 440 880
Yards

State Lands Division

of the Alabama Department of Conservation
and Natural Resources
64 North Union Street, Suite 464
Montgomery, AL 36130
Phone (334) 242-3484
Fax (334) 242-0999

State Lands Division - 2025-2030 Hunting Lease Bid Map

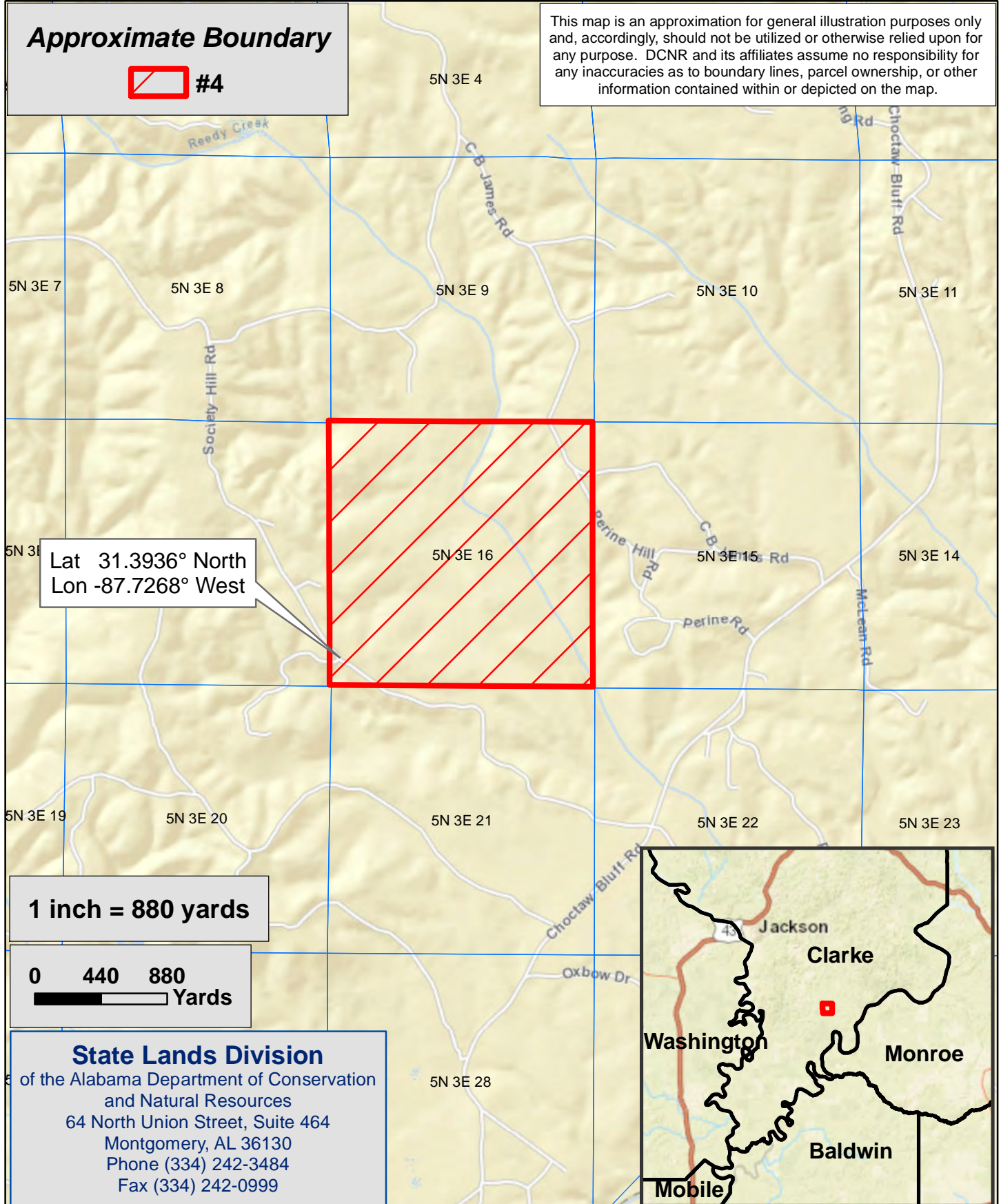
#4 - Clarke County Approximately 643 ± Acres



Approximate Boundary



This map is an approximation for general illustration purposes only and, accordingly, should not be utilized or otherwise relied upon for any purpose. DCNR and its affiliates assume no responsibility for any inaccuracies as to boundary lines, parcel ownership, or other information contained within or depicted on the map.



Lat 31.3936° North
Lon -87.7268° West

1 inch = 880 yards

0 440 880
Yards

State Lands Division

of the Alabama Department of Conservation
and Natural Resources
64 North Union Street, Suite 464
Montgomery, AL 36130
Phone (334) 242-3484
Fax (334) 242-0999

State Lands Division - 2025-2030 Hunting Lease Bid Map

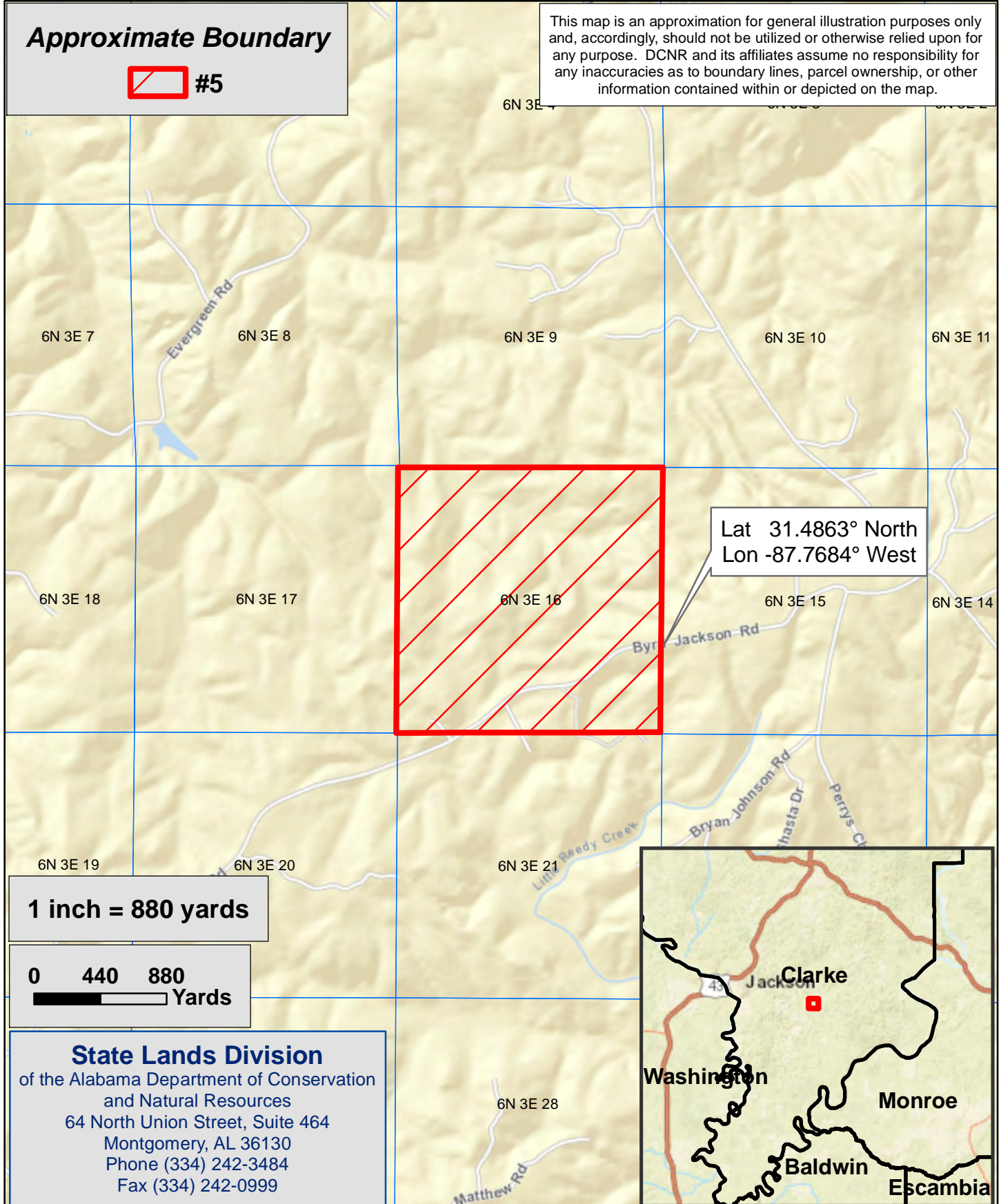
#5 - Clarke County Approximately 635 ± Acres



Approximate Boundary



This map is an approximation for general illustration purposes only and, accordingly, should not be utilized or otherwise relied upon for any purpose. DCNR and its affiliates assume no responsibility for any inaccuracies as to boundary lines, parcel ownership, or other information contained within or depicted on the map.



1 inch = 880 yards

0 440 880
Yards

State Lands Division

of the Alabama Department of Conservation
and Natural Resources
64 North Union Street, Suite 464
Montgomery, AL 36130
Phone (334) 242-3484
Fax (334) 242-0999

State Lands Division - 2025-2030 Hunting Lease Bid Map

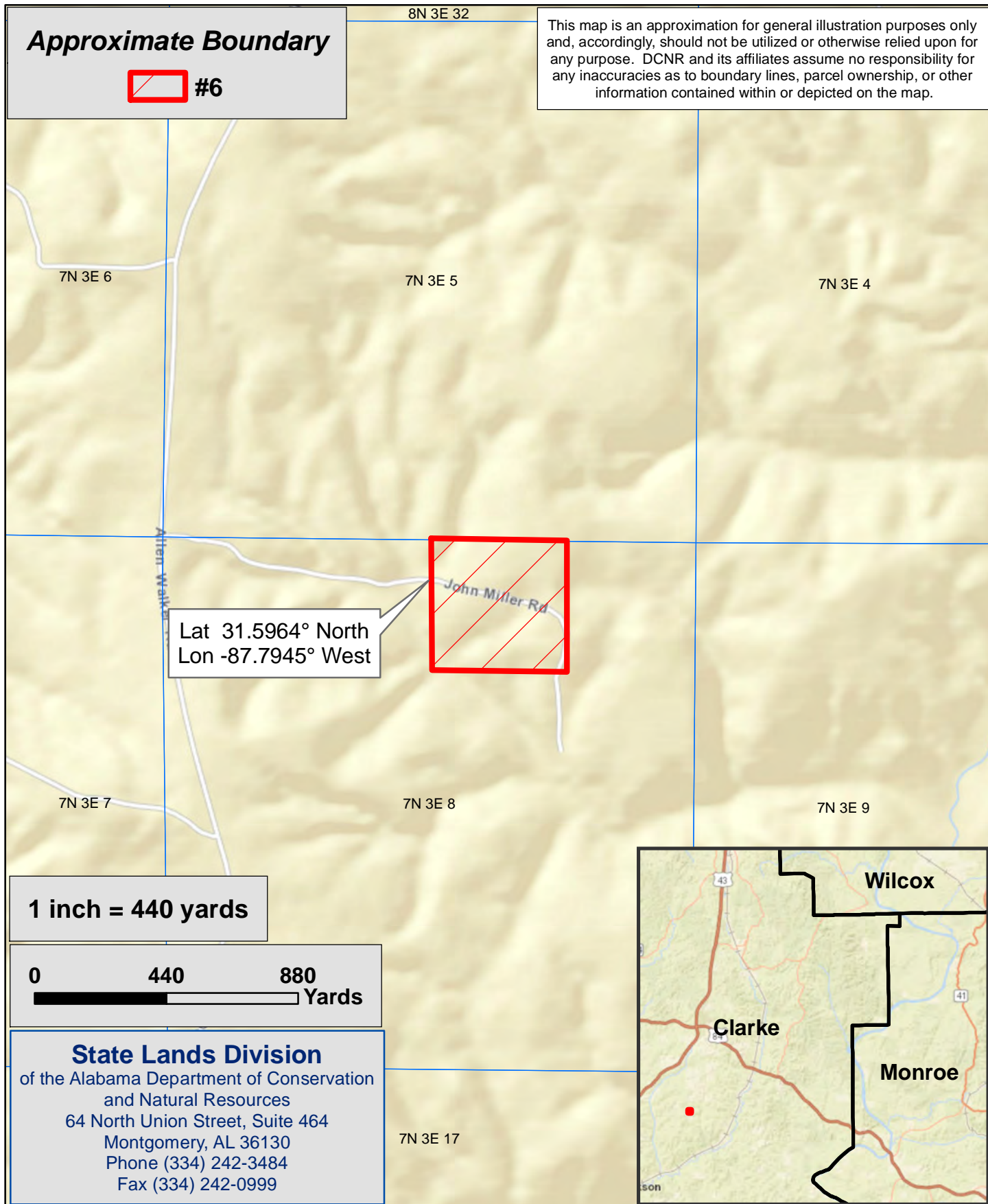
#6 - Clarke County Approximately 40 ± Acres



Approximate Boundary



This map is an approximation for general illustration purposes only and, accordingly, should not be utilized or otherwise relied upon for any purpose. DCNR and its affiliates assume no responsibility for any inaccuracies as to boundary lines, parcel ownership, or other information contained within or depicted on the map.



State Lands Division - 2025-2030 Hunting Lease Bid Map

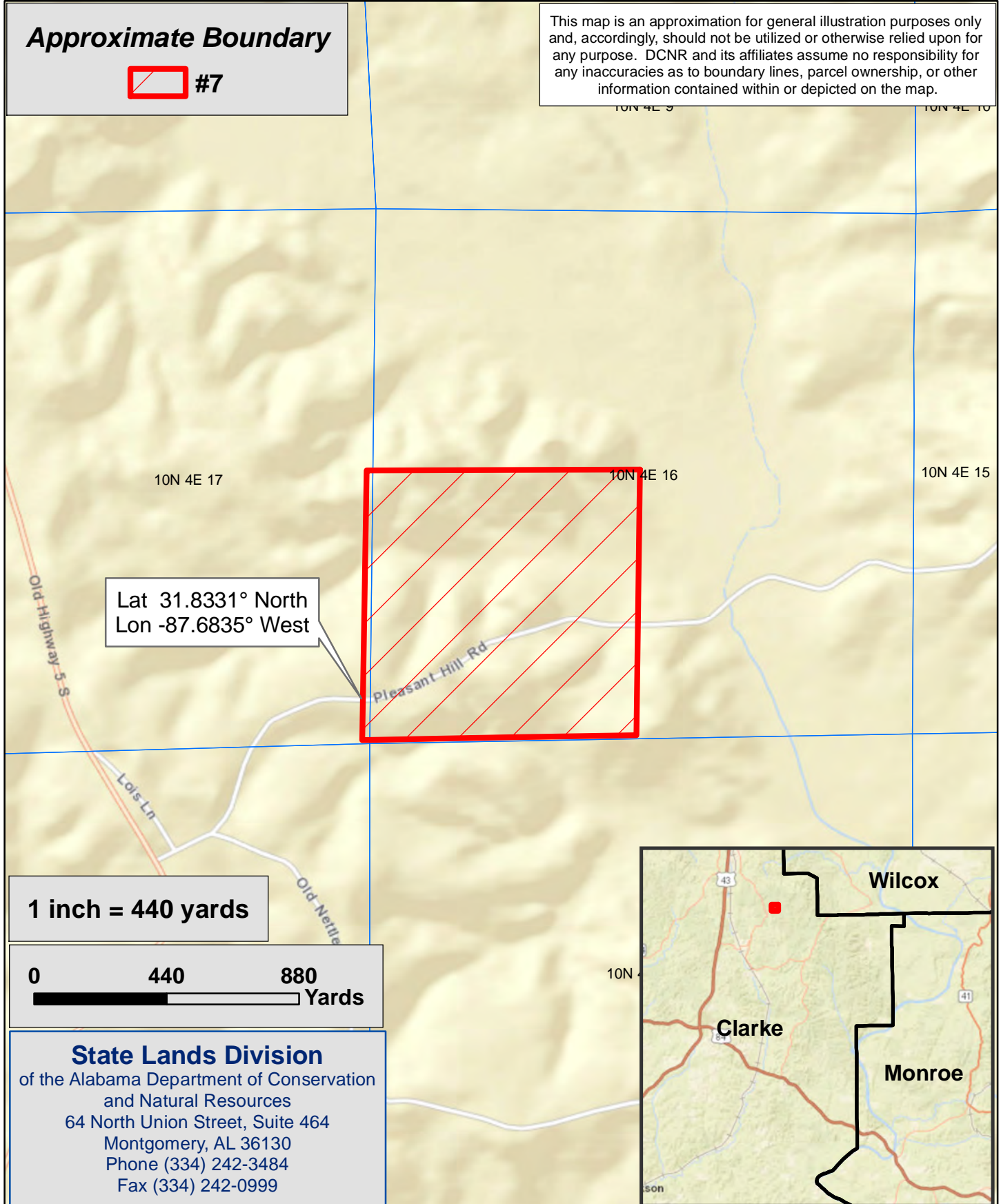
#7 - Clarke County Approximately 160 ± Acres



Approximate Boundary



This map is an approximation for general illustration purposes only and, accordingly, should not be utilized or otherwise relied upon for any purpose. DCNR and its affiliates assume no responsibility for any inaccuracies as to boundary lines, parcel ownership, or other information contained within or depicted on the map.



10N 4E 17

10N 4E 16

10N 4E 15

Lat 31.8331° North
Lon -87.6835° West

Pleasant Hill Rd

1 inch = 440 yards

0 440 880
Yards

State Lands Division

of the Alabama Department of Conservation
and Natural Resources
64 North Union Street, Suite 464
Montgomery, AL 36130
Phone (334) 242-3484
Fax (334) 242-0999

Wilcox

Clarke

Monroe

State Lands Division - 2025-2030 Hunting Lease Bid Map

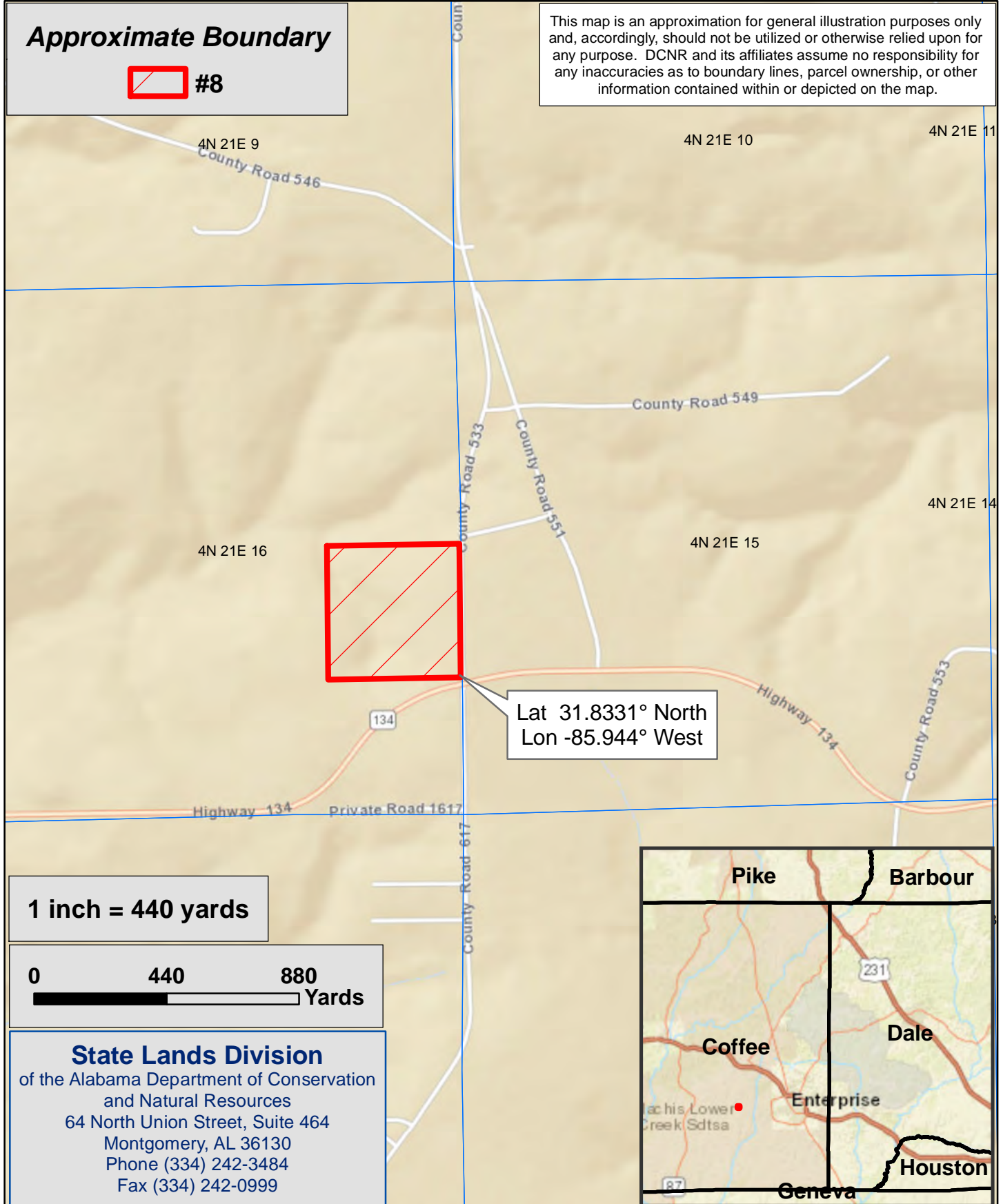
#8 - Coffee County Approximately 40 ± Acres BOW HUNTING ONLY!



Approximate Boundary



This map is an approximation for general illustration purposes only and, accordingly, should not be utilized or otherwise relied upon for any purpose. DCNR and its affiliates assume no responsibility for any inaccuracies as to boundary lines, parcel ownership, or other information contained within or depicted on the map.

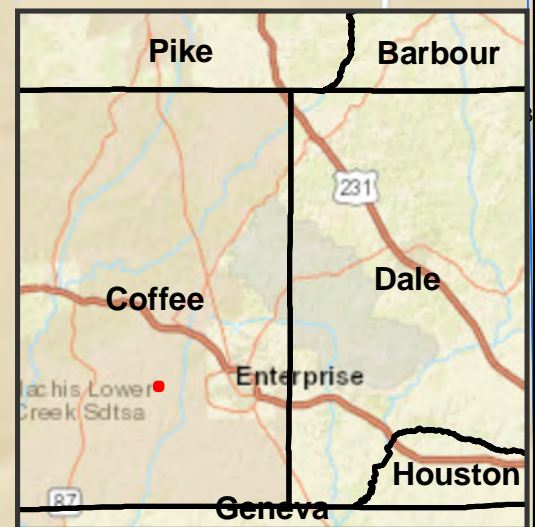


1 inch = 440 yards

0 440 880
Yards

State Lands Division

of the Alabama Department of Conservation
and Natural Resources
64 North Union Street, Suite 464
Montgomery, AL 36130
Phone (334) 242-3484
Fax (334) 242-0999



State Lands Division - 2025-2030 Hunting Lease Bid Map

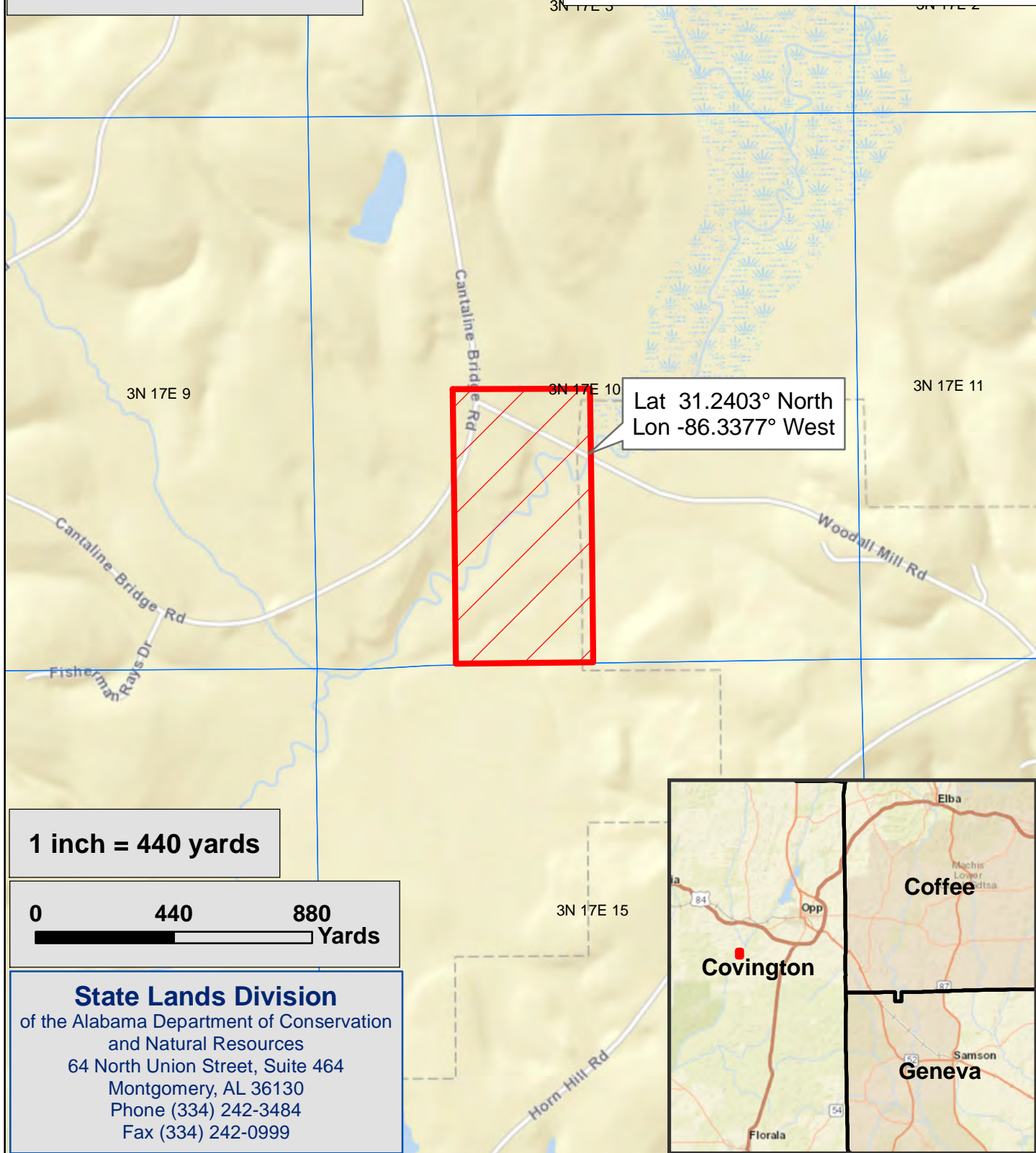
#9 - Covington County Approximately 80 ± Acres BOW HUNTING ONLY!



Approximate Boundary



This map is an approximation for general illustration purposes only and, accordingly, should not be utilized or otherwise relied upon for any purpose. DCNR and its affiliates assume no responsibility for any inaccuracies as to boundary lines, parcel ownership, or other information contained within or depicted on the map.

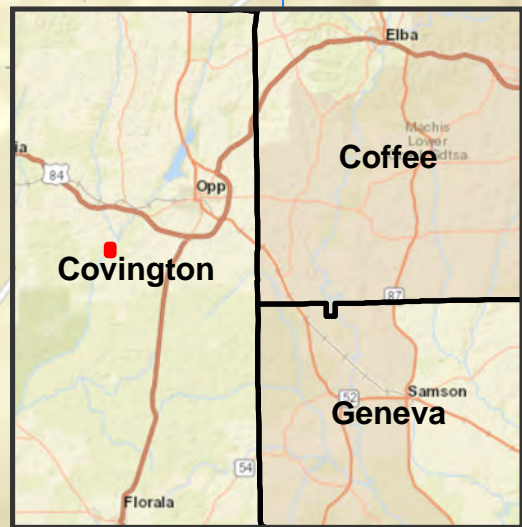


1 inch = 440 yards

0 440 880
Yards

State Lands Division

of the Alabama Department of Conservation
and Natural Resources
64 North Union Street, Suite 464
Montgomery, AL 36130
Phone (334) 242-3484
Fax (334) 242-0999



State Lands Division - 2025-2030 Hunting Lease Bid Map

#10 - DeKalb County Approximately 240 ± Acres BOW HUNTING ONLY!



Approximate Boundary



#10

This map is an approximation for general illustration purposes only and, accordingly, should not be utilized or otherwise relied upon for any purpose. DCNR and its affiliates assume no responsibility for any inaccuracies as to boundary lines, parcel ownership, or other information contained within or depicted on the map.

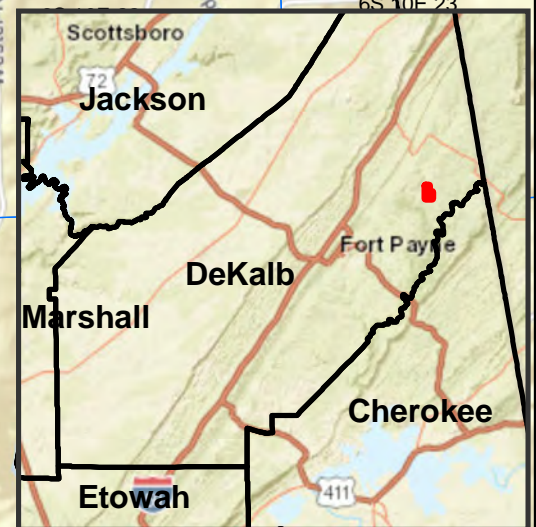
Lat 34.5229° North
Lon -85.5956° West

1 inch = 880 yards

0 440 880
Yards

State Lands Division

of the Alabama Department of Conservation
and Natural Resources
64 North Union Street, Suite 464
Montgomery, AL 36130
Phone (334) 242-3484
Fax (334) 242-0999



State Lands Division - 2025-2030 Hunting Lease Bid Map

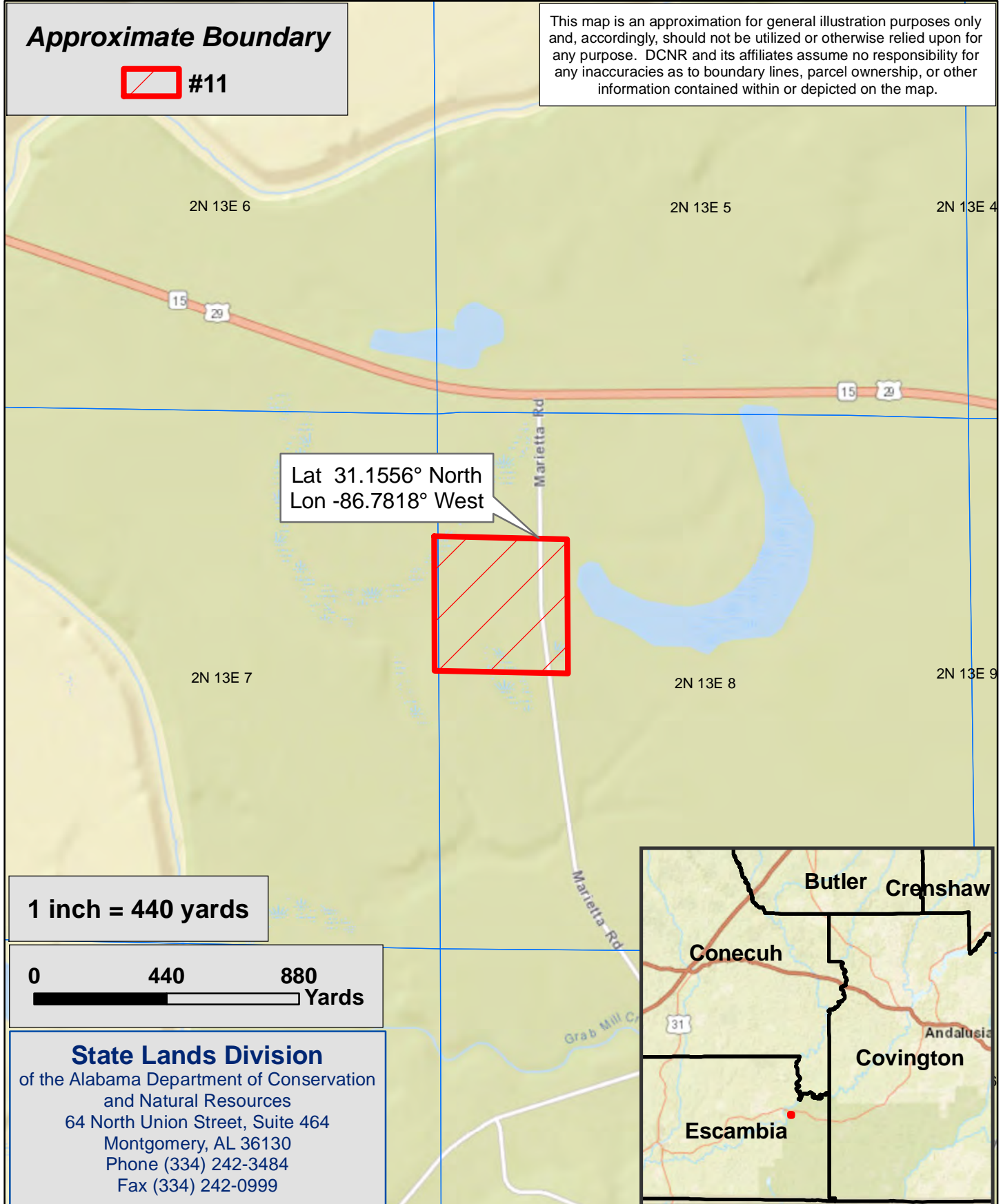
#11 -Escambia County Approximately 40 ± Acres BOW HUNTING ONLY!



Approximate Boundary



This map is an approximation for general illustration purposes only and, accordingly, should not be utilized or otherwise relied upon for any purpose. DCNR and its affiliates assume no responsibility for any inaccuracies as to boundary lines, parcel ownership, or other information contained within or depicted on the map.

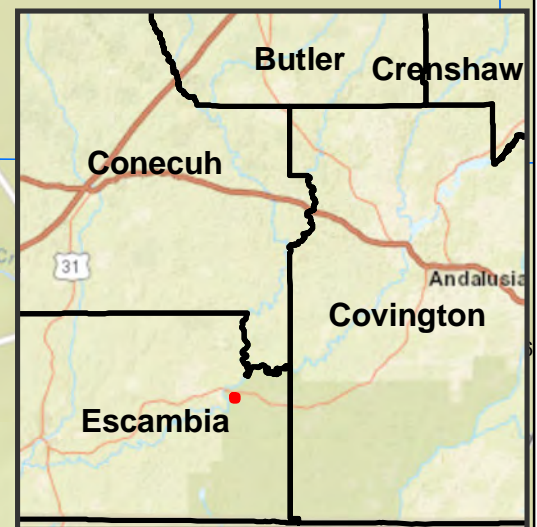


1 inch = 440 yards

0 440 880
Yards

State Lands Division

of the Alabama Department of Conservation
and Natural Resources
64 North Union Street, Suite 464
Montgomery, AL 36130
Phone (334) 242-3484
Fax (334) 242-0999



State Lands Division - 2025-2030 Hunting Lease Bid Map

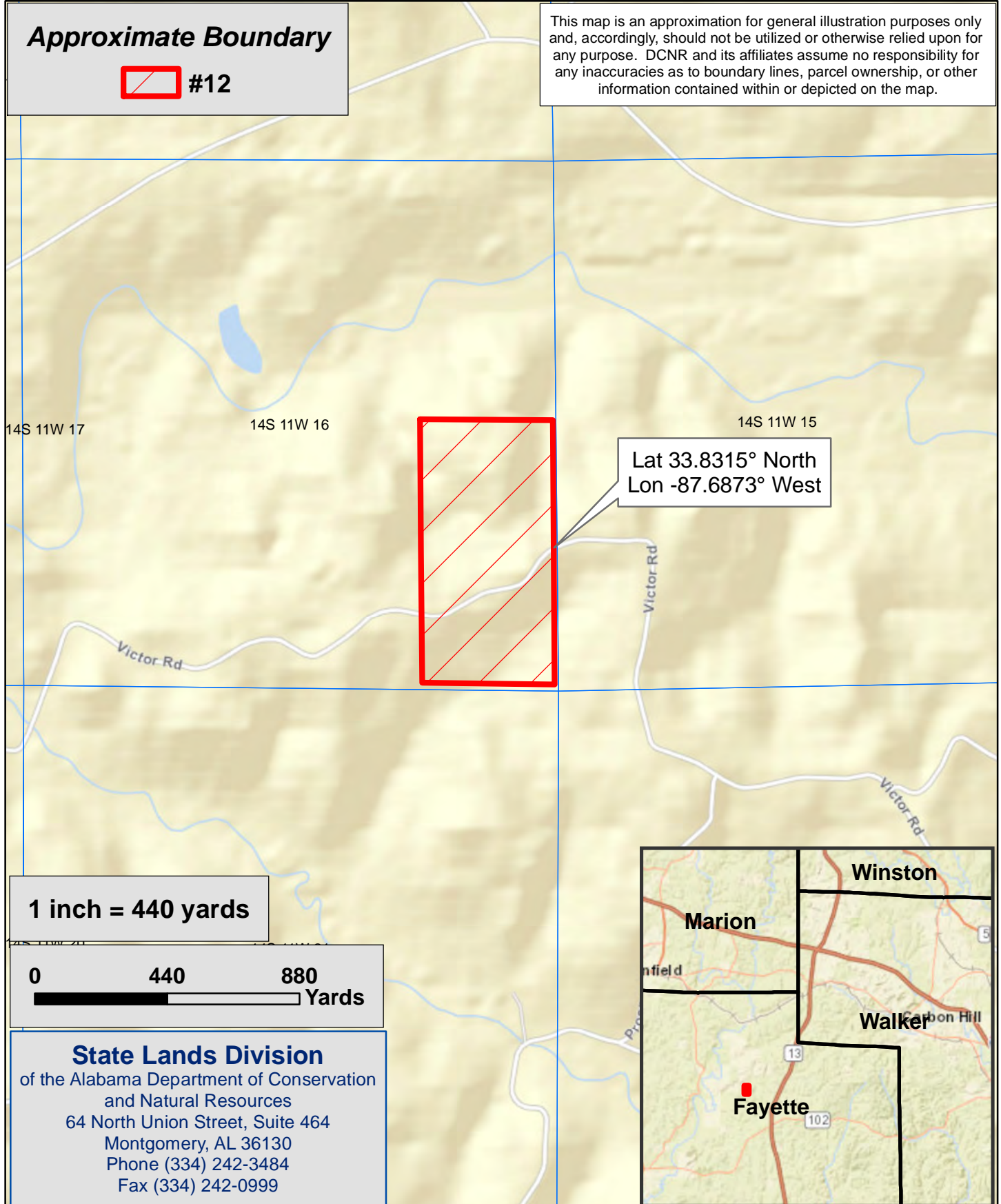
#12 - Fayette County Approximately 80 ± Acres



Approximate Boundary



This map is an approximation for general illustration purposes only and, accordingly, should not be utilized or otherwise relied upon for any purpose. DCNR and its affiliates assume no responsibility for any inaccuracies as to boundary lines, parcel ownership, or other information contained within or depicted on the map.

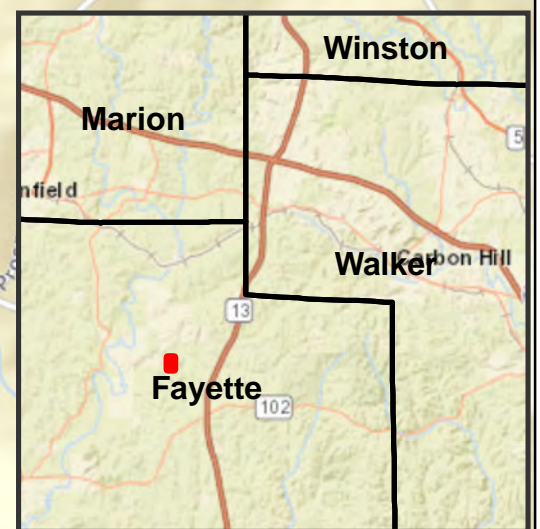


1 inch = 440 yards

0 440 880
Yards

State Lands Division

of the Alabama Department of Conservation
and Natural Resources
64 North Union Street, Suite 464
Montgomery, AL 36130
Phone (334) 242-3484
Fax (334) 242-0999



State Lands Division - 2025-2030 Hunting Lease Bid Map

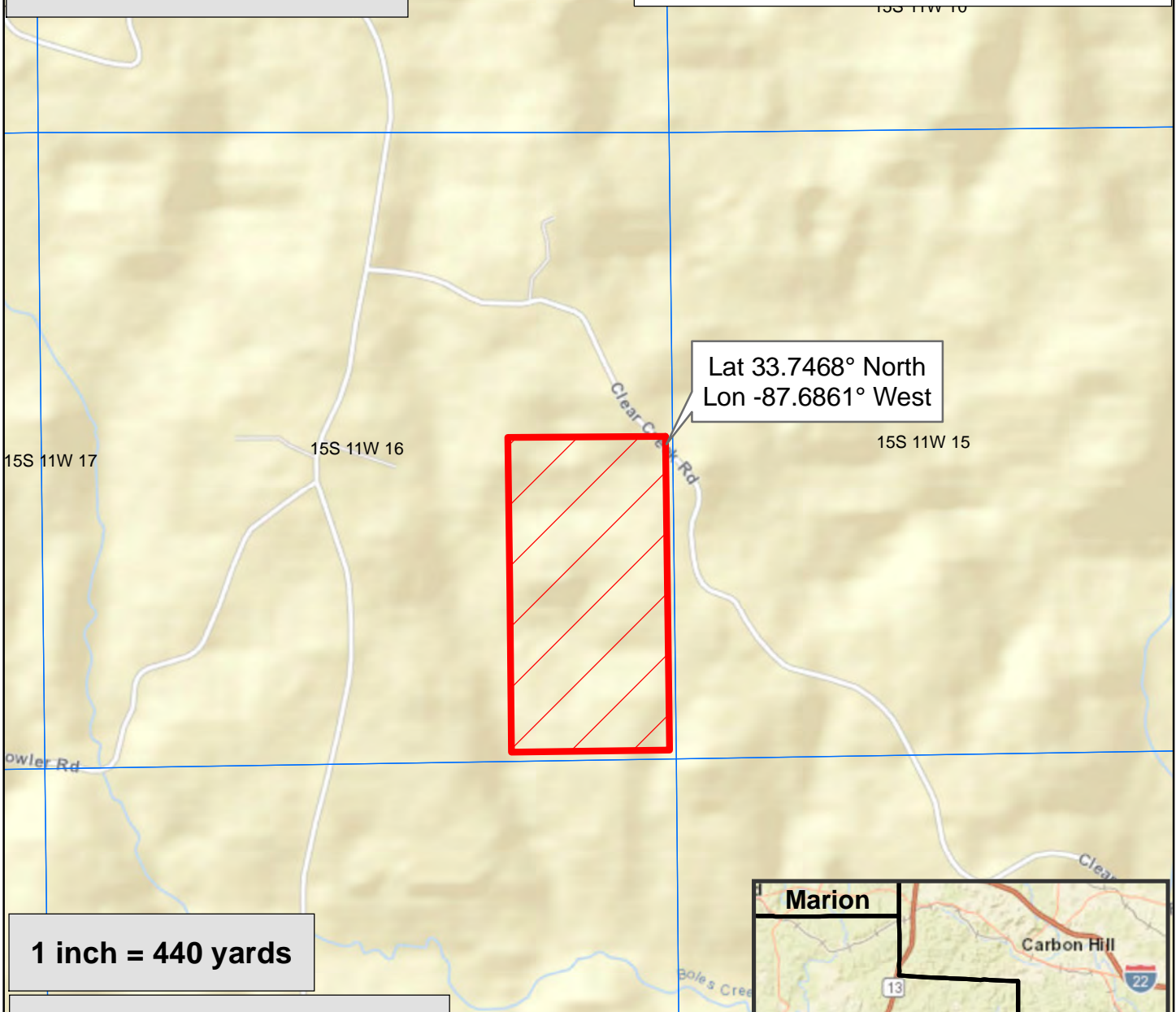
#13 - Fayette County Approximately 80 ± Acres



Approximate Boundary



This map is an approximation for general illustration purposes only and, accordingly, should not be utilized or otherwise relied upon for any purpose. DCNR and its affiliates assume no responsibility for any inaccuracies as to boundary lines, parcel ownership, or other information contained within or depicted on the map.

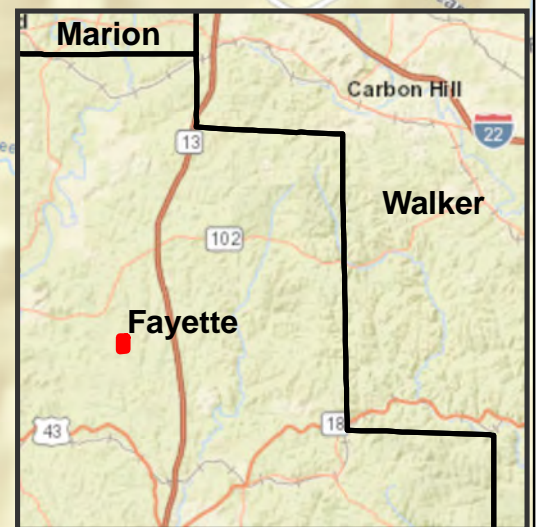


1 inch = 440 yards

0 440 880
Yards

State Lands Division

of the Alabama Department of Conservation
and Natural Resources
64 North Union Street, Suite 464
Montgomery, AL 36130
Phone (334) 242-3484
Fax (334) 242-0999



State Lands Division - 2025-2030 Hunting Lease Bid Map

#14 - Fayette County Approximately 379 ± Acres

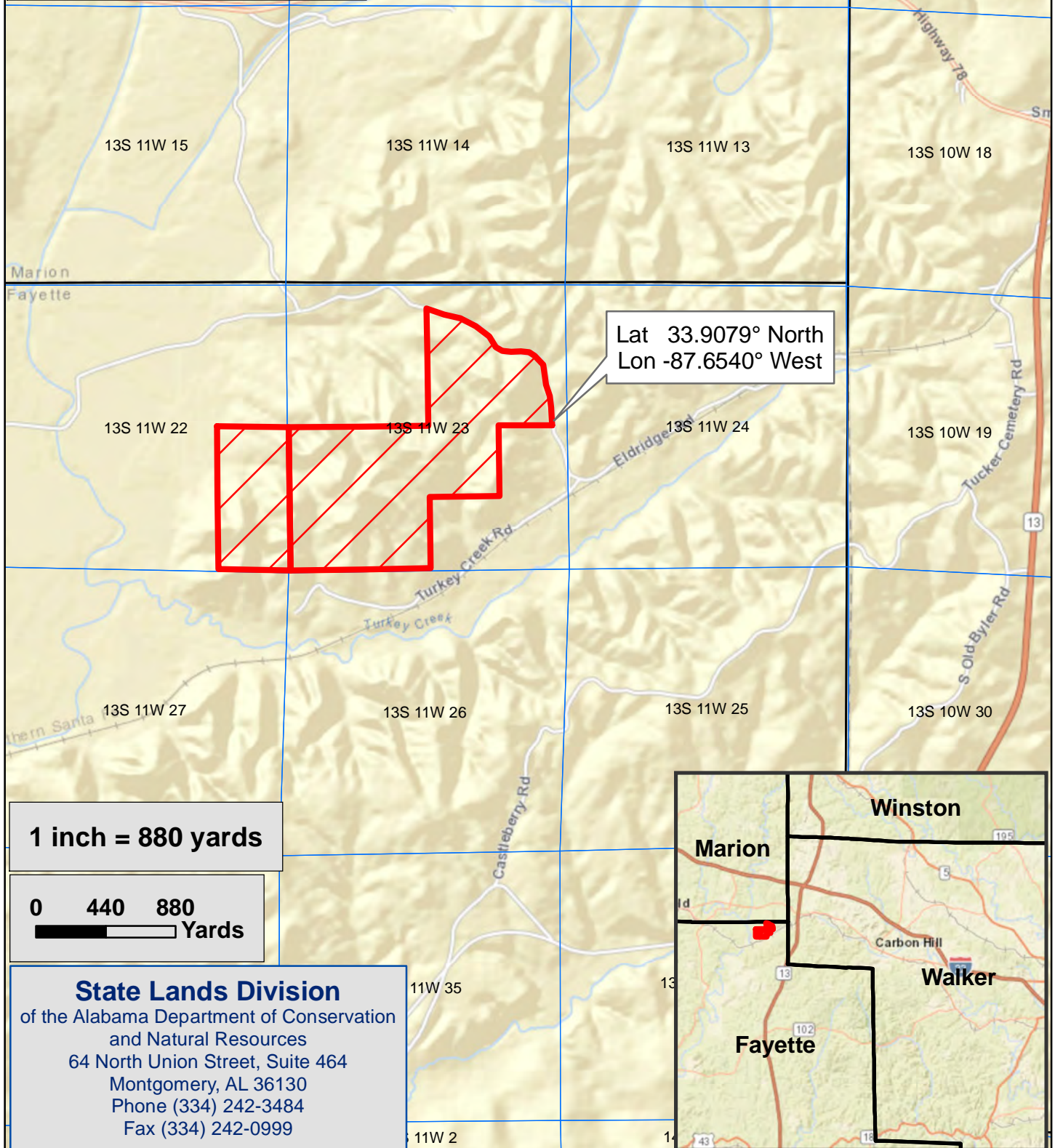


Approximate Boundary



#14

This map is an approximation for general illustration purposes only and, accordingly, should not be utilized or otherwise relied upon for any purpose. DCNR and its affiliates assume no responsibility for any inaccuracies as to boundary lines, parcel ownership, or other information contained within or depicted on the map.



1 inch = 880 yards

0 440 880
Yards

State Lands Division

of the Alabama Department of Conservation
and Natural Resources
64 North Union Street, Suite 464
Montgomery, AL 36130
Phone (334) 242-3484
Fax (334) 242-0999

State Lands Division - 2025-2030 Hunting Lease Bid Map

#15 - Fayette County Approximately 203 ± Acres

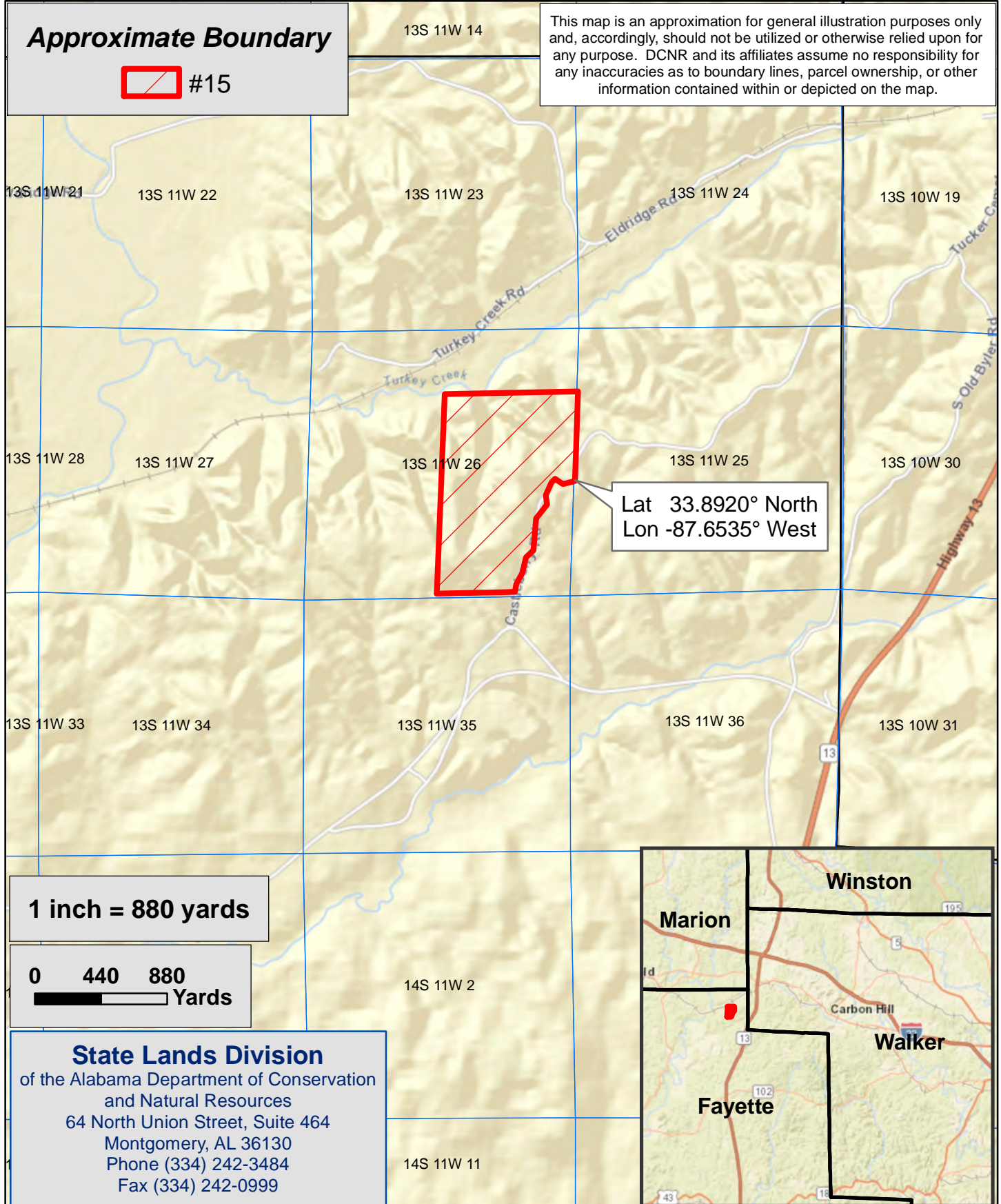


Approximate Boundary



#15

This map is an approximation for general illustration purposes only and, accordingly, should not be utilized or otherwise relied upon for any purpose. DCNR and its affiliates assume no responsibility for any inaccuracies as to boundary lines, parcel ownership, or other information contained within or depicted on the map.



1 inch = 880 yards

0 440 880
Yards

State Lands Division

of the Alabama Department of Conservation
and Natural Resources
64 North Union Street, Suite 464
Montgomery, AL 36130
Phone (334) 242-3484
Fax (334) 242-0999

State Lands Division - 2025-2030 Hunting Lease Bid Map

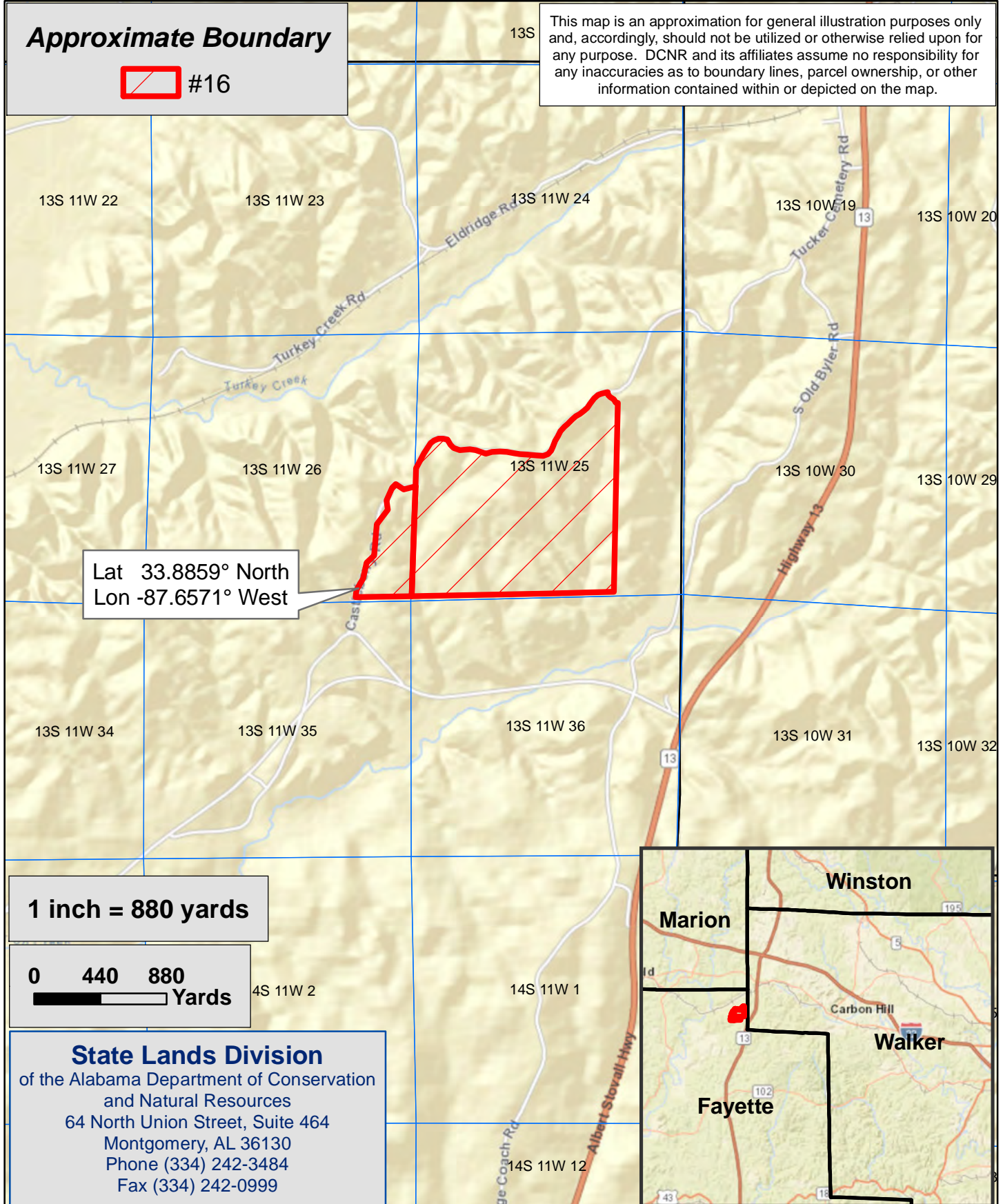
#16 - Fayette County Approximately 321 ± Acres



Approximate Boundary



This map is an approximation for general illustration purposes only and, accordingly, should not be utilized or otherwise relied upon for any purpose. DCNR and its affiliates assume no responsibility for any inaccuracies as to boundary lines, parcel ownership, or other information contained within or depicted on the map.



Lat 33.8859° North
Lon -87.6571° West

1 inch = 880 yards

0 440 880
Yards

State Lands Division

of the Alabama Department of Conservation
and Natural Resources
64 North Union Street, Suite 464
Montgomery, AL 36130
Phone (334) 242-3484
Fax (334) 242-0999

State Lands Division - 2025-2030 Hunting Lease Bid Map

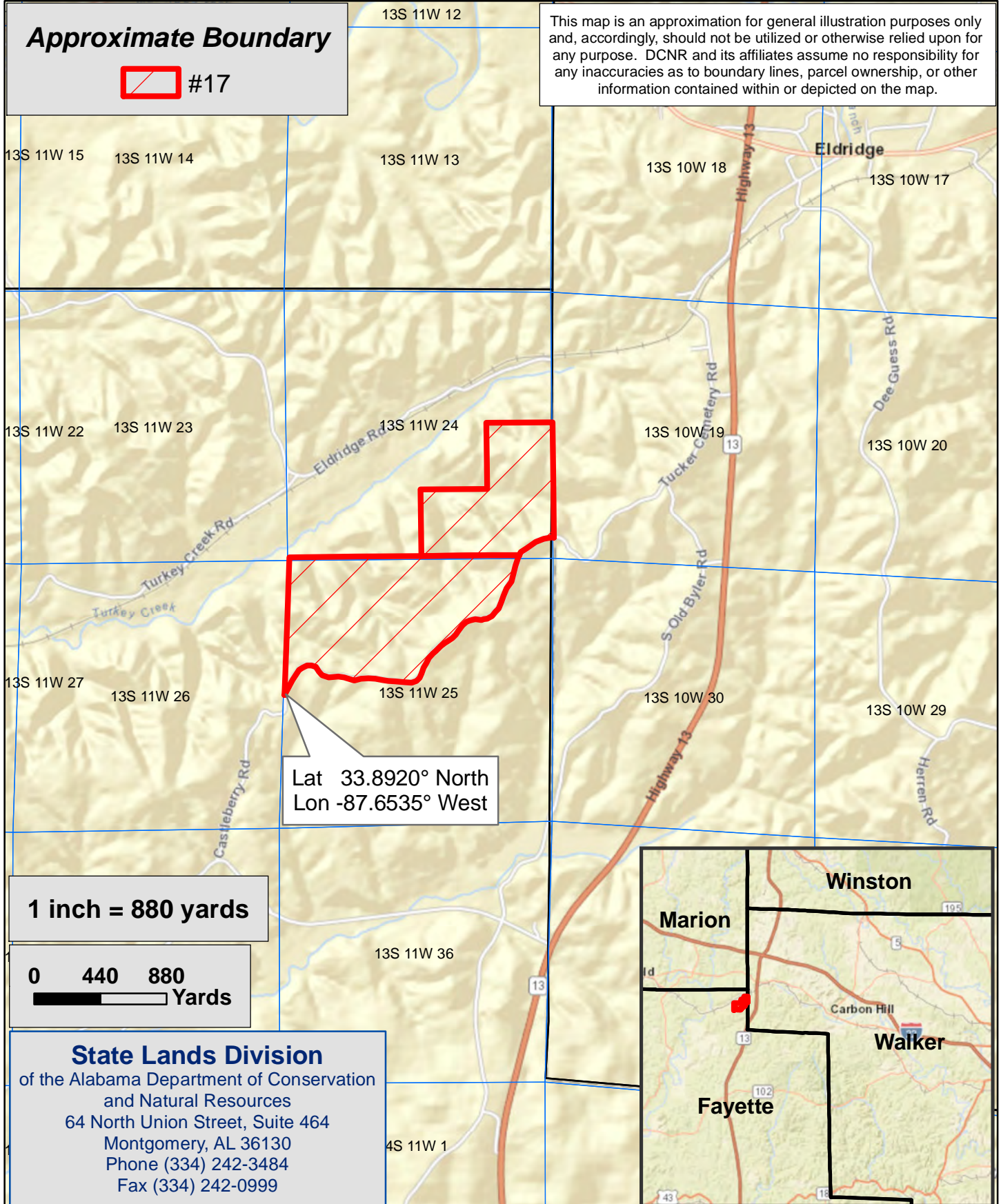
#17 - Fayette County Approximately 326 ± Acres



Approximate Boundary



This map is an approximation for general illustration purposes only and, accordingly, should not be utilized or otherwise relied upon for any purpose. DCNR and its affiliates assume no responsibility for any inaccuracies as to boundary lines, parcel ownership, or other information contained within or depicted on the map.



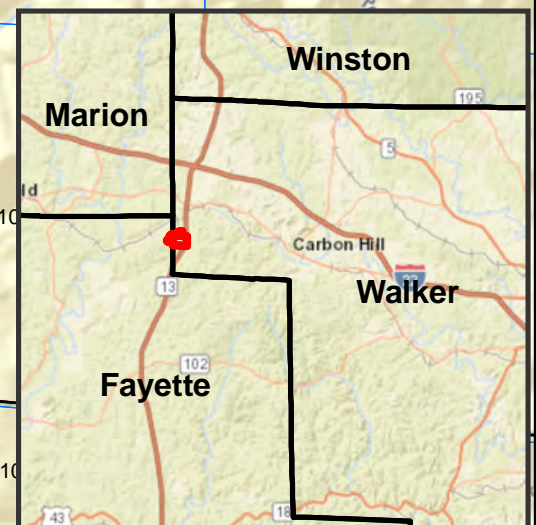
#18

This map is an approximation for general illustration purposes only and, accordingly, should not be utilized or otherwise relied upon for any purpose. DCNR and its affiliates assume no responsibility for any inaccuracies as to boundary lines, parcel ownership, or other information contained within or depicted on the map.

Lat 33.8935° North
Lon -87.6312° West

0 440 880 Yards

State Lands Division
of the Alabama Department of Conservation
and Natural Resources
64 North Union Street, Suite 464
Montgomery, AL 36130
Phone (334) 242-3484
Fax (334) 242-0999



State Lands Division - 2025-2030 Hunting Lease Bid Map

#19 - Fayette and Marion Counties

Approximately 514 ± Acres



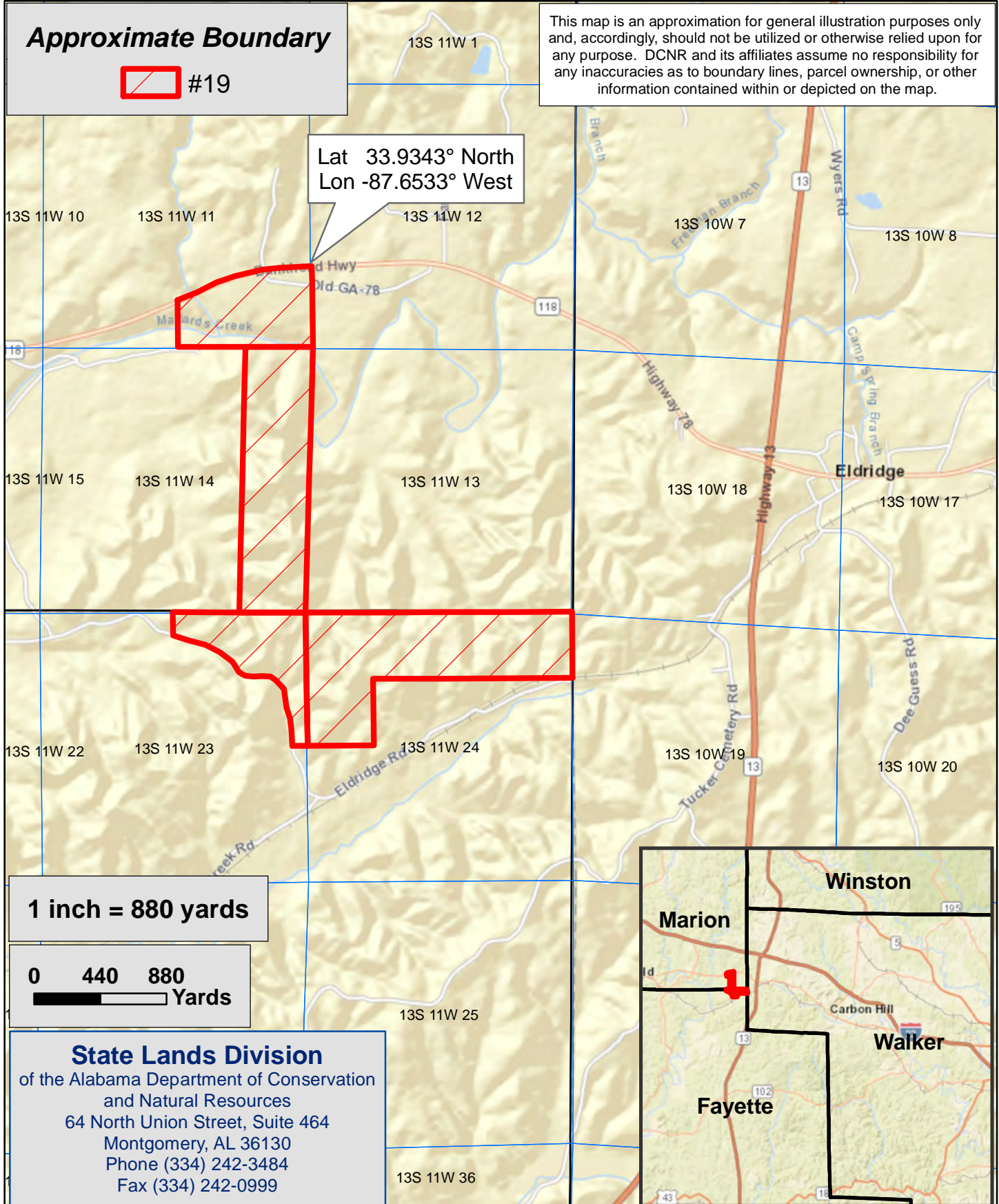
Approximate Boundary



#19

This map is an approximation for general illustration purposes only and, accordingly, should not be utilized or otherwise relied upon for any purpose. DCNR and its affiliates assume no responsibility for any inaccuracies as to boundary lines, parcel ownership, or other information contained within or depicted on the map.

Lat 33.9343° North
Lon -87.6533° West



1 inch = 880 yards

0 440 880
Yards

State Lands Division

of the Alabama Department of Conservation
and Natural Resources
64 North Union Street, Suite 464
Montgomery, AL 36130
Phone (334) 242-3484
Fax (334) 242-0999

State Lands Division - 2025-2030 Hunting Lease Bid Map

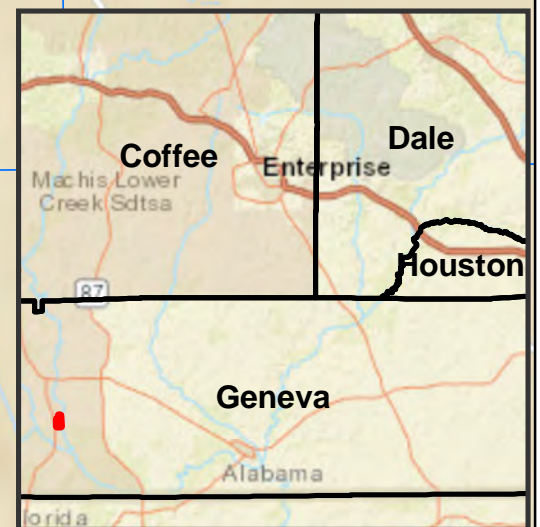
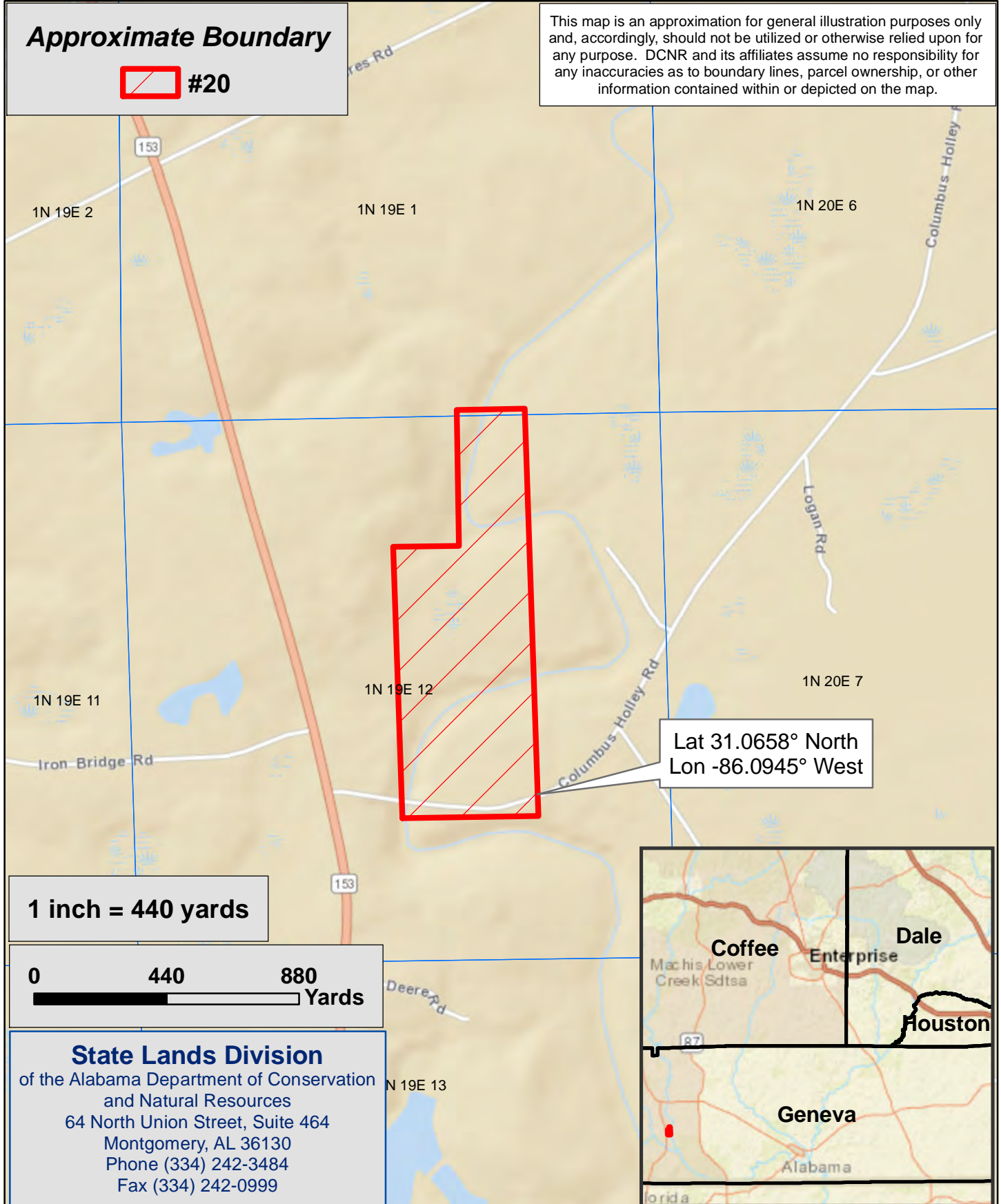
#20 - Geneva County Approximately 100 ± Acres



Approximate Boundary



This map is an approximation for general illustration purposes only and, accordingly, should not be utilized or otherwise relied upon for any purpose. DCNR and its affiliates assume no responsibility for any inaccuracies as to boundary lines, parcel ownership, or other information contained within or depicted on the map.



State Lands Division - 2025-2030 Hunting Lease Bid Map

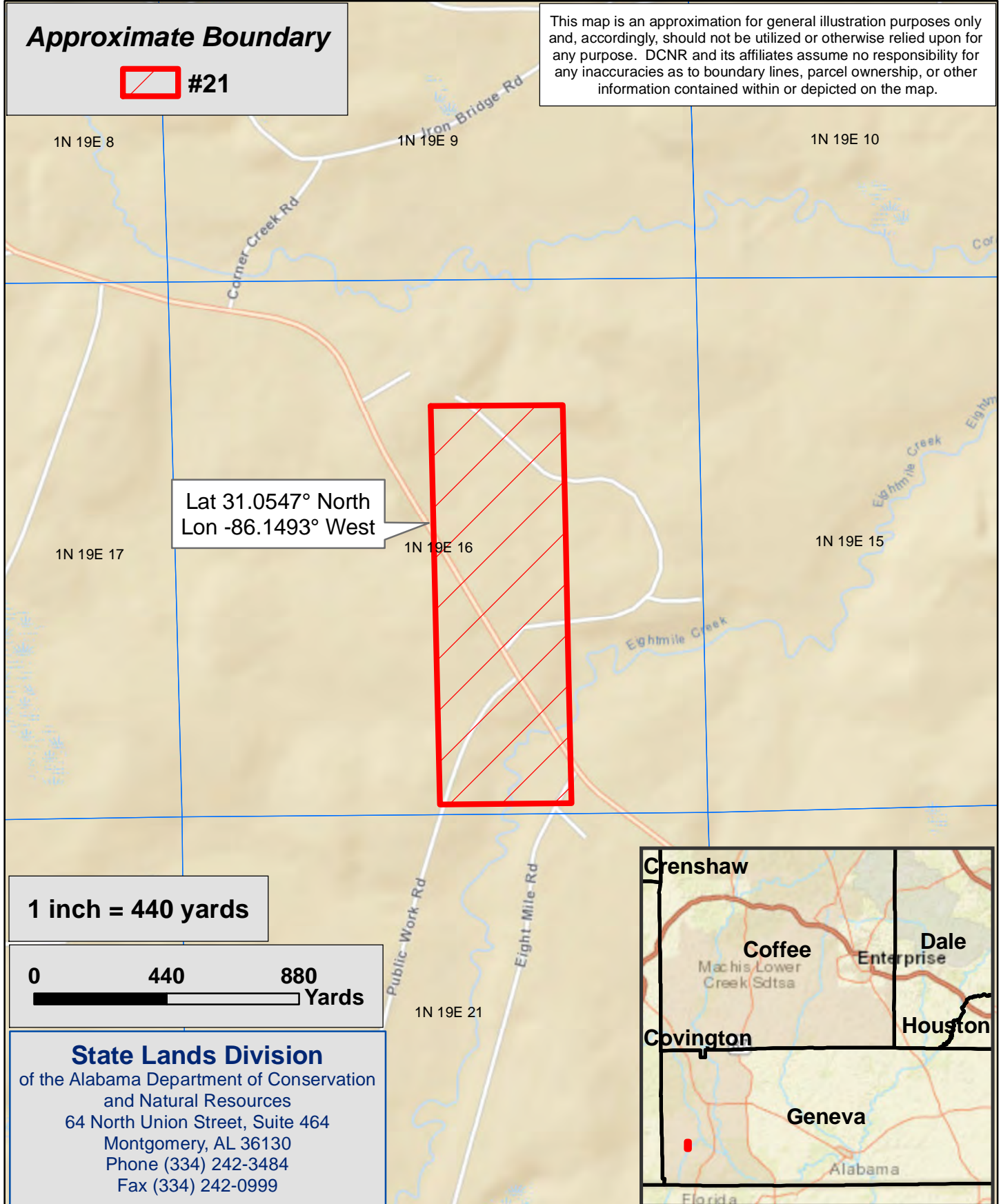
#21 - Geneva County Approximately 120 ± Acres



Approximate Boundary



This map is an approximation for general illustration purposes only and, accordingly, should not be utilized or otherwise relied upon for any purpose. DCNR and its affiliates assume no responsibility for any inaccuracies as to boundary lines, parcel ownership, or other information contained within or depicted on the map.

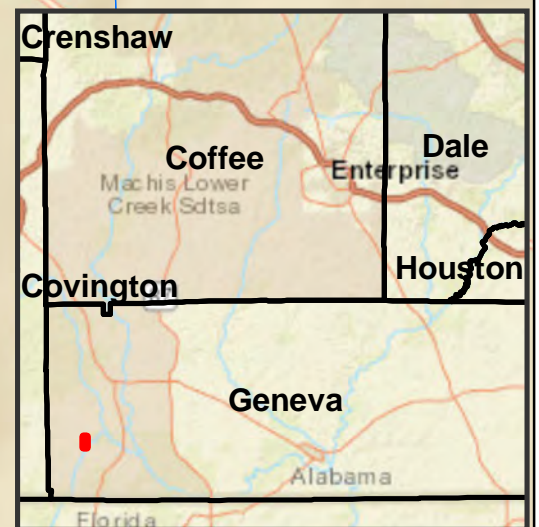


1 inch = 440 yards

0 440 880
Yards

State Lands Division

of the Alabama Department of Conservation
and Natural Resources
64 North Union Street, Suite 464
Montgomery, AL 36130
Phone (334) 242-3484
Fax (334) 242-0999



State Lands Division - 2025-2030 Hunting Lease Bid Map

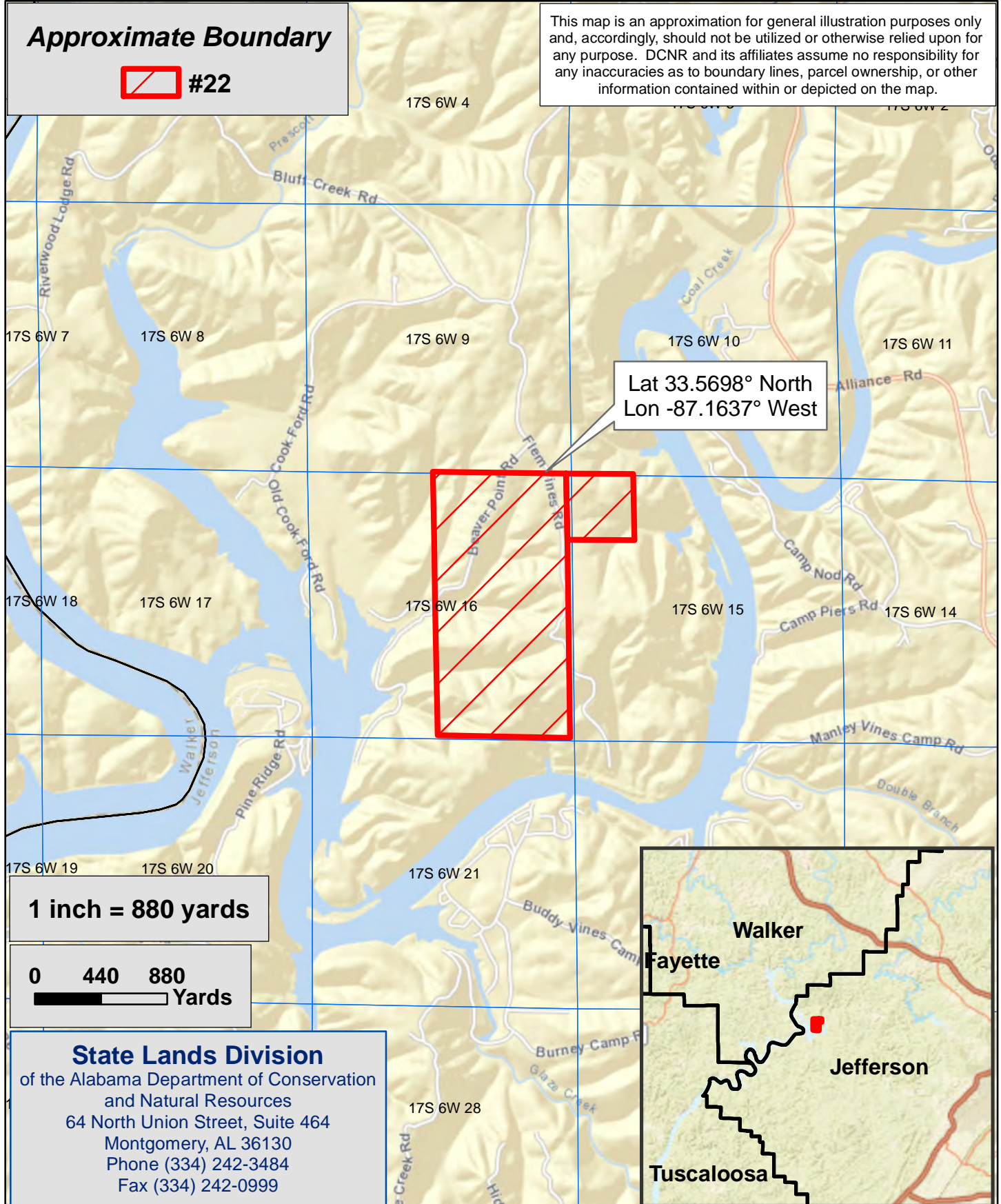
#22 - Jefferson County Approximately 360 ± Acres BOW HUNTING ONLY!



Approximate Boundary



This map is an approximation for general illustration purposes only and, accordingly, should not be utilized or otherwise relied upon for any purpose. DCNR and its affiliates assume no responsibility for any inaccuracies as to boundary lines, parcel ownership, or other information contained within or depicted on the map.



Lat 33.5698° North
Lon -87.1637° West

1 inch = 880 yards

0 440 880
Yards

State Lands Division

of the Alabama Department of Conservation
and Natural Resources
64 North Union Street, Suite 464
Montgomery, AL 36130
Phone (334) 242-3484
Fax (334) 242-0999

State Lands Division - 2025-2030 Hunting Lease Bid Map

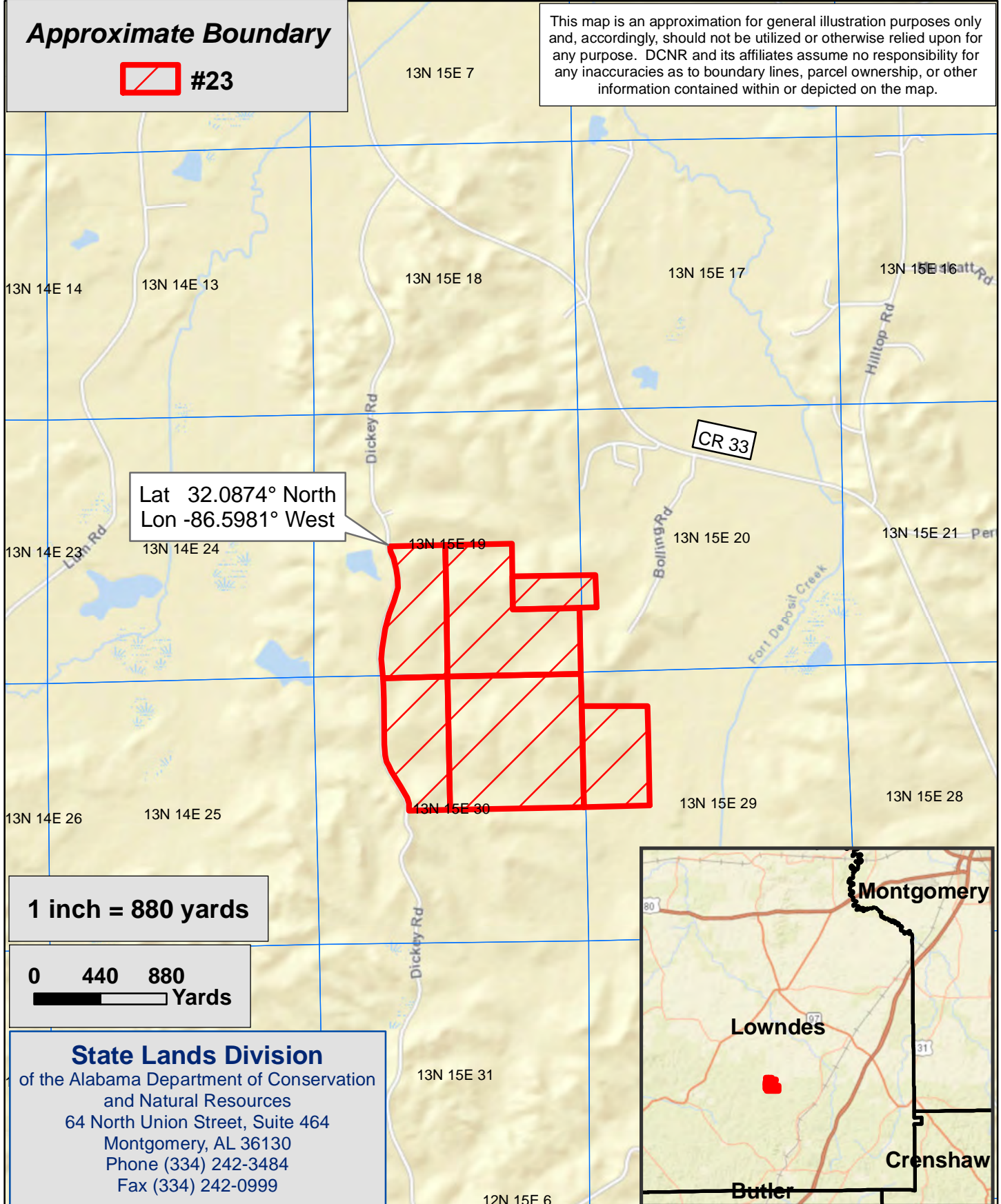
#23 - Lowndes County Approximately 514 ± Acres



Approximate Boundary



This map is an approximation for general illustration purposes only and, accordingly, should not be utilized or otherwise relied upon for any purpose. DCNR and its affiliates assume no responsibility for any inaccuracies as to boundary lines, parcel ownership, or other information contained within or depicted on the map.



Lat 32.0874° North
Lon -86.5981° West

1 inch = 880 yards

0 440 880
Yards

State Lands Division

of the Alabama Department of Conservation
and Natural Resources
64 North Union Street, Suite 464
Montgomery, AL 36130
Phone (334) 242-3484
Fax (334) 242-0999

State Lands Division - 2025-2030 Hunting Lease Bid Map

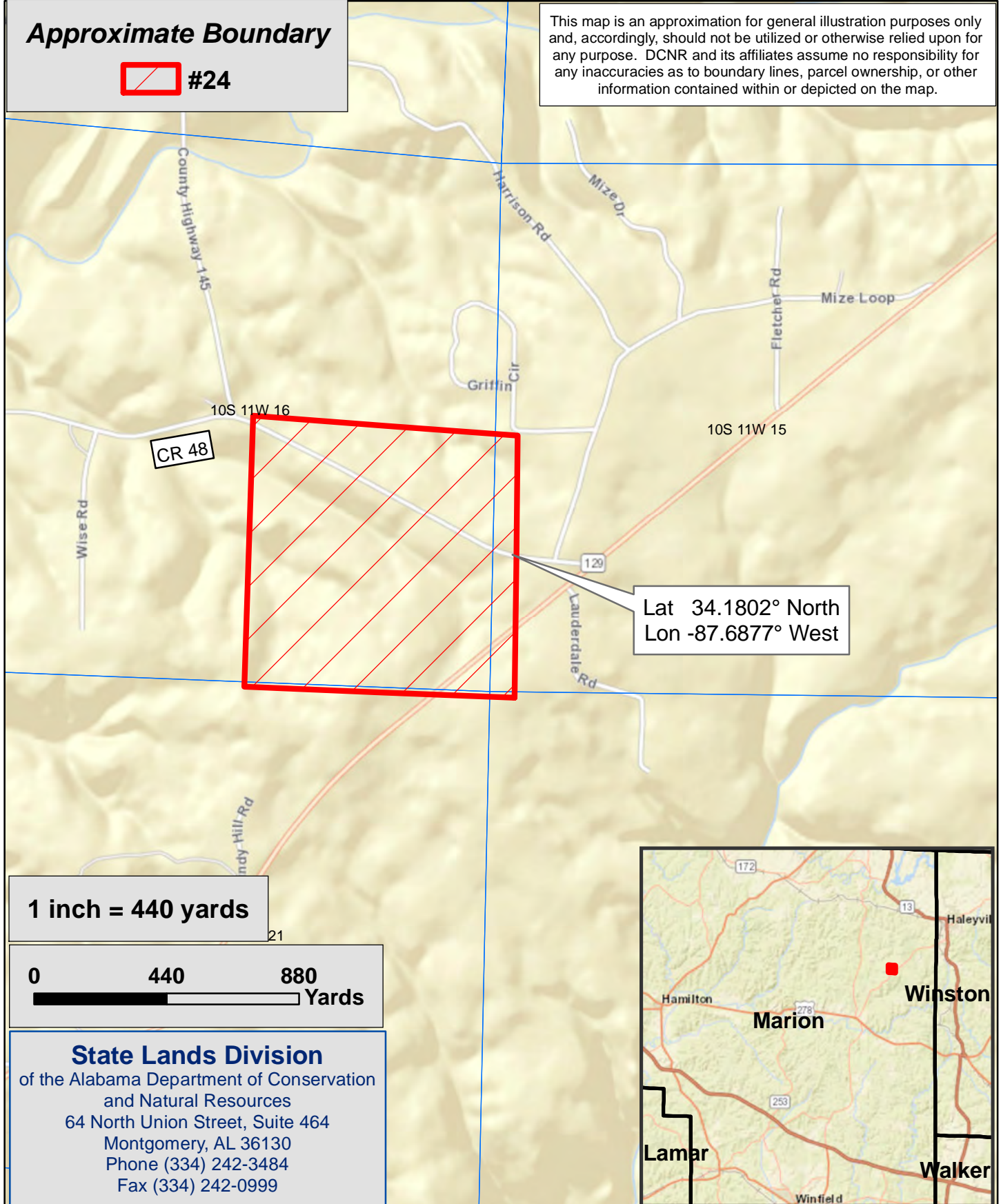
#24 - Marion County Approximately 160 ± Acres



Approximate Boundary



This map is an approximation for general illustration purposes only and, accordingly, should not be utilized or otherwise relied upon for any purpose. DCNR and its affiliates assume no responsibility for any inaccuracies as to boundary lines, parcel ownership, or other information contained within or depicted on the map.



1 inch = 440 yards

0 440 880
Yards

State Lands Division

of the Alabama Department of Conservation
and Natural Resources
64 North Union Street, Suite 464
Montgomery, AL 36130
Phone (334) 242-3484
Fax (334) 242-0999

State Lands Division - 2025-2030 Hunting Lease Bid Map

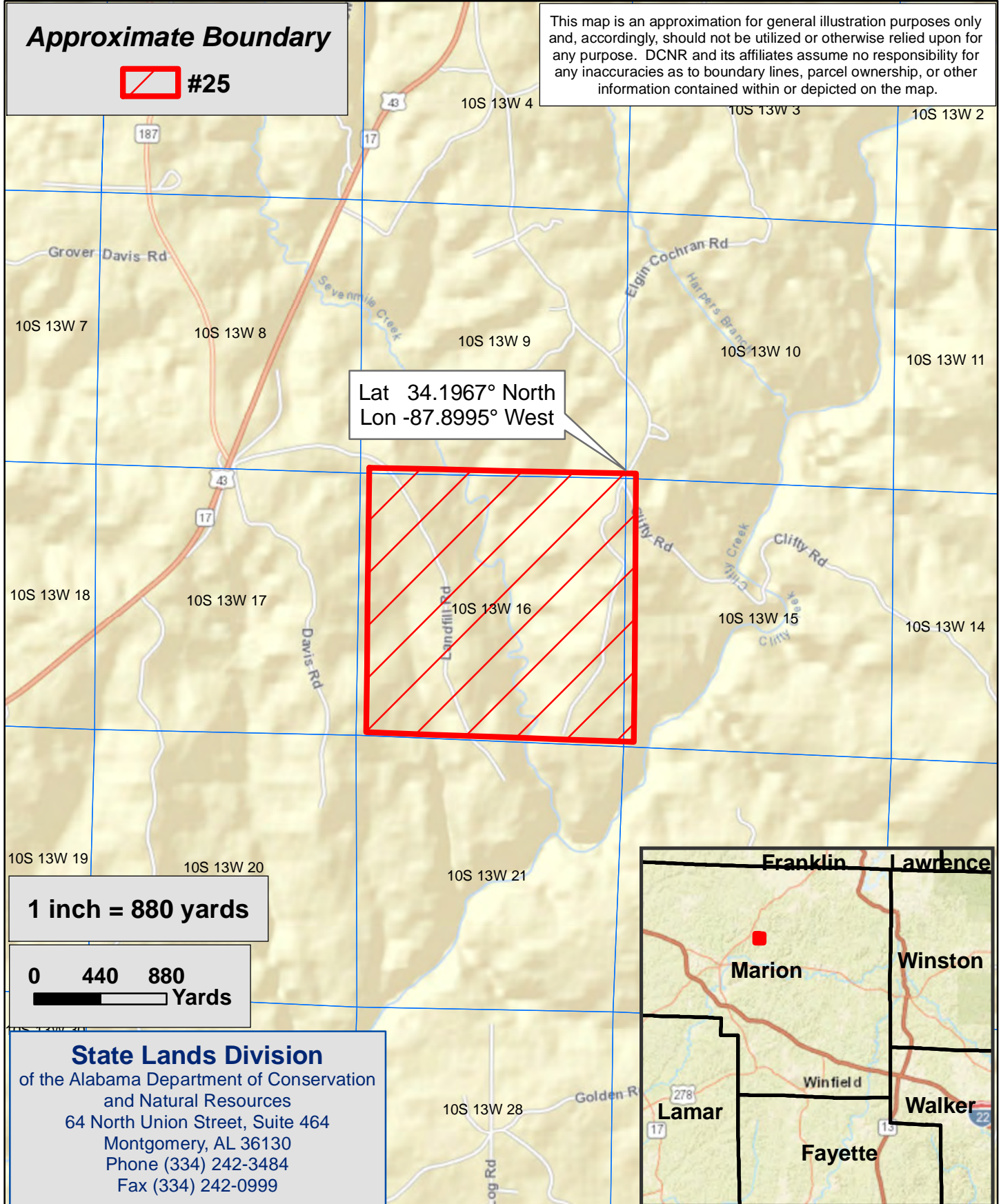
#25 - Marion County Approximately 640 ± Acres



Approximate Boundary



This map is an approximation for general illustration purposes only and, accordingly, should not be utilized or otherwise relied upon for any purpose. DCNR and its affiliates assume no responsibility for any inaccuracies as to boundary lines, parcel ownership, or other information contained within or depicted on the map.



Lat 34.1967° North
Lon -87.8995° West

1 inch = 880 yards

0 440 880
Yards

State Lands Division

of the Alabama Department of Conservation
and Natural Resources
64 North Union Street, Suite 464
Montgomery, AL 36130
Phone (334) 242-3484
Fax (334) 242-0999

State Lands Division - 2025-2030 Hunting Lease Bid Map

#26 - Marion County Approximately 640 ± Acres

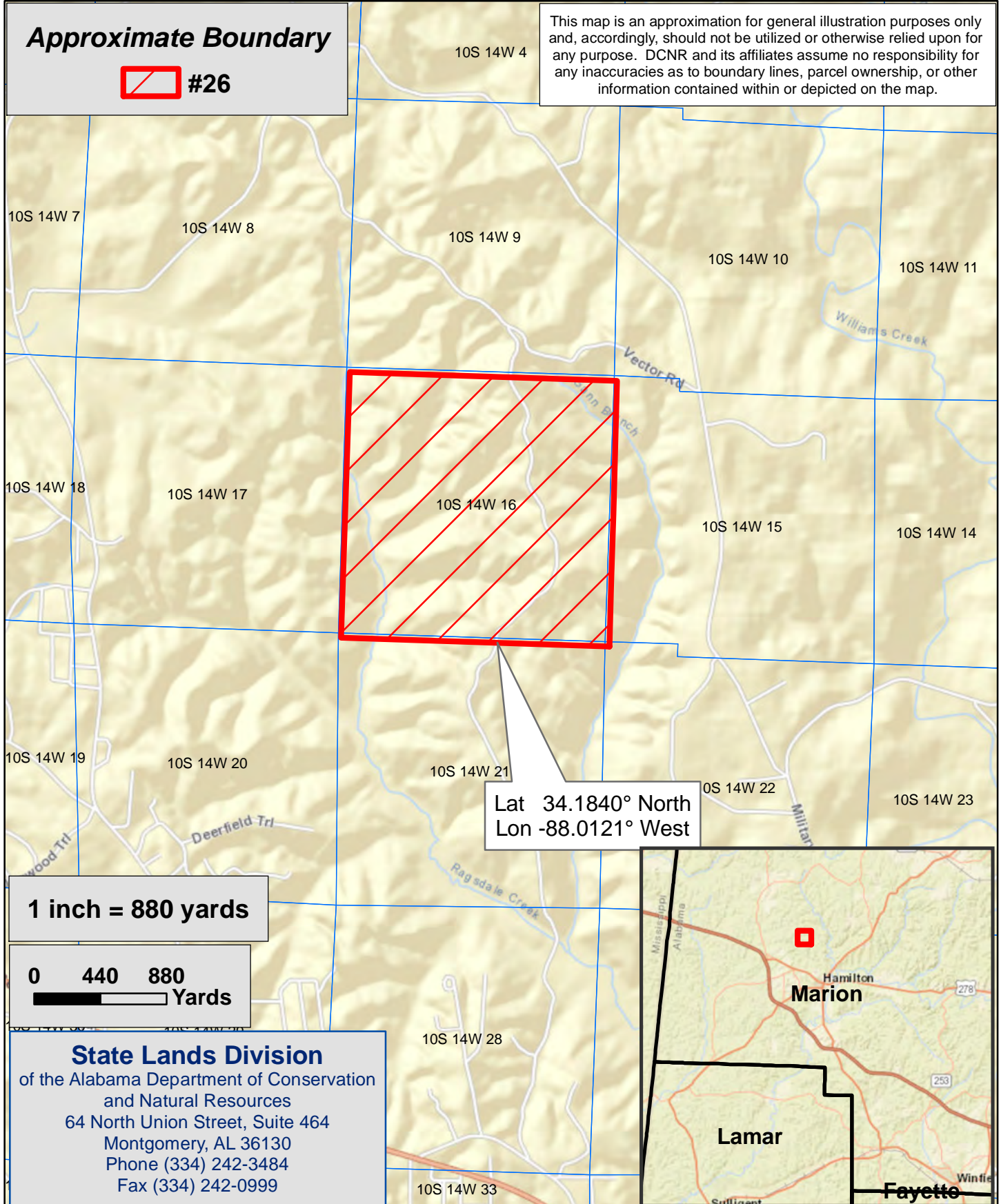


Approximate Boundary



#26

This map is an approximation for general illustration purposes only and, accordingly, should not be utilized or otherwise relied upon for any purpose. DCNR and its affiliates assume no responsibility for any inaccuracies as to boundary lines, parcel ownership, or other information contained within or depicted on the map.

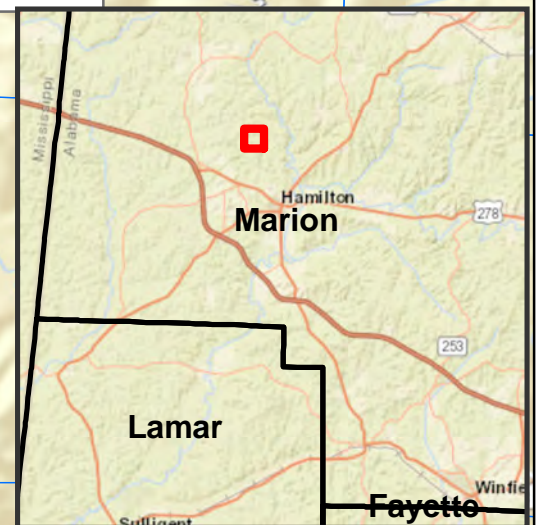


1 inch = 880 yards

0 440 880
Yards

State Lands Division

of the Alabama Department of Conservation
and Natural Resources
64 North Union Street, Suite 464
Montgomery, AL 36130
Phone (334) 242-3484
Fax (334) 242-0999



State Lands Division - 2025-2030 Hunting Lease Bid Map

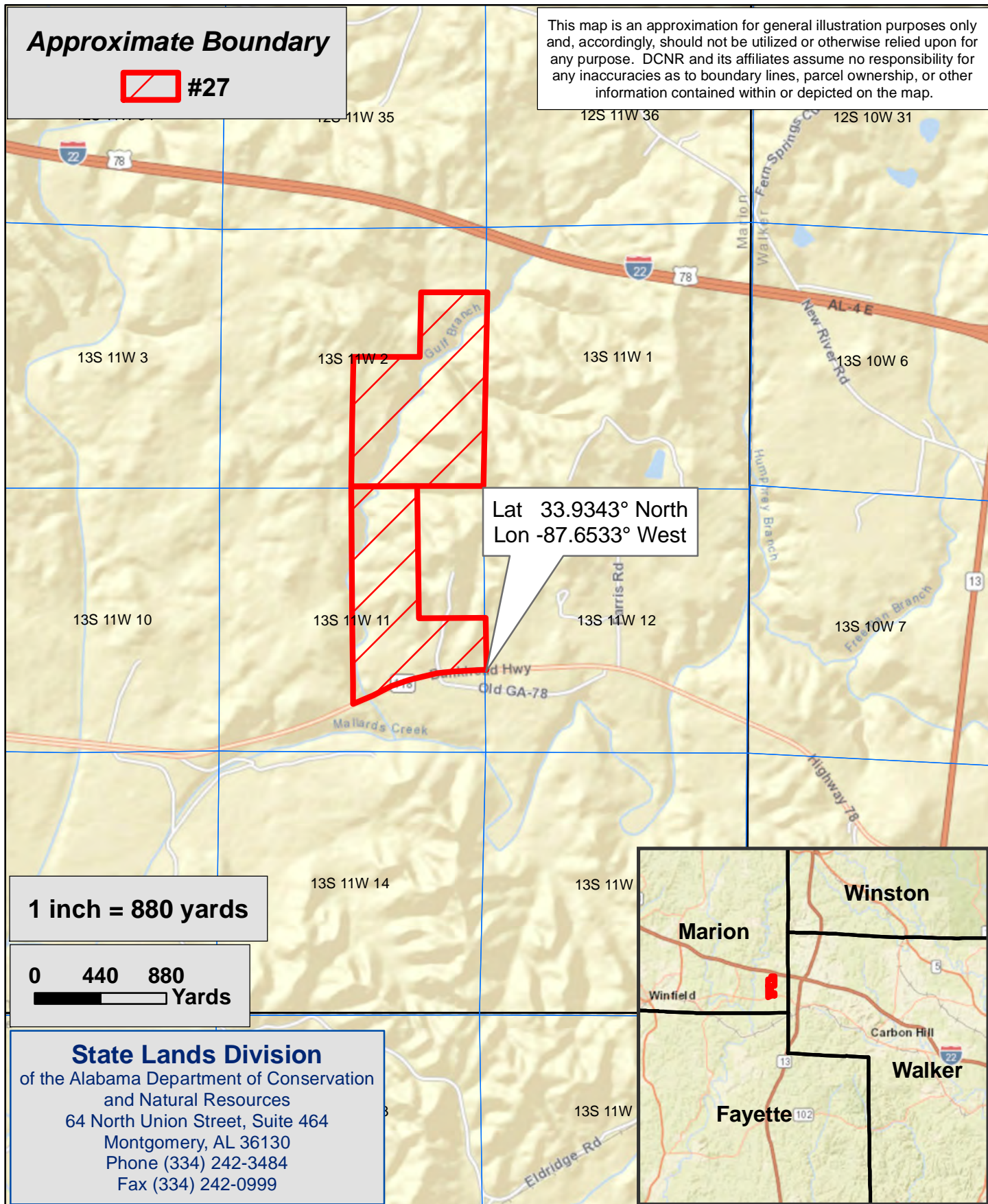
#27 - Marion County Approximately 355 ± Acres



Approximate Boundary



This map is an approximation for general illustration purposes only and, accordingly, should not be utilized or otherwise relied upon for any purpose. DCNR and its affiliates assume no responsibility for any inaccuracies as to boundary lines, parcel ownership, or other information contained within or depicted on the map.



1 inch = 880 yards

0 440 880
Yards

State Lands Division

of the Alabama Department of Conservation
and Natural Resources
64 North Union Street, Suite 464
Montgomery, AL 36130
Phone (334) 242-3484
Fax (334) 242-0999

State Lands Division - 2025-2030 Hunting Lease Bid Map

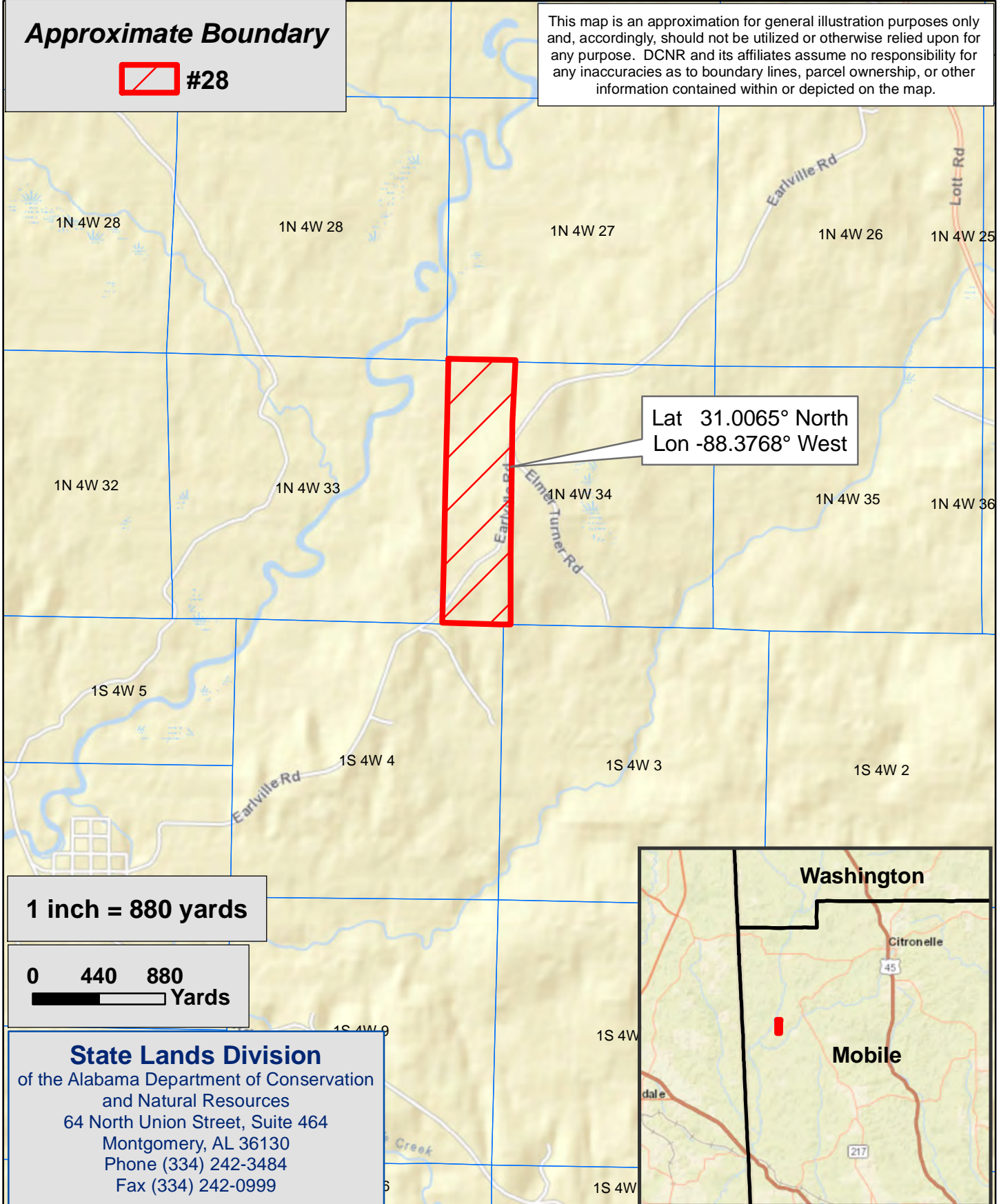
#28 - Mobile County Approximately 160 ± Acres



Approximate Boundary



This map is an approximation for general illustration purposes only and, accordingly, should not be utilized or otherwise relied upon for any purpose. DCNR and its affiliates assume no responsibility for any inaccuracies as to boundary lines, parcel ownership, or other information contained within or depicted on the map.



1 inch = 880 yards

0 440 880
Yards

State Lands Division

of the Alabama Department of Conservation
and Natural Resources
64 North Union Street, Suite 464
Montgomery, AL 36130
Phone (334) 242-3484
Fax (334) 242-0999

State Lands Division - 2025-2030 Hunting Lease Bid Map

#29 - Mobile County Approximately 1,308 ± Acres



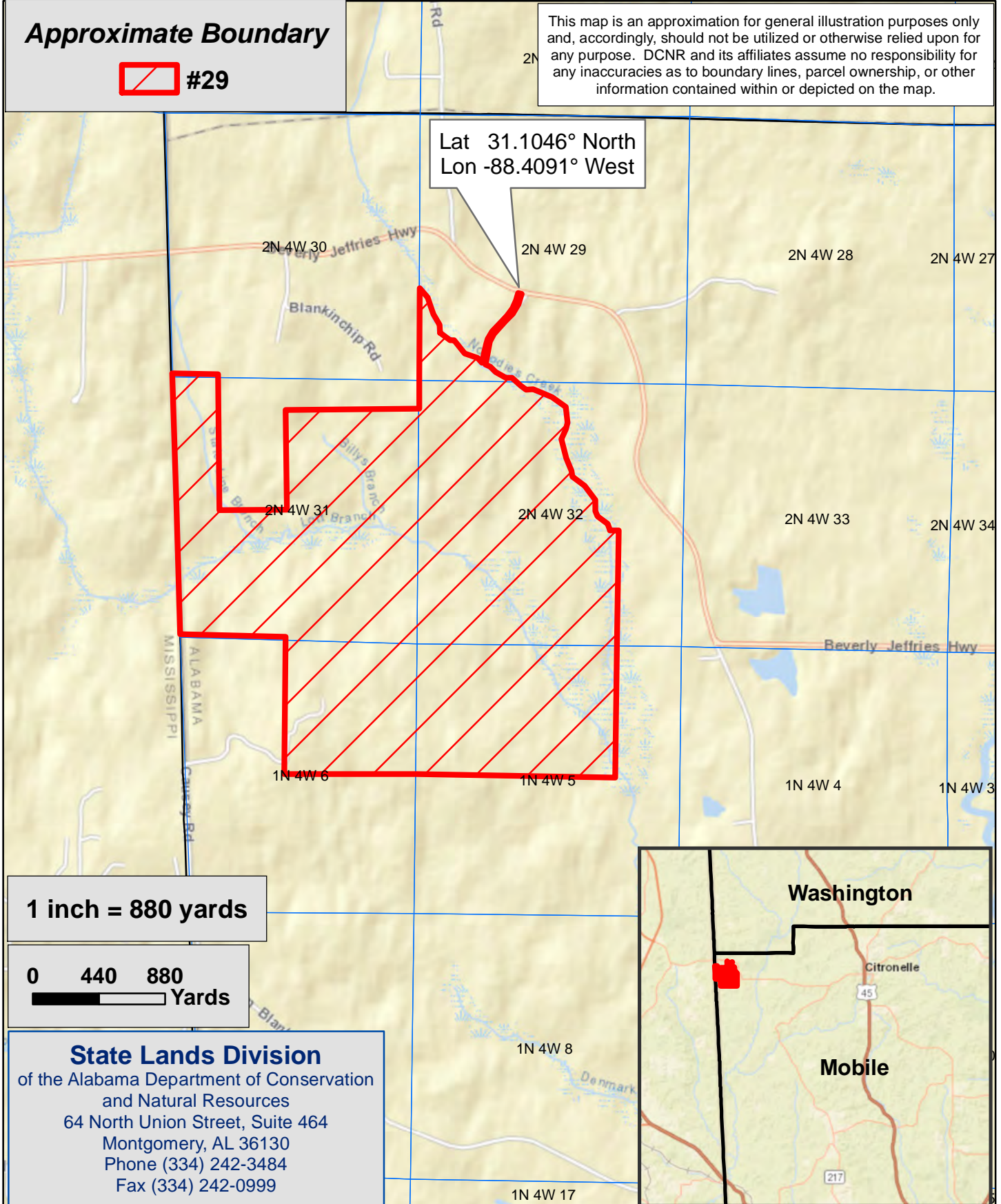
Approximate Boundary



#29

This map is an approximation for general illustration purposes only and, accordingly, should not be utilized or otherwise relied upon for any purpose. DCNR and its affiliates assume no responsibility for any inaccuracies as to boundary lines, parcel ownership, or other information contained within or depicted on the map.

Lat 31.1046° North
Lon -88.4091° West

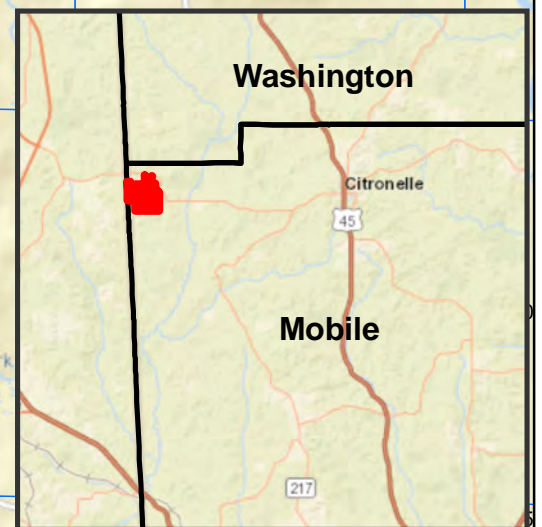


1 inch = 880 yards

0 440 880
Yards

State Lands Division

of the Alabama Department of Conservation
and Natural Resources
64 North Union Street, Suite 464
Montgomery, AL 36130
Phone (334) 242-3484
Fax (334) 242-0999



State Lands Division - 2025-2030 Hunting Lease Bid Map

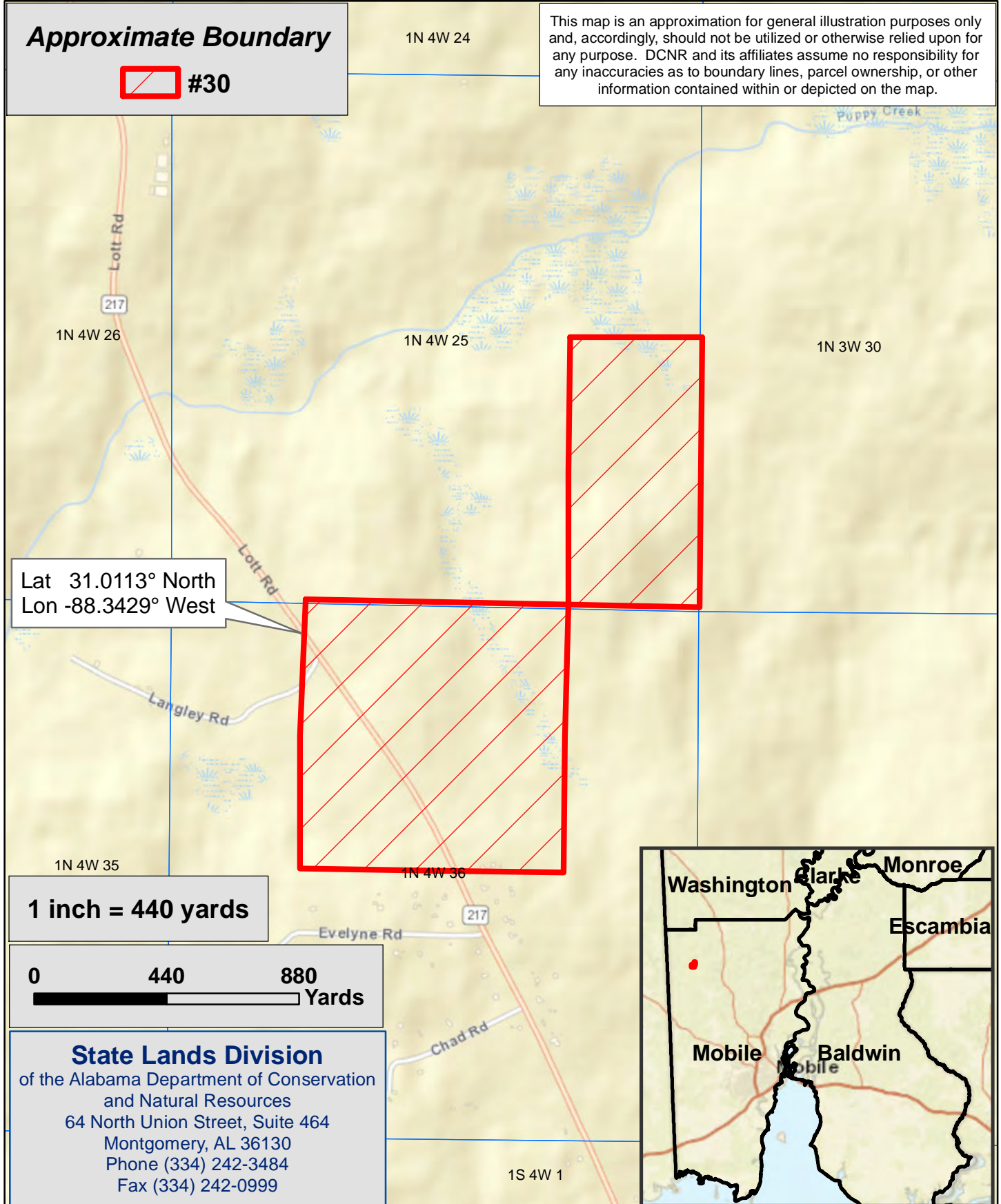
#30 - Mobile County Approximately 240 ± Acres



Approximate Boundary



This map is an approximation for general illustration purposes only and, accordingly, should not be utilized or otherwise relied upon for any purpose. DCNR and its affiliates assume no responsibility for any inaccuracies as to boundary lines, parcel ownership, or other information contained within or depicted on the map.



1 inch = 440 yards

0 440 880
Yards

State Lands Division

of the Alabama Department of Conservation
and Natural Resources
64 North Union Street, Suite 464
Montgomery, AL 36130
Phone (334) 242-3484
Fax (334) 242-0999



State Lands Division - 2025-2030 Hunting Lease Bid Map

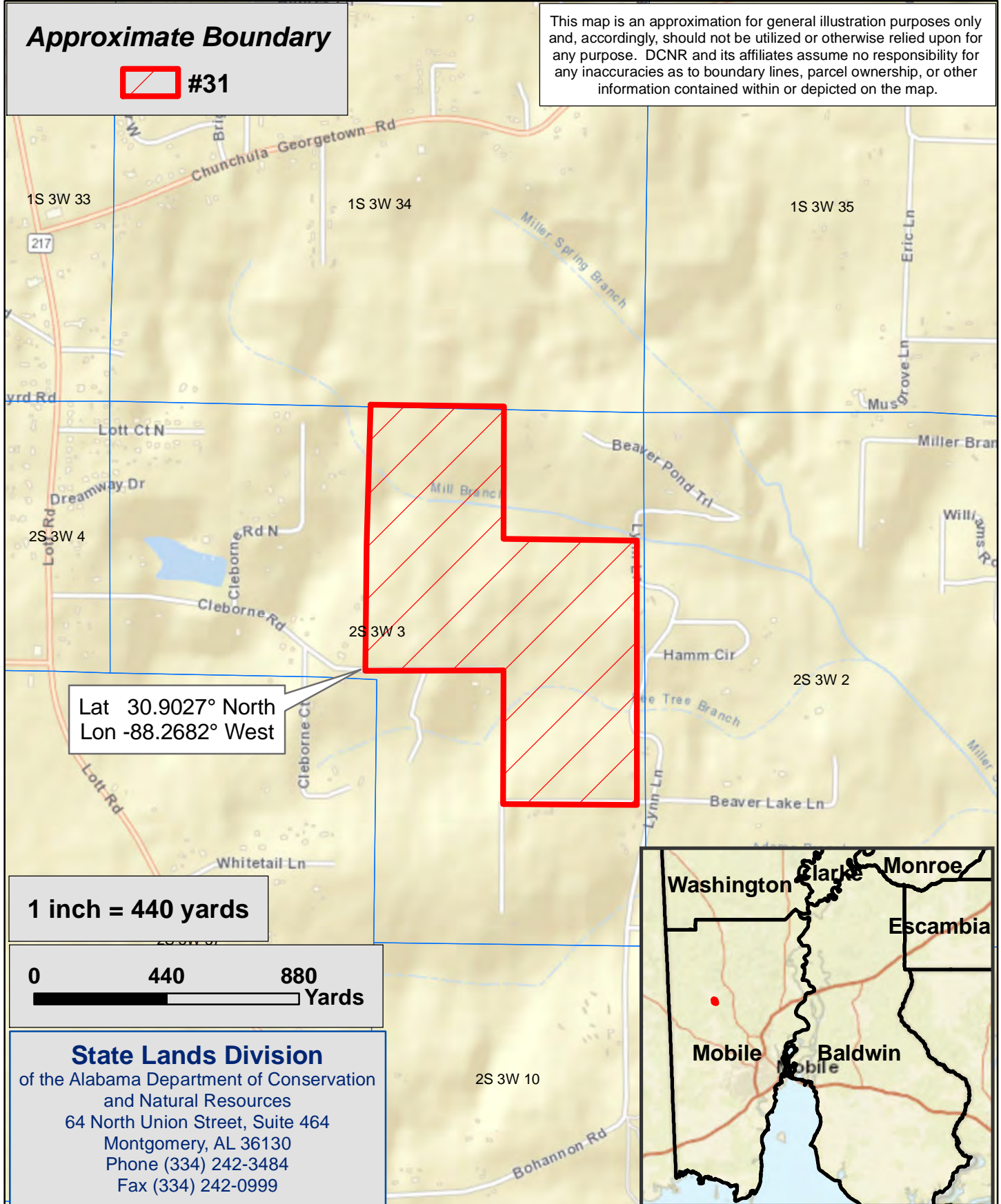
#31 - Mobile County Approximately 160 ± Acres BOW HUNTING ONLY!



Approximate Boundary



This map is an approximation for general illustration purposes only and, accordingly, should not be utilized or otherwise relied upon for any purpose. DCNR and its affiliates assume no responsibility for any inaccuracies as to boundary lines, parcel ownership, or other information contained within or depicted on the map.



State Lands Division

of the Alabama Department of Conservation
and Natural Resources
64 North Union Street, Suite 464
Montgomery, AL 36130
Phone (334) 242-3484
Fax (334) 242-0999

State Lands Division - 2025-2030 Hunting Lease Bid Map

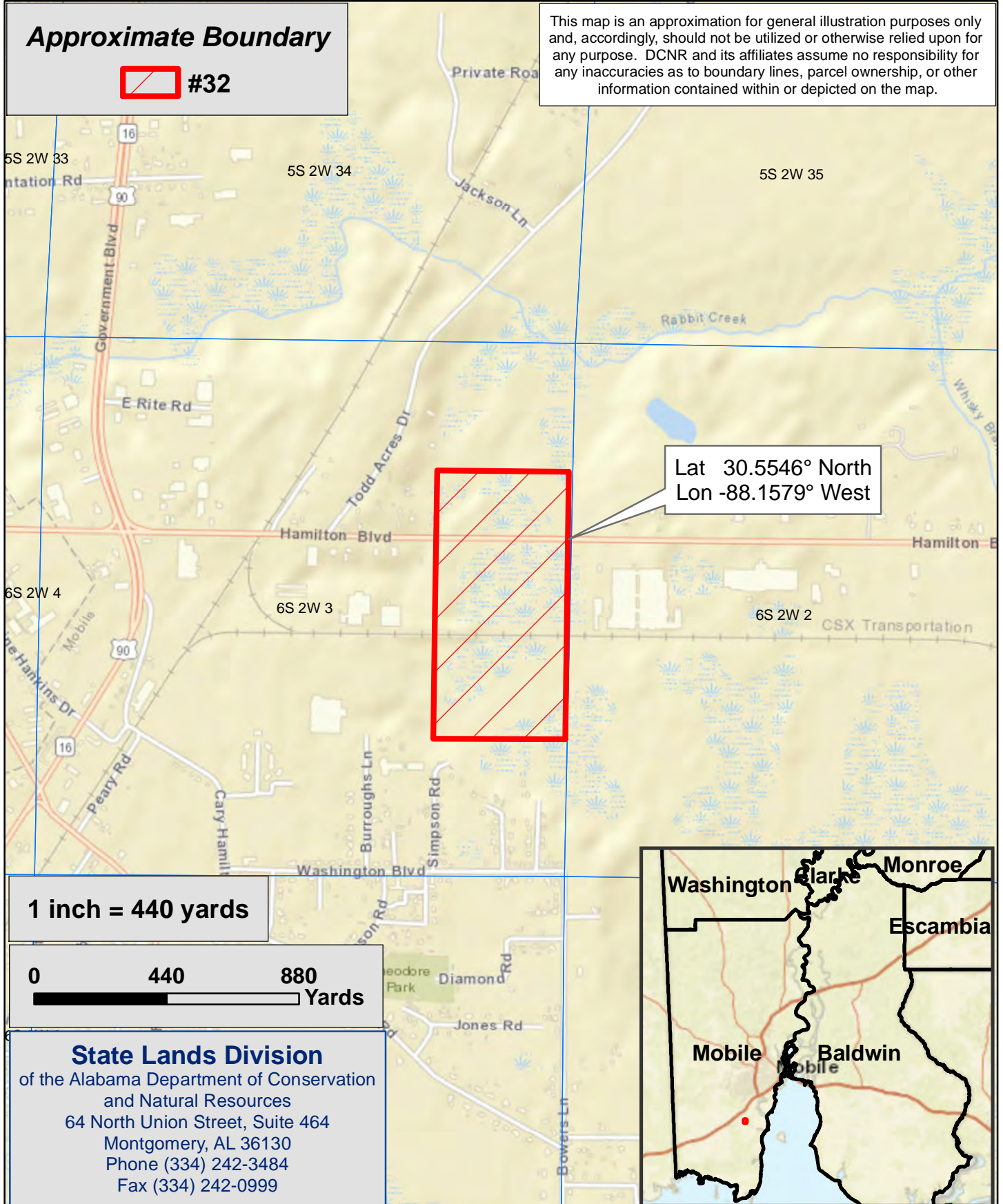
#32 - Mobile County Approximately 76 ± Acres BOW HUNTING ONLY!



Approximate Boundary



This map is an approximation for general illustration purposes only and, accordingly, should not be utilized or otherwise relied upon for any purpose. DCNR and its affiliates assume no responsibility for any inaccuracies as to boundary lines, parcel ownership, or other information contained within or depicted on the map.



1 inch = 440 yards

0 440 880
Yards

State Lands Division

of the Alabama Department of Conservation
and Natural Resources
64 North Union Street, Suite 464
Montgomery, AL 36130
Phone (334) 242-3484
Fax (334) 242-0999



State Lands Division - 2025-2030 Hunting Lease Bid Map

#33 - Mobile County Approximately 160 ± Acres

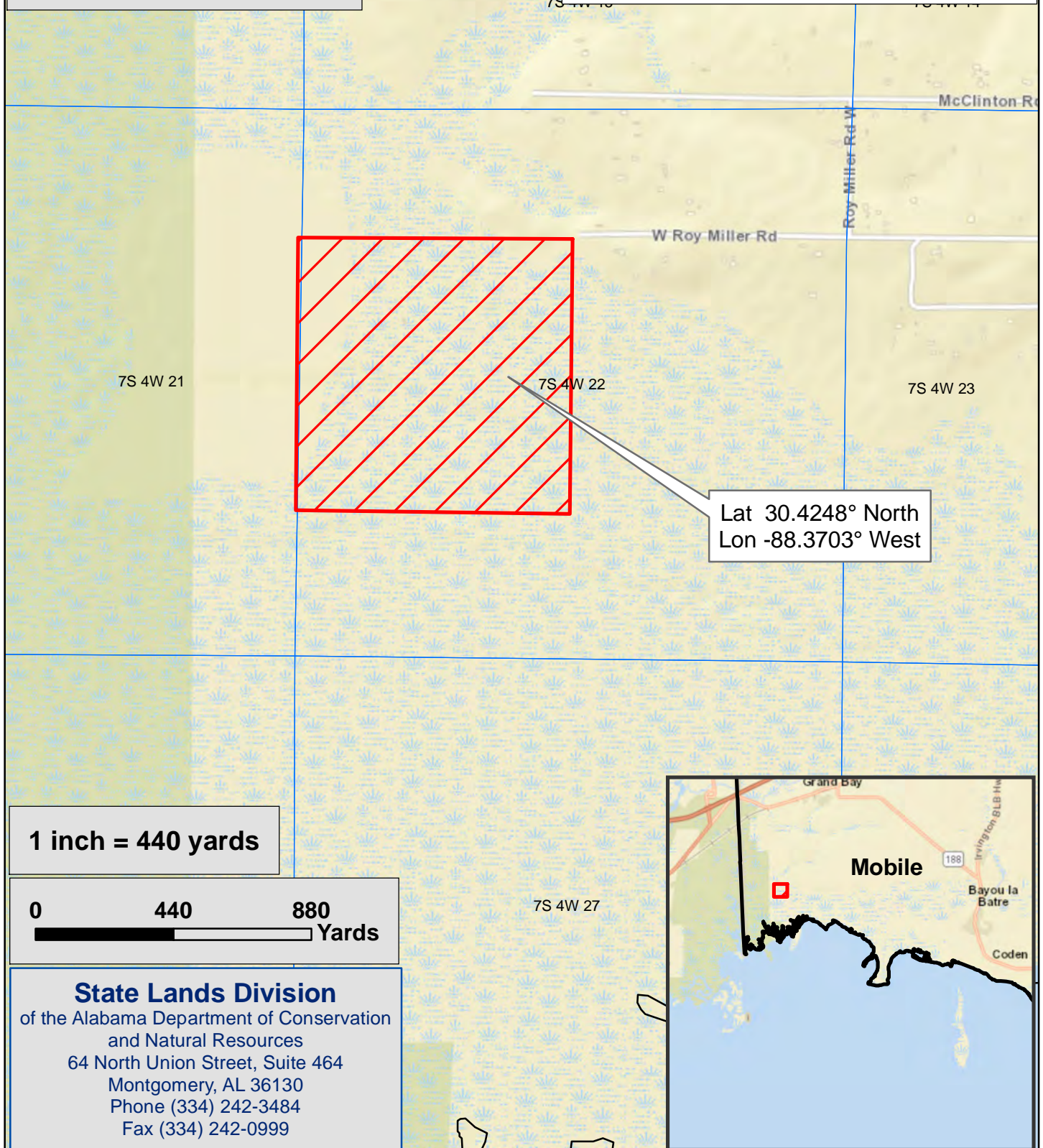


Approximate Boundary



#33

This map is an approximation for general illustration purposes only and, accordingly, should not be utilized or otherwise relied upon for any purpose. DCNR and its affiliates assume no responsibility for any inaccuracies as to boundary lines, parcel ownership, or other information contained within or depicted on the map.



1 inch = 440 yards

0 440 880
Yards

State Lands Division

of the Alabama Department of Conservation
and Natural Resources
64 North Union Street, Suite 464
Montgomery, AL 36130
Phone (334) 242-3484
Fax (334) 242-0999



State Lands Division - 2025-2030 Hunting Lease Bid Map

#34 - Morgan County

Approximately 160 ± Acres

Alabama Department of Mental Health Institutional Land



Approximate Boundary



This map is an approximation for general illustration purposes only and, accordingly, should not be utilized or otherwise relied upon for any purpose. DCNR and its affiliates assume no responsibility for any inaccuracies as to boundary lines, parcel ownership, or other information contained within or depicted on the map.

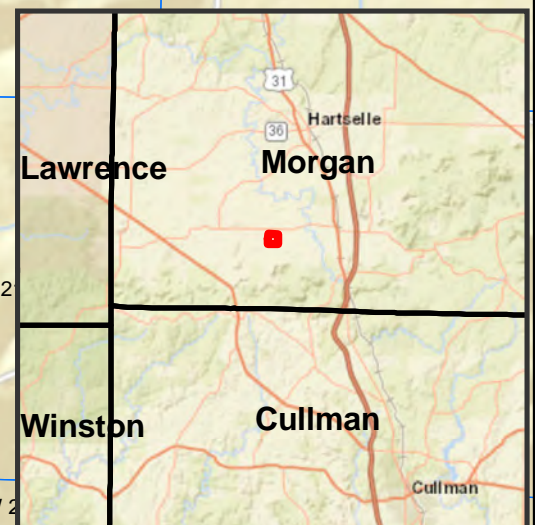
Lat 34.3665° North
Lon -86.9697° West

1 inch = 880 yards

0 440 880
Yards

State Lands Division

of the Alabama Department of Conservation
and Natural Resources
64 North Union Street, Suite 464
Montgomery, AL 36130
Phone (334) 242-3484
Fax (334) 242-0999



State Lands Division - 2025-2030 Hunting Lease Bid Map

#35 - Morgan County

Approximately 102 ± Acres

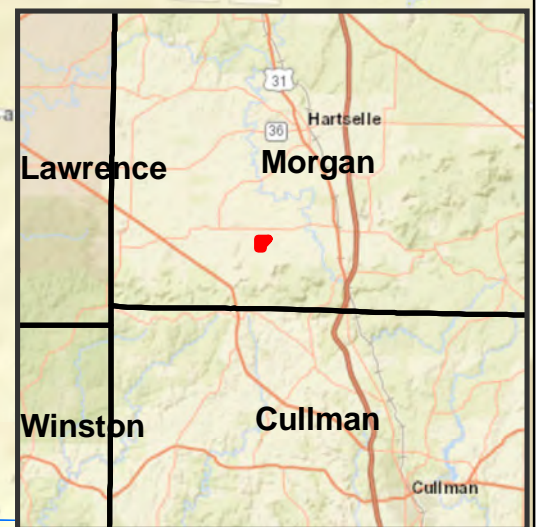
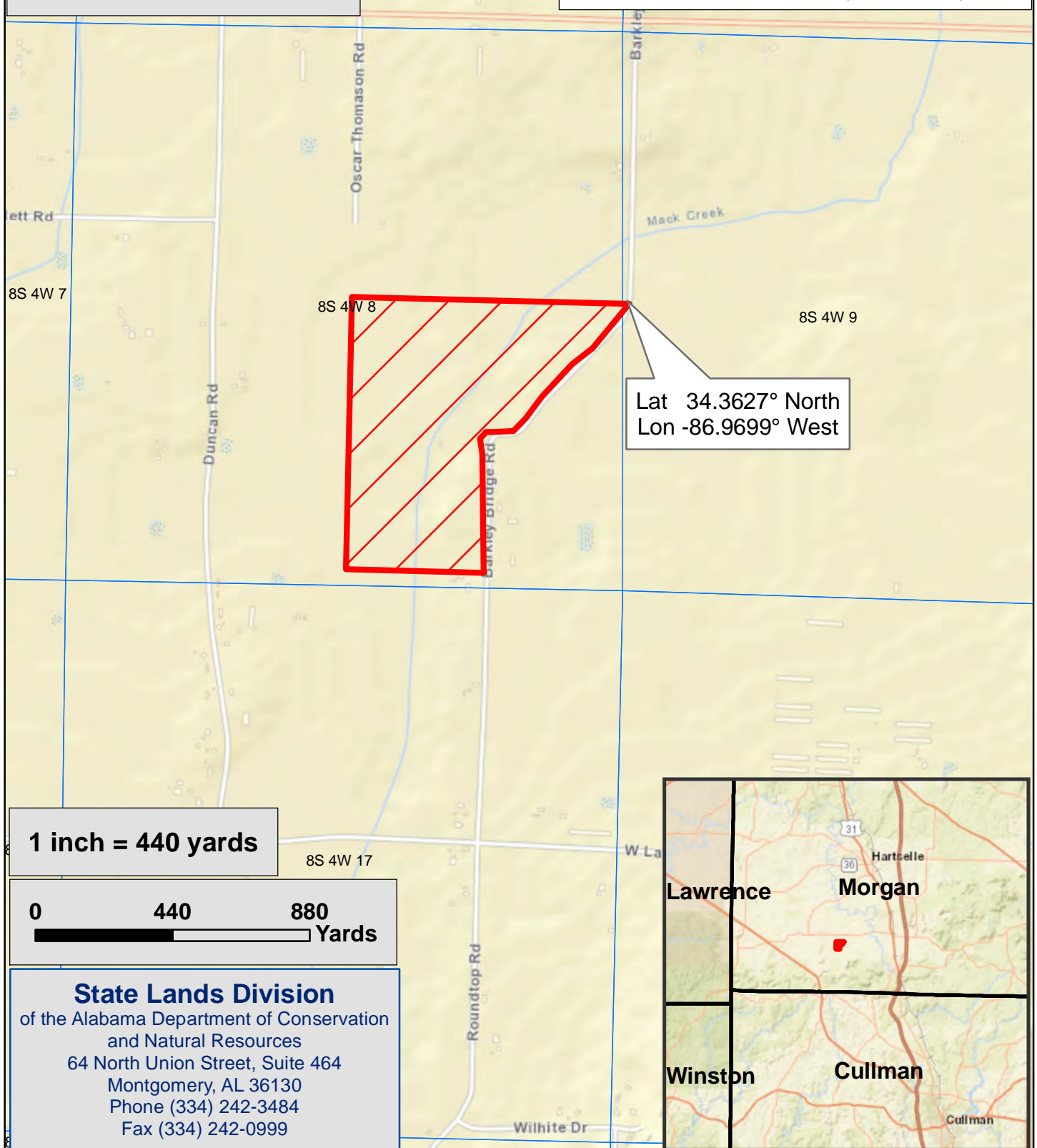
Alabama Department of Mental Health Institutional Land



Approximate Boundary



This map is an approximation for general illustration purposes only and, accordingly, should not be utilized or otherwise relied upon for any purpose. DCNR and its affiliates assume no responsibility for any inaccuracies as to boundary lines, parcel ownership, or other information contained within or depicted on the map.



State Lands Division - 2025-2030 Hunting Lease Bid Map

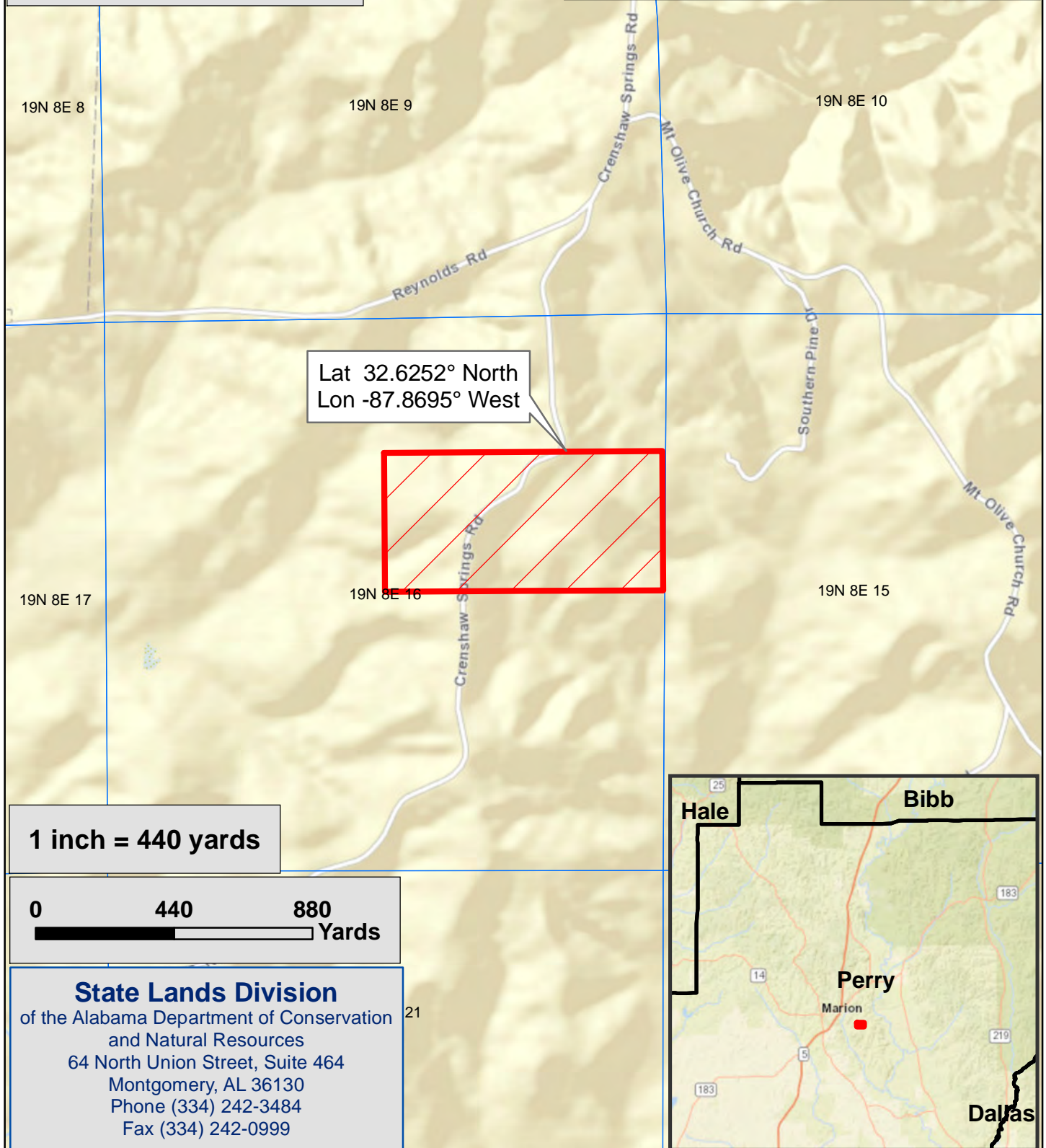
#36 - Perry County Approximately 80 ± Acres



Approximate Boundary



This map is an approximation for general illustration purposes only and, accordingly, should not be utilized or otherwise relied upon for any purpose. DCNR and its affiliates assume no responsibility for any inaccuracies as to boundary lines, parcel ownership, or other information contained within or depicted on the map.



State Lands Division - 2025-2030 Hunting Lease Bid Map

#37 - Randolph County Approximately 200 ± Acres

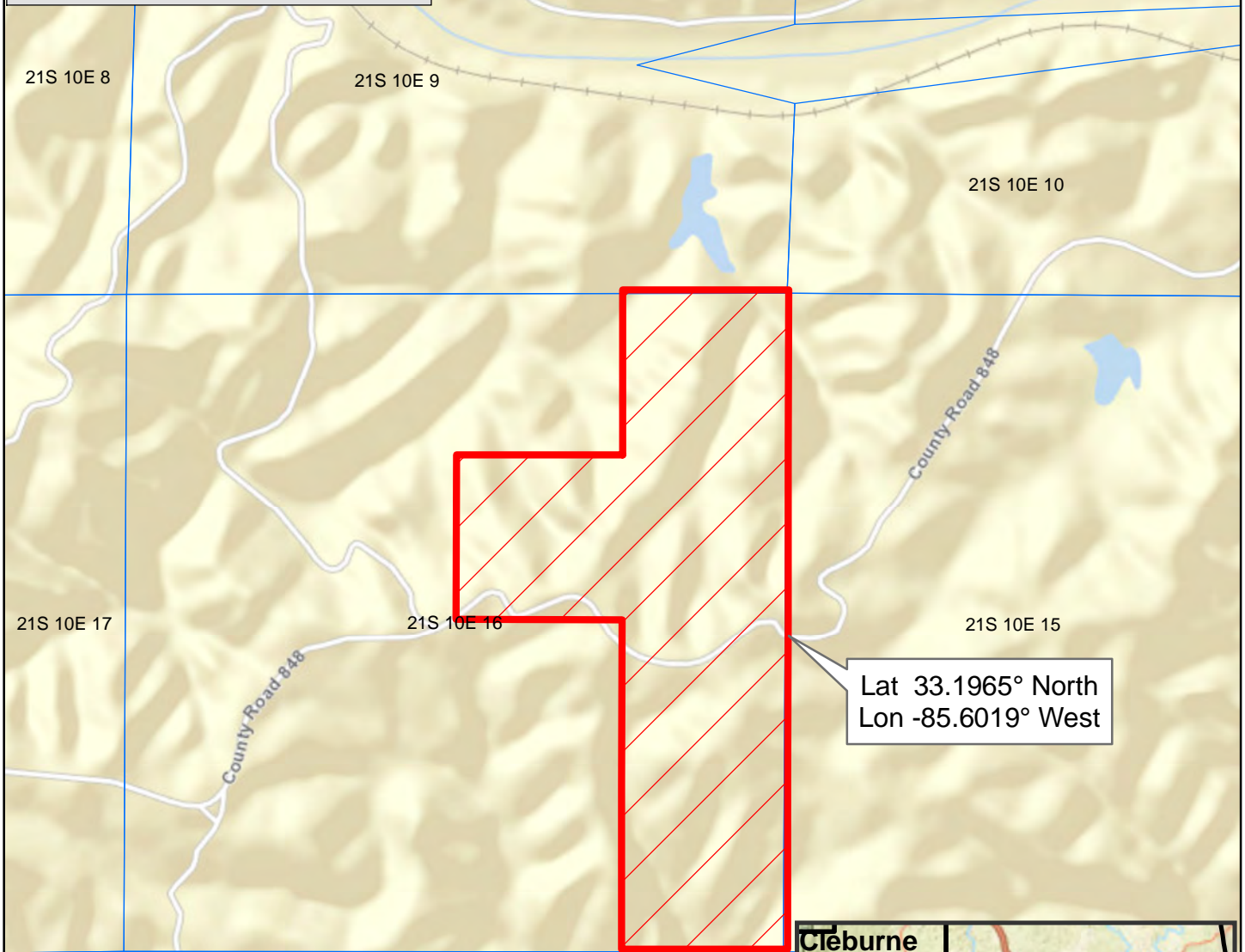


Approximate Boundary



#37

This map is an approximation for general illustration purposes only and, accordingly, should not be utilized or otherwise relied upon for any purpose. DCNR and its affiliates assume no responsibility for any inaccuracies as to boundary lines, parcel ownership, or other information contained within or depicted on the map.

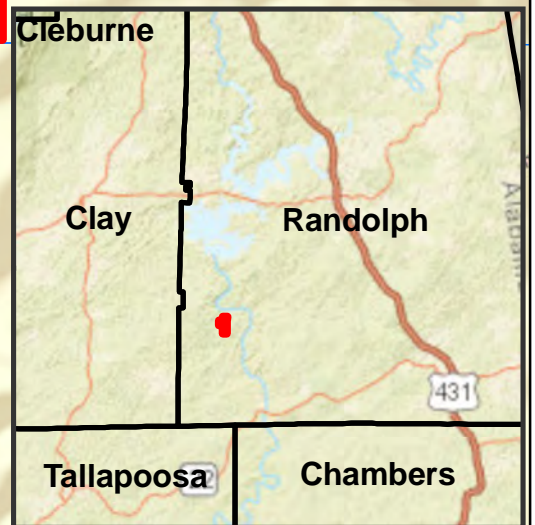


1 inch = 440 yards

0 440 880
Yards

State Lands Division

of the Alabama Department of Conservation
and Natural Resources
64 North Union Street, Suite 464
Montgomery, AL 36130
Phone (334) 242-3484
Fax (334) 242-0999



State Lands Division - 2025-2030 Hunting Lease Bid Map

#38 - Tuscaloosa County

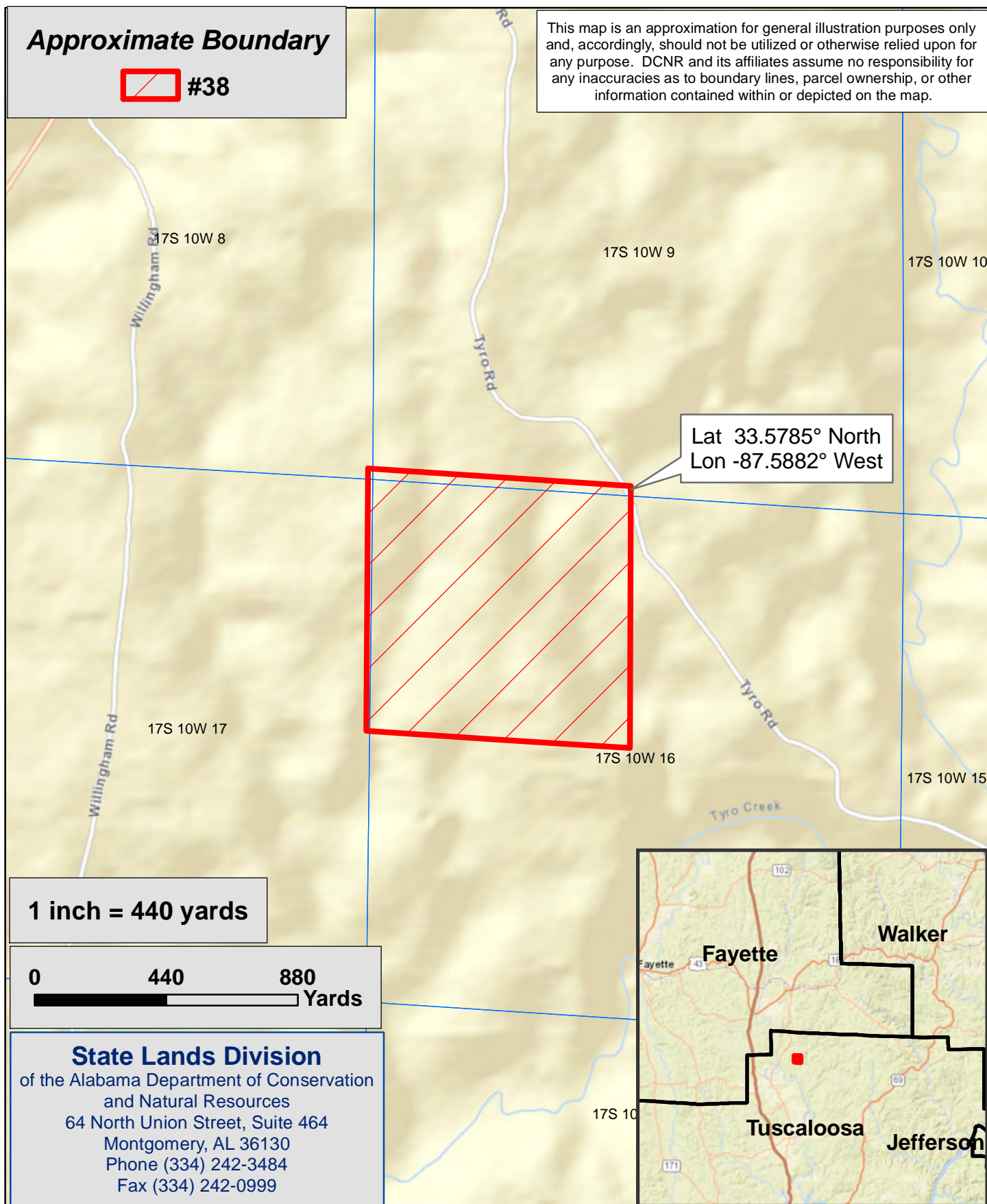
Approximately 160 ± Acres



Approximate Boundary



This map is an approximation for general illustration purposes only and, accordingly, should not be utilized or otherwise relied upon for any purpose. DCNR and its affiliates assume no responsibility for any inaccuracies as to boundary lines, parcel ownership, or other information contained within or depicted on the map.

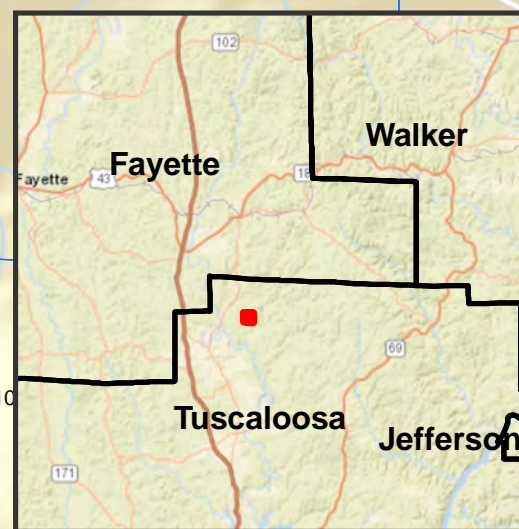


1 inch = 440 yards

0 440 880
Yards

State Lands Division

of the Alabama Department of Conservation
and Natural Resources
64 North Union Street, Suite 464
Montgomery, AL 36130
Phone (334) 242-3484
Fax (334) 242-0999



State Lands Division - 2025-2030 Hunting Lease Bid Map

#39 - Tuscaloosa County

Approximately 318 ± Acres
BOW HUNTING ONLY!

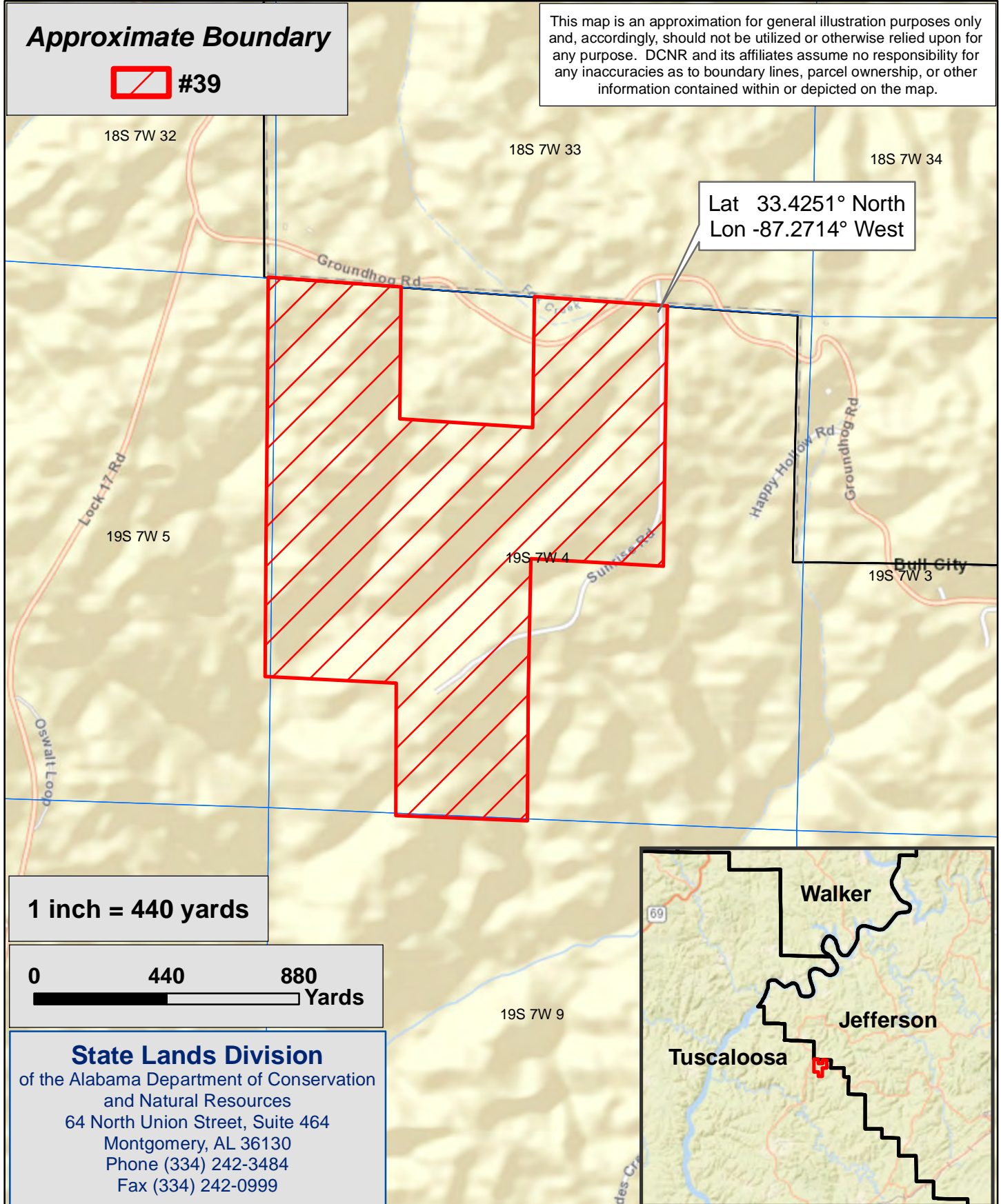


Approximate Boundary



#39

This map is an approximation for general illustration purposes only and, accordingly, should not be utilized or otherwise relied upon for any purpose. DCNR and its affiliates assume no responsibility for any inaccuracies as to boundary lines, parcel ownership, or other information contained within or depicted on the map.

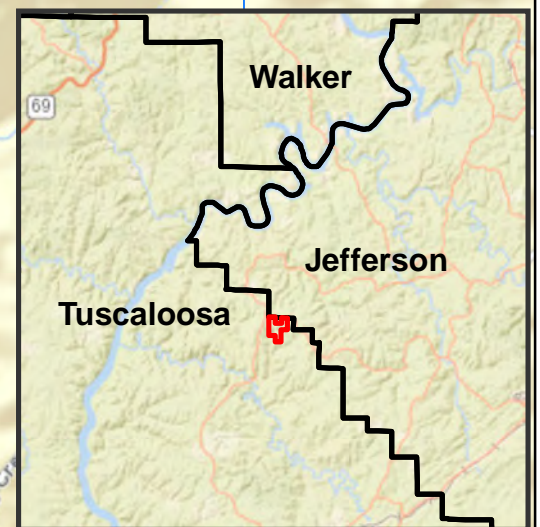


1 inch = 440 yards

0 440 880
Yards

State Lands Division

of the Alabama Department of Conservation
and Natural Resources
64 North Union Street, Suite 464
Montgomery, AL 36130
Phone (334) 242-3484
Fax (334) 242-0999



State Lands Division - 2025-2030 Hunting Lease Bid Map
#40 - Tuscaloosa County
Approximately 320 ± Acres
BOW HUNTING ONLY!



Approximate Boundary



This map is an approximation for general illustration purposes only and, accordingly, should not be utilized or otherwise relied upon for any purpose. DCNR and its affiliates assume no responsibility for any inaccuracies as to boundary lines, parcel ownership, or other information contained within or depicted on the map.

Lat 33.4252° North
Lon -87.2872° West

18S 7W 31

18S 7W 32

18S 7W 33

19S 7W 6

19S 7W 5

19S 7W 4

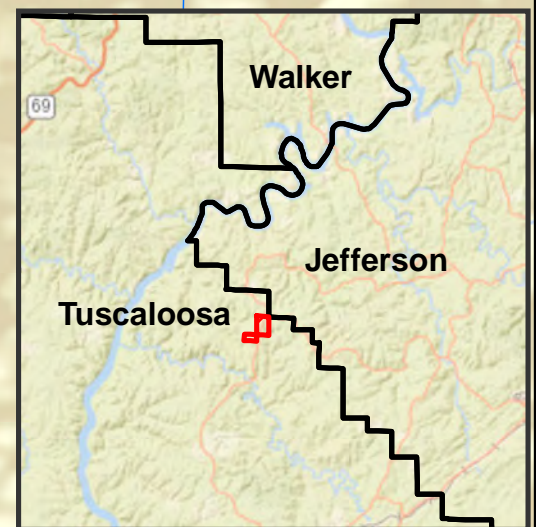
19S 7W 8

1 inch = 440 yards

0 440 880
Yards

State Lands Division

of the Alabama Department of Conservation
and Natural Resources
64 North Union Street, Suite 464
Montgomery, AL 36130
Phone (334) 242-3484
Fax (334) 242-0999



State Lands Division - 2025-2030 Hunting Lease Bid Map

#41 - Tuscaloosa County Approximately 80 ± Acres



Approximate Boundary



This map is an approximation for general illustration purposes only and, accordingly, should not be utilized or otherwise relied upon for any purpose. DCNR and its affiliates assume no responsibility for any inaccuracies as to boundary lines, parcel ownership, or other information contained within or depicted on the map.

18S 7W 31

19S 8W 1

19S 7W 6

19S 7W 5

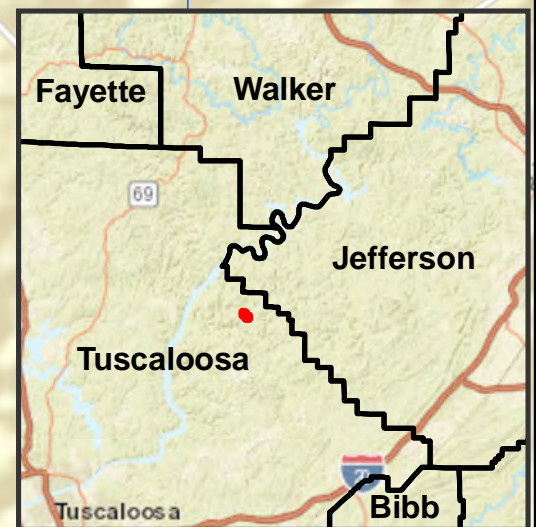
Lat 33.4119° North
Lon -87.3104° West

1 inch = 440 yards

0 440 880
Yards

State Lands Division

of the Alabama Department of Conservation
and Natural Resources
64 North Union Street, Suite 464
Montgomery, AL 36130
Phone (334) 242-3484
Fax (334) 242-0999



State Lands Division - 2025-2030 Hunting Lease Bid Map

#42 - Tuscaloosa County

Approximately 120 ± Acres

BOW HUNTING ONLY!

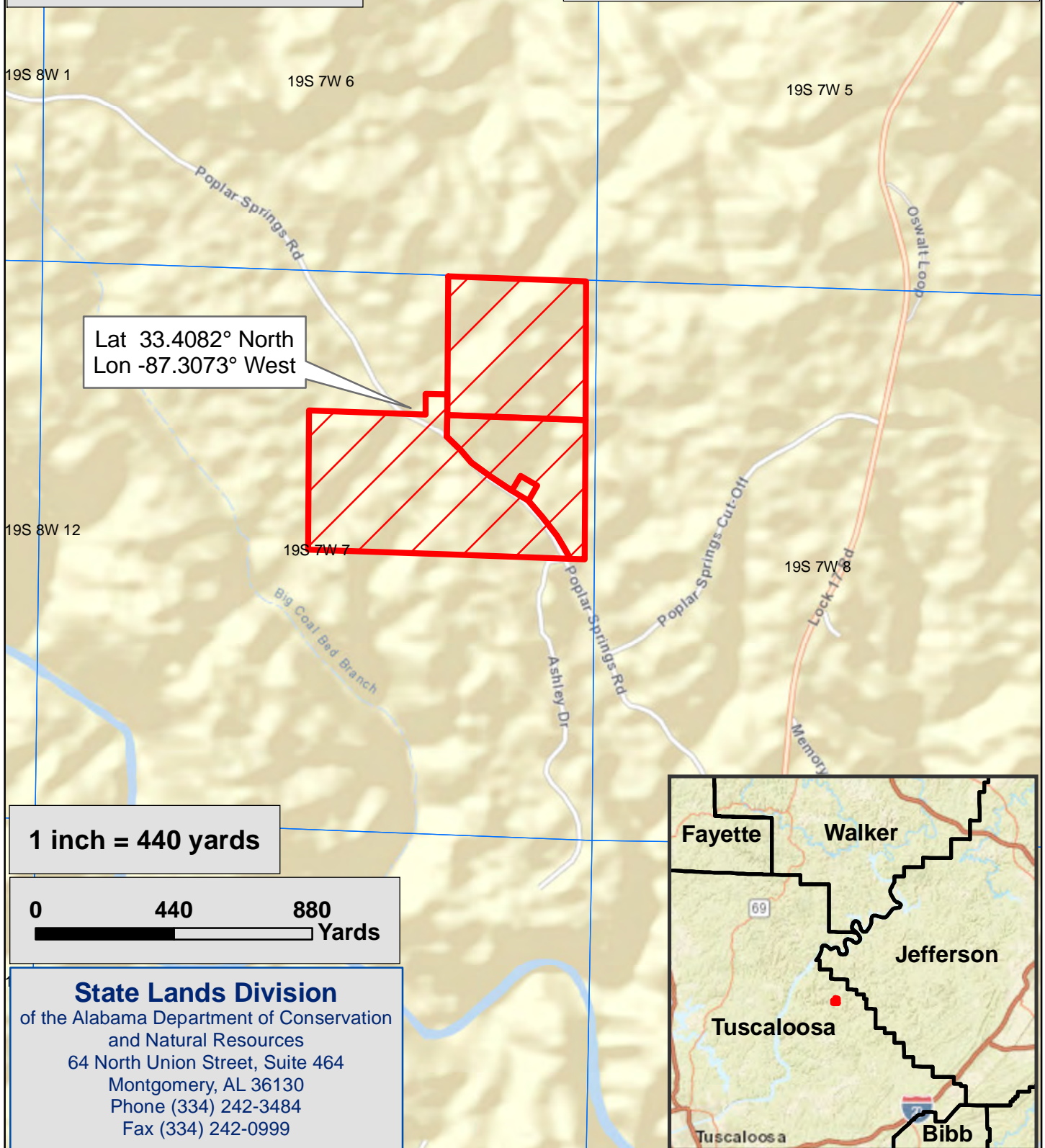


Approximate Boundary



#42

This map is an approximation for general illustration purposes only and, accordingly, should not be utilized or otherwise relied upon for any purpose. DCNR and its affiliates assume no responsibility for any inaccuracies as to boundary lines, parcel ownership, or other information contained within or depicted on the map.

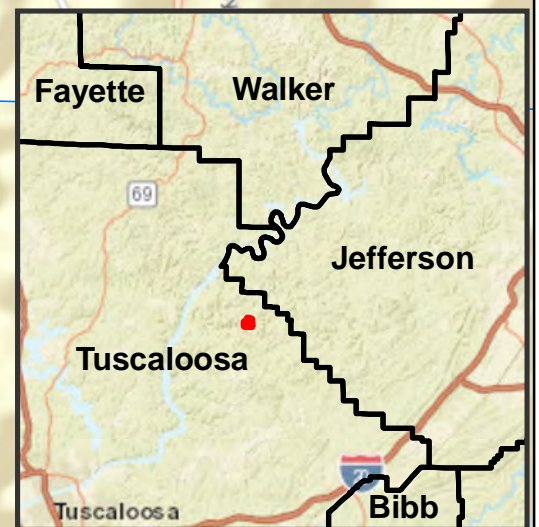


1 inch = 440 yards

0 440 880
Yards

State Lands Division

of the Alabama Department of Conservation
and Natural Resources
64 North Union Street, Suite 464
Montgomery, AL 36130
Phone (334) 242-3484
Fax (334) 242-0999



State Lands Division - 2025-2030 Hunting Lease Bid Map

#43 - Tuscaloosa County Approximately 1,400 ± Acres



Approximate Boundary

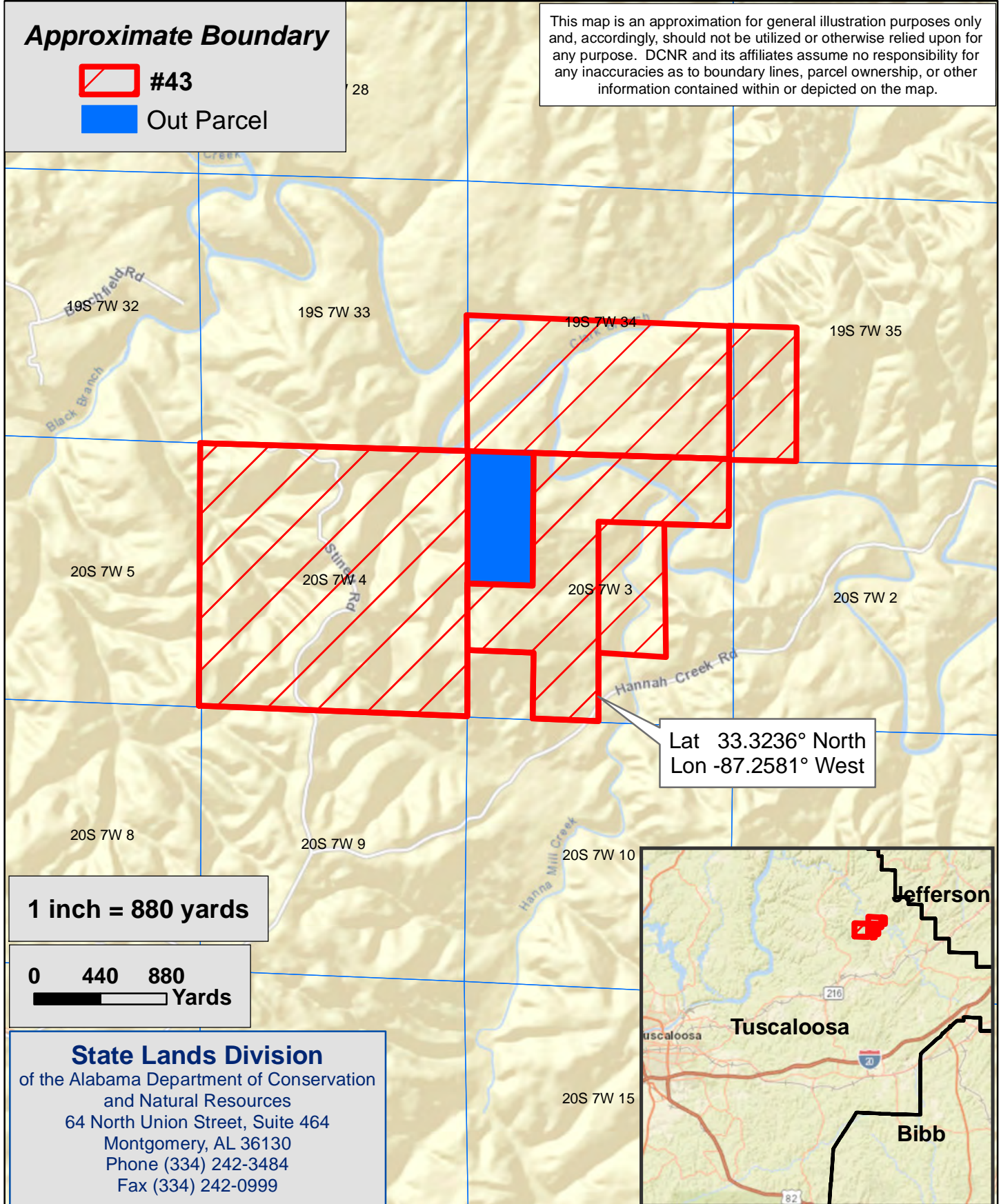


#43



Out Parcel

This map is an approximation for general illustration purposes only and, accordingly, should not be utilized or otherwise relied upon for any purpose. DCNR and its affiliates assume no responsibility for any inaccuracies as to boundary lines, parcel ownership, or other information contained within or depicted on the map.



State Lands Division - 2025-2030 Hunting Lease Bid Map

#44 - Tuscaloosa County

Approximately 883 ± Acres

Alabama Department of Mental Health Institutional Land



Approximate Boundary

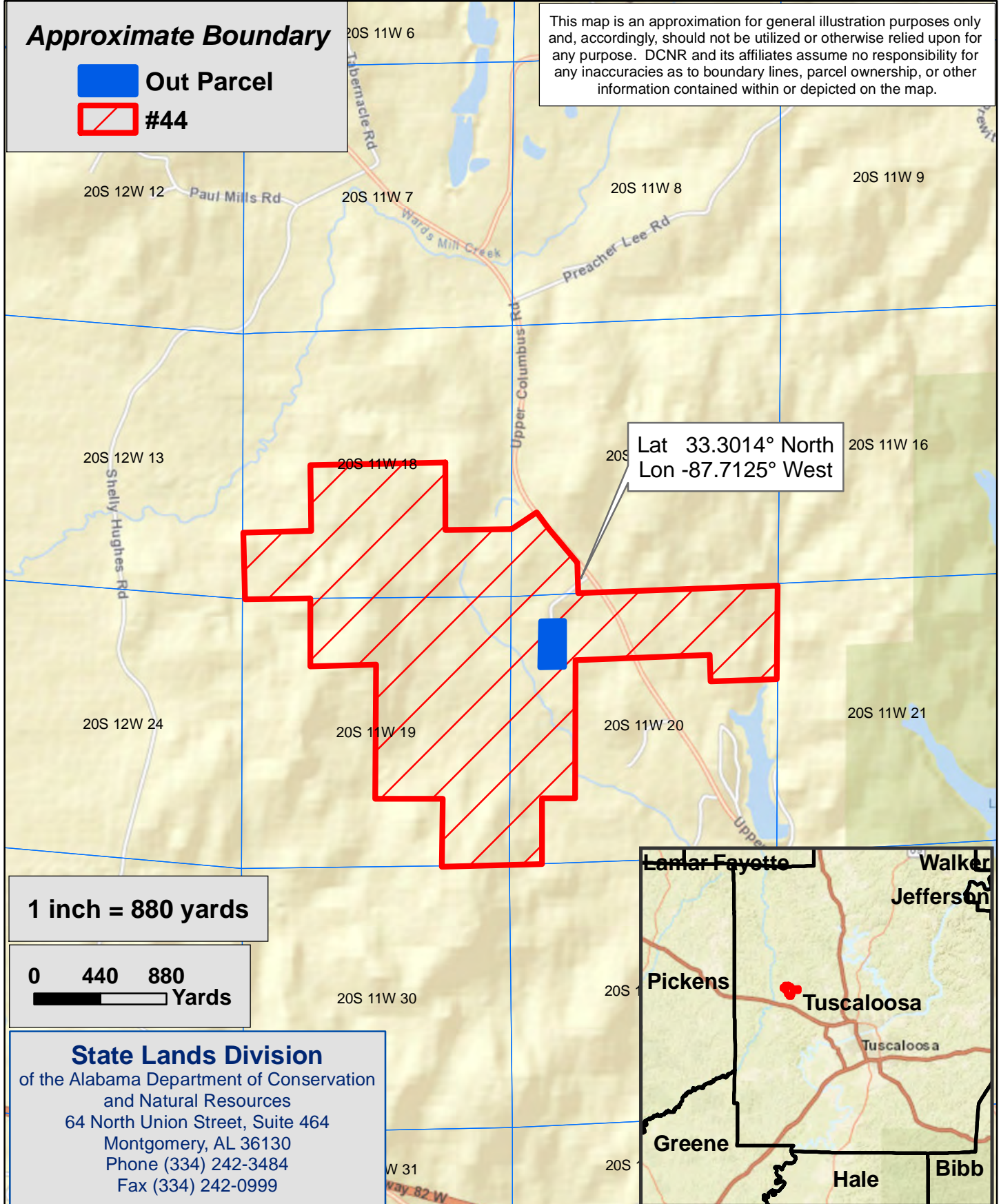


Out Parcel



#44

This map is an approximation for general illustration purposes only and, accordingly, should not be utilized or otherwise relied upon for any purpose. DCNR and its affiliates assume no responsibility for any inaccuracies as to boundary lines, parcel ownership, or other information contained within or depicted on the map.



1 inch = 880 yards

0 440 880
Yards

State Lands Division

of the Alabama Department of Conservation
and Natural Resources
64 North Union Street, Suite 464
Montgomery, AL 36130
Phone (334) 242-3484
Fax (334) 242-0999



State Lands Division - 2025-2030 Hunting Lease Bid Map
#45 - Tuscaloosa County
Approximately 251 ± Acres
Alabama Department of Mental Health Institutional Land



Approximate Boundary



#45

This map is an approximation for general illustration purposes only and, accordingly, should not be utilized or otherwise relied upon for any purpose. DCNR and its affiliates assume no responsibility for any inaccuracies as to boundary lines, parcel ownership, or other information contained within or depicted on the map.

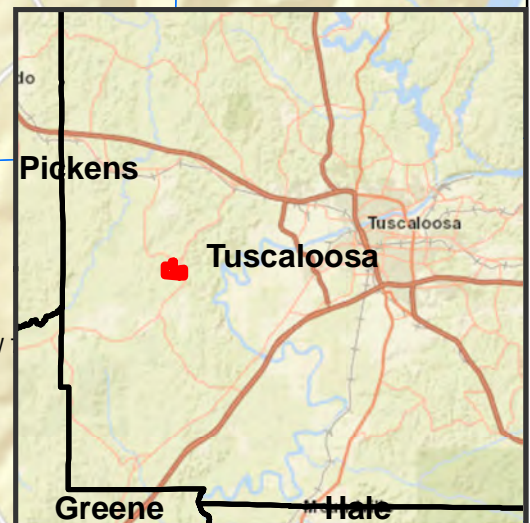
Lat 33.1819° North
Lon -87.7307° West

1 inch = 880 yards

0 440 880
Yards

State Lands Division

of the Alabama Department of Conservation
and Natural Resources
64 North Union Street, Suite 464
Montgomery, AL 36130
Phone (334) 242-3484
Fax (334) 242-0999



State Lands Division - 2025-2030 Hunting Lease Bid Map

#46 - Tuscaloosa County Approximately 120 ± Acres



Approximate Boundary



This map is an approximation for general illustration purposes only and, accordingly, should not be utilized or otherwise relied upon for any purpose. DCNR and its affiliates assume no responsibility for any inaccuracies as to boundary lines, parcel ownership, or other information contained within or depicted on the map.

GATE

Lat 33.2433° North
Lon -87.4446° West

21S 9W 2

21S 9W 1

Holt Lock and Dam Rd

Griffin Way

Hallman Lakes Dr

Holt Pe

Larue

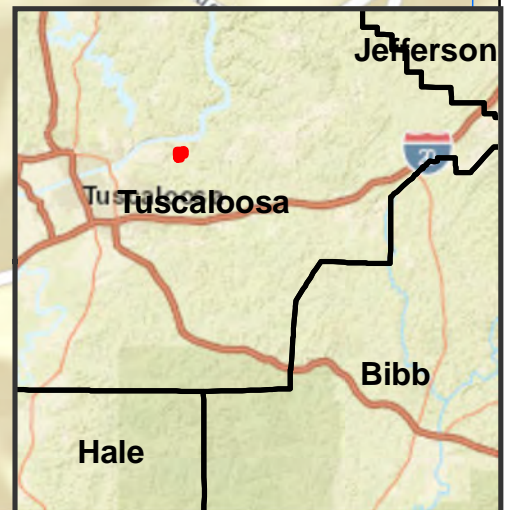
21S 9W 11

1 inch = 220 yards

0 440 880 Yards

State Lands Division

of the Alabama Department of Conservation
and Natural Resources
64 North Union Street, Suite 464
Montgomery, AL 36130
Phone (334) 242-3484
Fax (334) 242-0999



State Lands Division - 2025-2030 Hunting Lease Bid Map

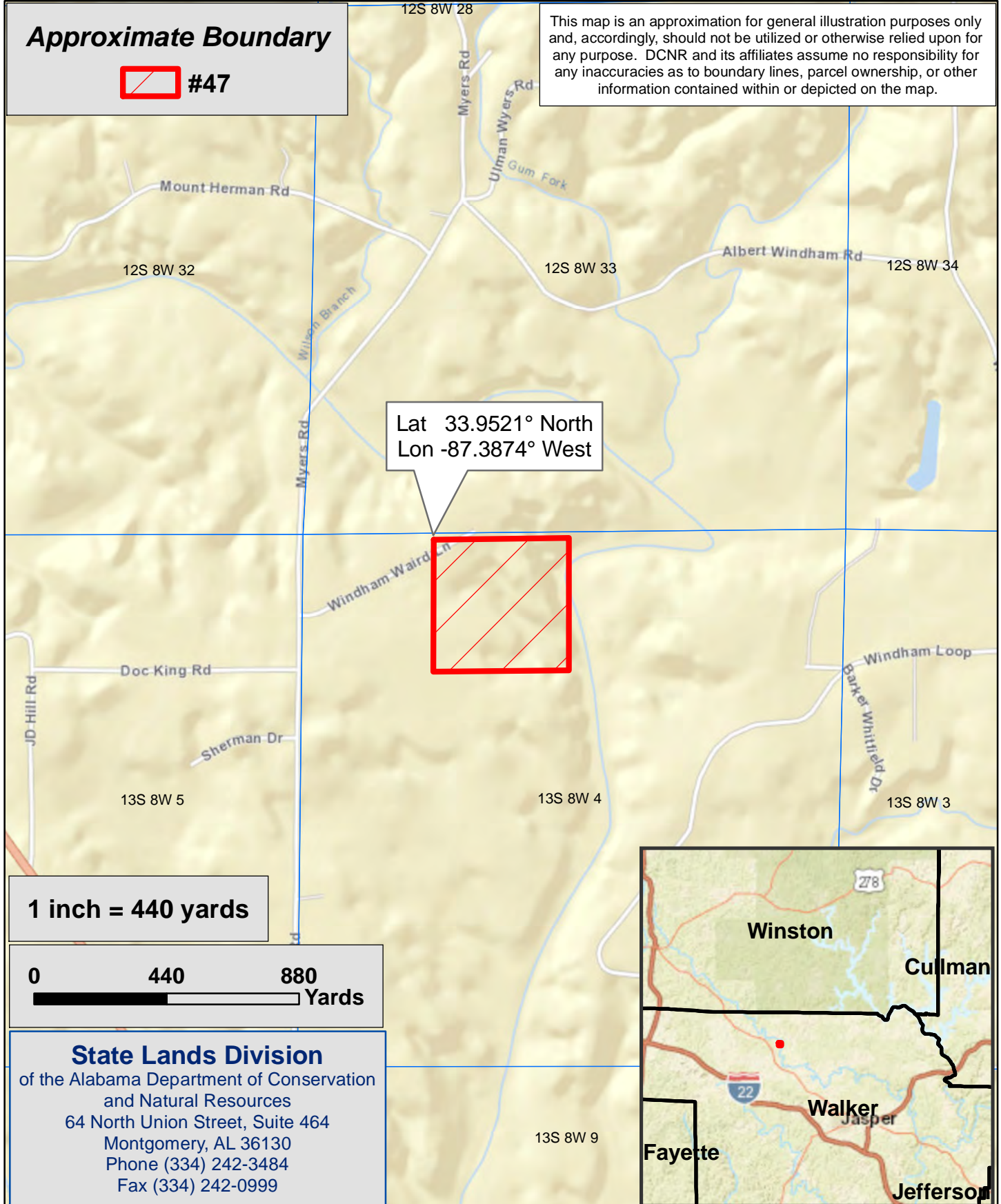
#47 - Walker County Approximately 40 ± Acres



Approximate Boundary



This map is an approximation for general illustration purposes only and, accordingly, should not be utilized or otherwise relied upon for any purpose. DCNR and its affiliates assume no responsibility for any inaccuracies as to boundary lines, parcel ownership, or other information contained within or depicted on the map.



State Lands Division - 2025-2030 Hunting Lease Bid Map

#48 - Walker County Approximately 80 ± Acres



Approximate Boundary



#48

This map is an approximation for general illustration purposes only and, accordingly, should not be utilized or otherwise relied upon for any purpose. DCNR and its affiliates assume no responsibility for any inaccuracies as to boundary lines, parcel ownership, or other information contained within or depicted on the map.

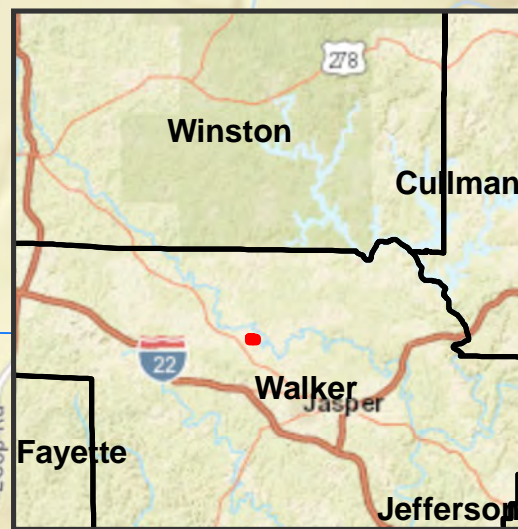
Lat 33.9051° North
Lon -87.3438° West

1 inch = 440 yards

0 440 880
Yards

State Lands Division

of the Alabama Department of Conservation
and Natural Resources
64 North Union Street, Suite 464
Montgomery, AL 36130
Phone (334) 242-3484
Fax (334) 242-0999



State Lands Division - 2025-2030 Hunting Lease Bid Map

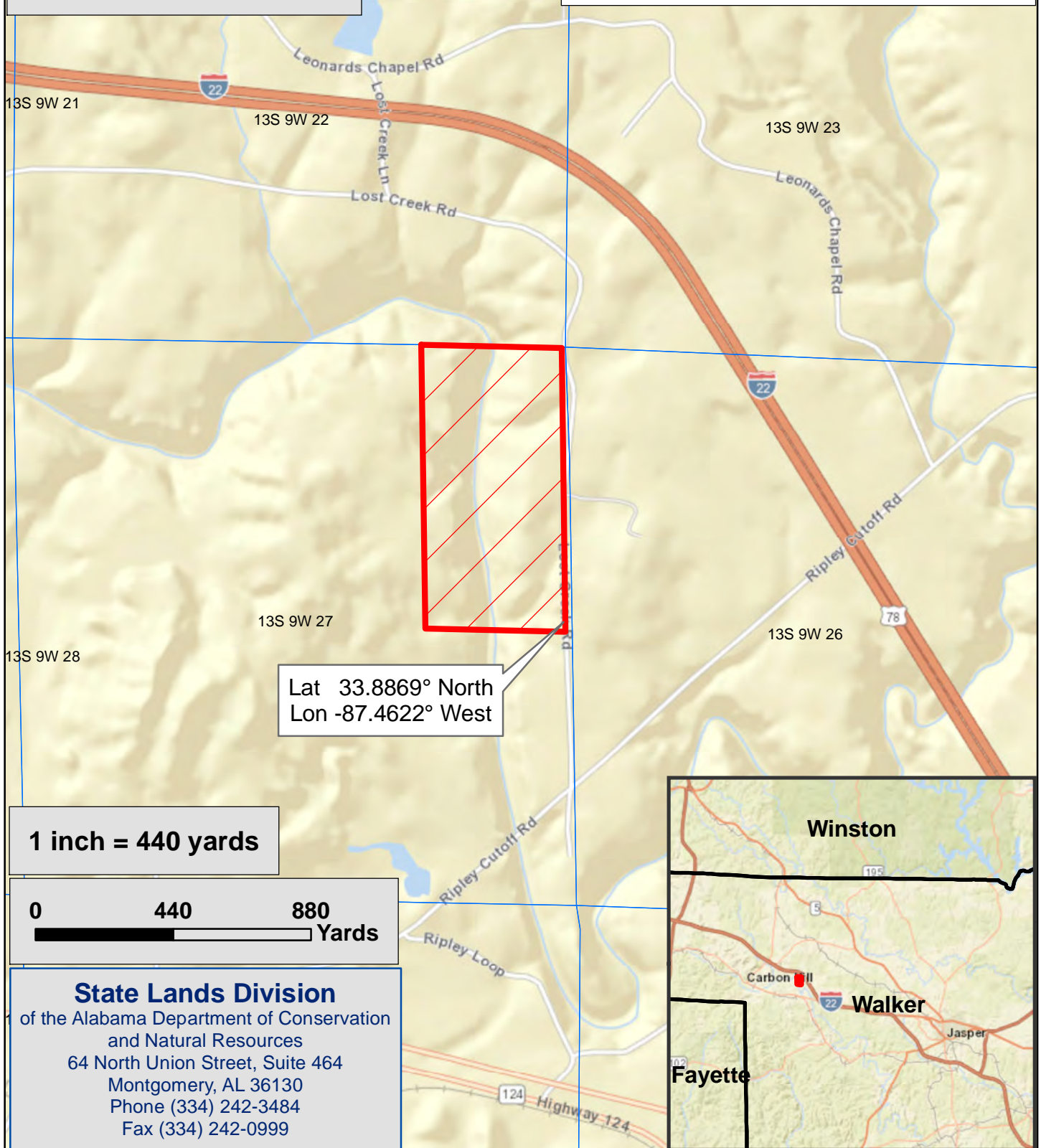
#49 - Walker County Approximately 80 ± Acres



Approximate Boundary



This map is an approximation for general illustration purposes only and, accordingly, should not be utilized or otherwise relied upon for any purpose. DCNR and its affiliates assume no responsibility for any inaccuracies as to boundary lines, parcel ownership, or other information contained within or depicted on the map.



Lat 33.8869° North
Lon -87.4622° West

1 inch = 440 yards

0 440 880
Yards

State Lands Division

of the Alabama Department of Conservation
and Natural Resources
64 North Union Street, Suite 464
Montgomery, AL 36130
Phone (334) 242-3484
Fax (334) 242-0999

State Lands Division - 2025-2030 Hunting Lease Bid Map

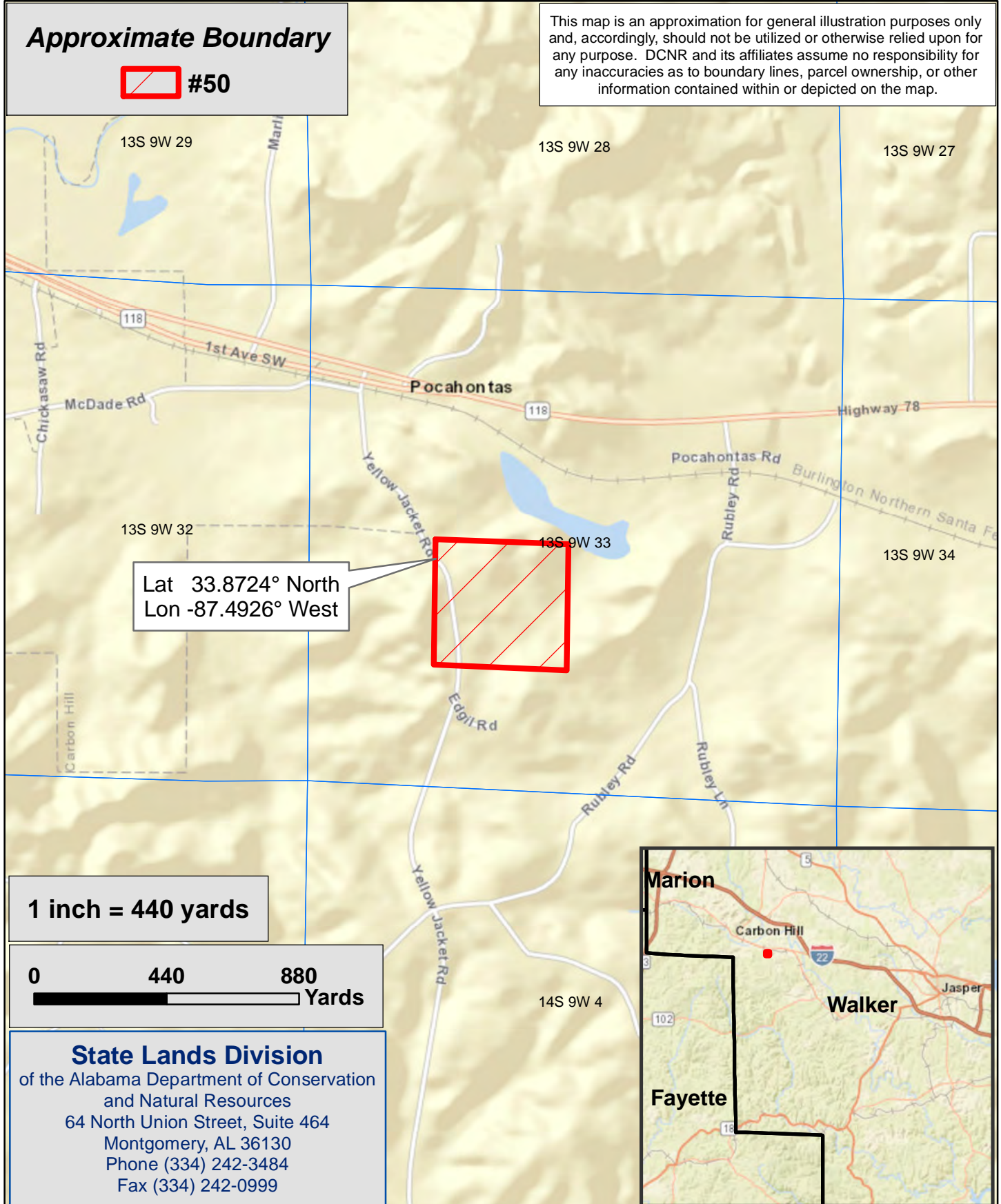
#50 - Walker County Approximately 40 ± Acres



Approximate Boundary



This map is an approximation for general illustration purposes only and, accordingly, should not be utilized or otherwise relied upon for any purpose. DCNR and its affiliates assume no responsibility for any inaccuracies as to boundary lines, parcel ownership, or other information contained within or depicted on the map.



State Lands Division - 2025-2030 Hunting Lease Bid Map

#51 - Walker County Approximately 40 ± Acres

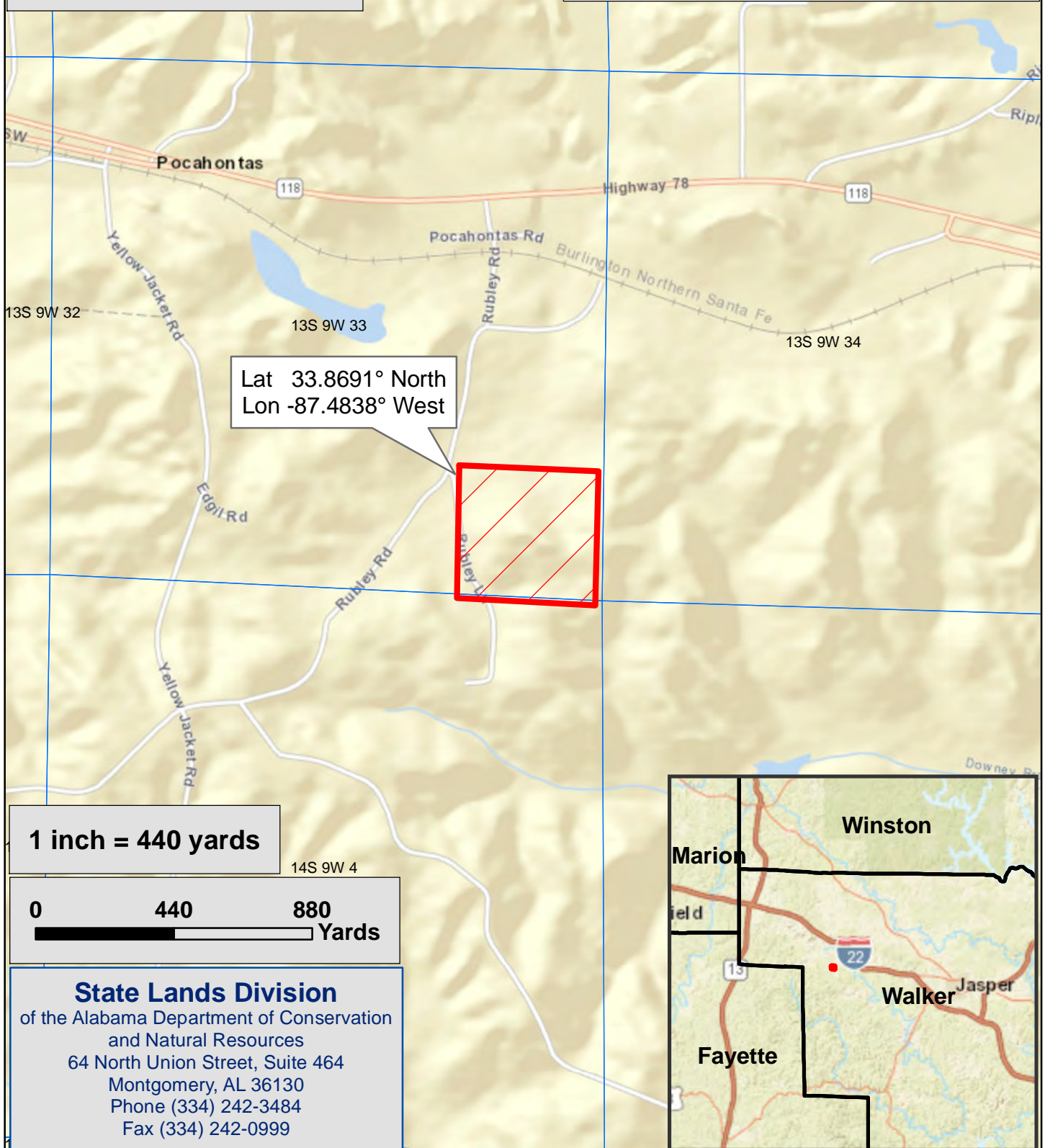


Approximate Boundary



#51

This map is an approximation for general illustration purposes only and, accordingly, should not be utilized or otherwise relied upon for any purpose. DCNR and its affiliates assume no responsibility for any inaccuracies as to boundary lines, parcel ownership, or other information contained within or depicted on the map.



State Lands Division - 2025-2030 Hunting Lease Bid Map

#52 - Walker County Approximately 36 ± Acres



Approximate Boundary



#52

This map is an approximation for general illustration purposes only and, accordingly, should not be utilized or otherwise relied upon for any purpose. DCNR and its affiliates assume no responsibility for any inaccuracies as to boundary lines, parcel ownership, or other information contained within or depicted on the map.

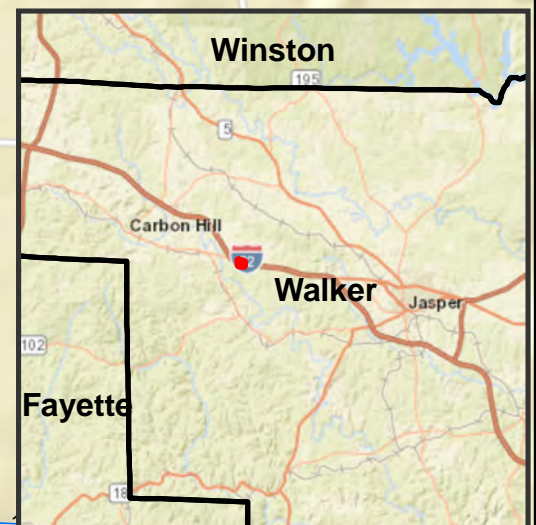
Lat 33.8678° North
Lon -87.4273° West

1 inch = 440 yards

0 440 880
Yards

State Lands Division

of the Alabama Department of Conservation
and Natural Resources
64 North Union Street, Suite 464
Montgomery, AL 36130
Phone (334) 242-3484
Fax (334) 242-0999



State Lands Division - 2025-2030 Hunting Lease Bid Map

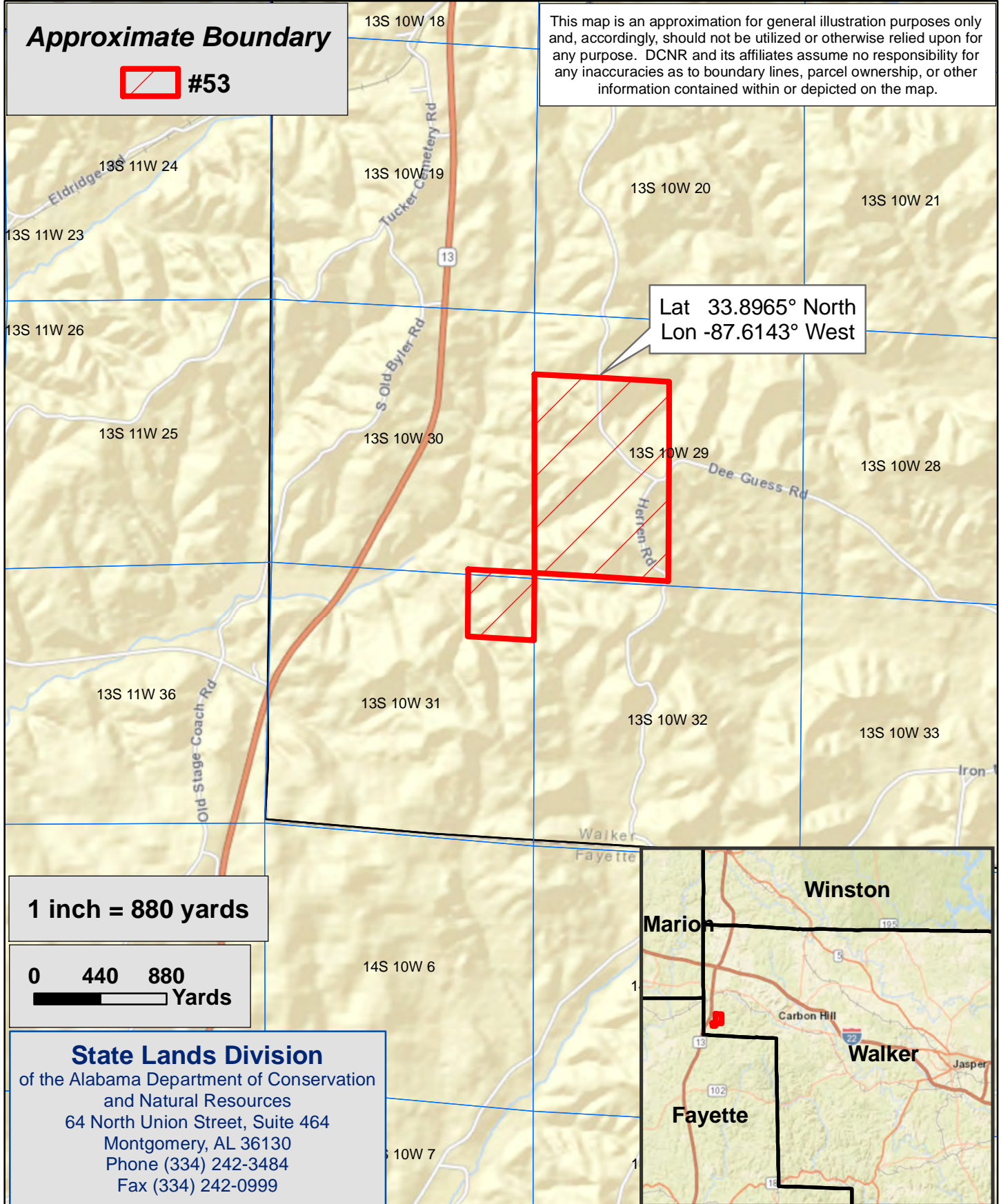
#53 - Walker County Approximately 282 ± Acres



Approximate Boundary



This map is an approximation for general illustration purposes only and, accordingly, should not be utilized or otherwise relied upon for any purpose. DCNR and its affiliates assume no responsibility for any inaccuracies as to boundary lines, parcel ownership, or other information contained within or depicted on the map.



Lat 33.8965° North
Lon -87.6143° West

1 inch = 880 yards

0 440 880
Yards

State Lands Division

of the Alabama Department of Conservation
and Natural Resources
64 North Union Street, Suite 464
Montgomery, AL 36130
Phone (334) 242-3484
Fax (334) 242-0999

State Lands Division - 2025-2030 Hunting Lease Bid Map

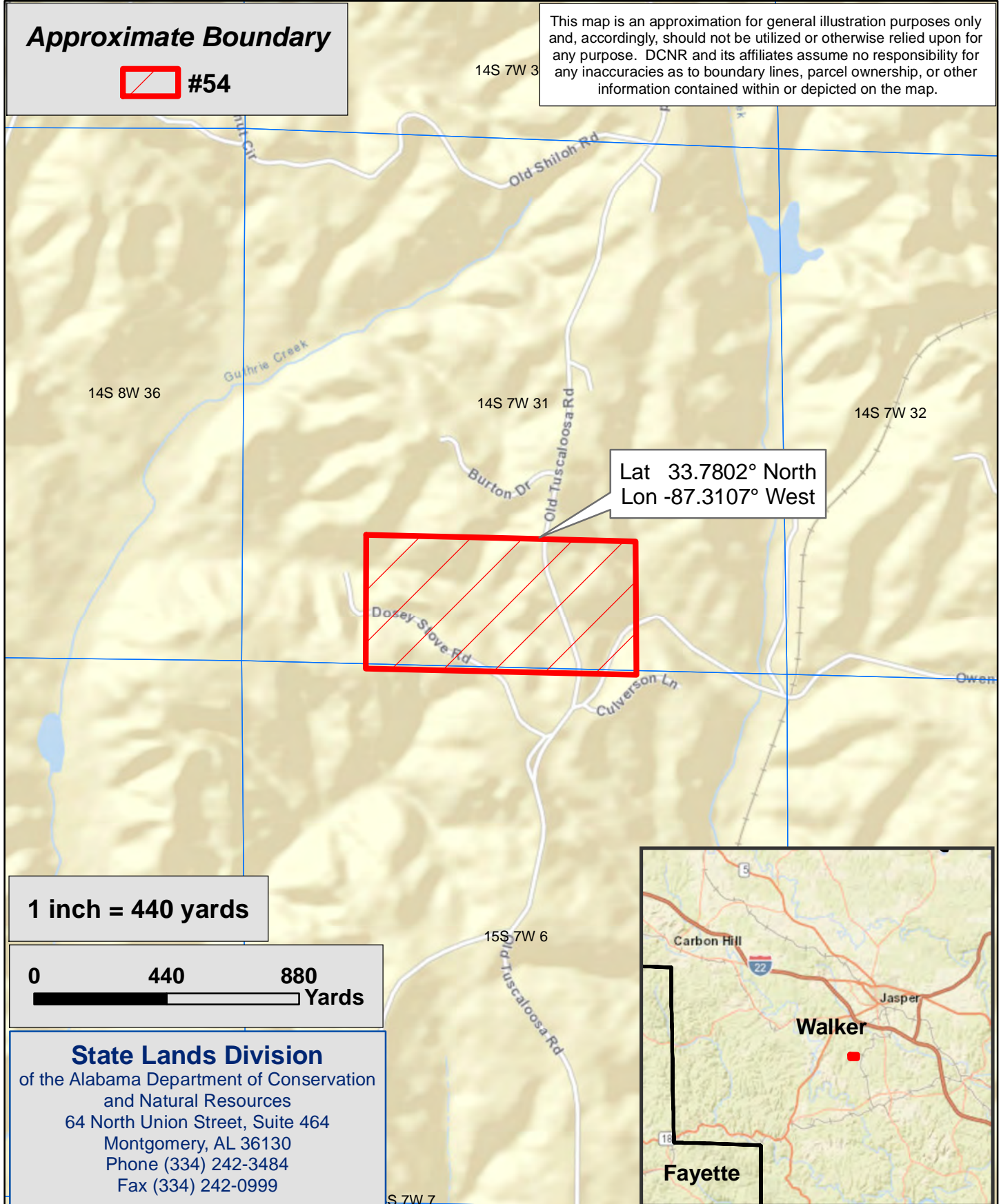
#54 - Walker County Approximately 80 ± Acres



Approximate Boundary



This map is an approximation for general illustration purposes only and, accordingly, should not be utilized or otherwise relied upon for any purpose. DCNR and its affiliates assume no responsibility for any inaccuracies as to boundary lines, parcel ownership, or other information contained within or depicted on the map.



1 inch = 440 yards

0 440 880
Yards

State Lands Division

of the Alabama Department of Conservation
and Natural Resources
64 North Union Street, Suite 464
Montgomery, AL 36130
Phone (334) 242-3484
Fax (334) 242-0999

State Lands Division - 2025-2030 Hunting Lease Bid Map

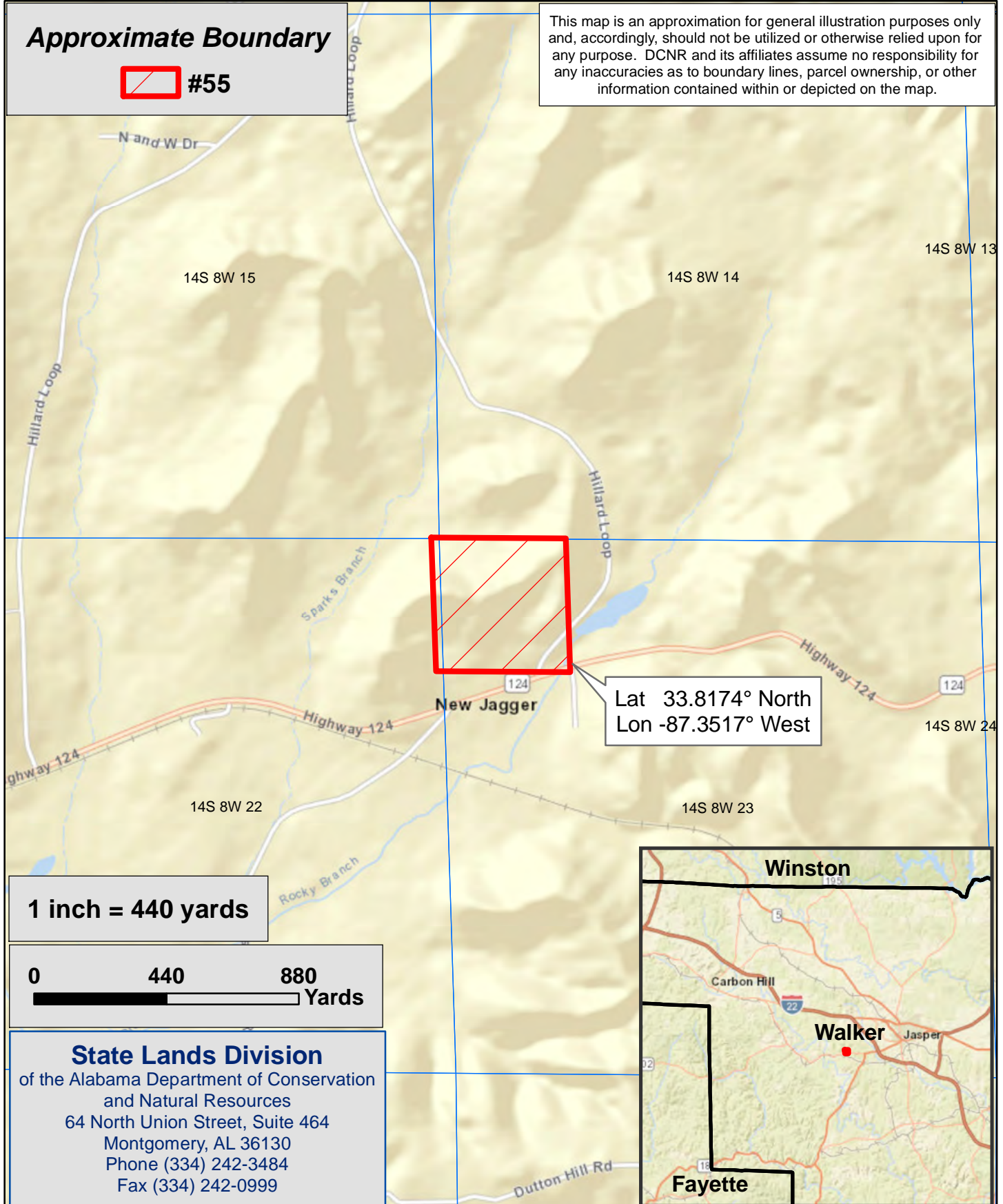
#55 - Walker County Approximately 40 ± Acres



Approximate Boundary



This map is an approximation for general illustration purposes only and, accordingly, should not be utilized or otherwise relied upon for any purpose. DCNR and its affiliates assume no responsibility for any inaccuracies as to boundary lines, parcel ownership, or other information contained within or depicted on the map.



1 inch = 440 yards

0 440 880
Yards

State Lands Division

of the Alabama Department of Conservation
and Natural Resources
64 North Union Street, Suite 464
Montgomery, AL 36130
Phone (334) 242-3484
Fax (334) 242-0999

State Lands Division - 2025-2030 Hunting Lease Bid Map

#56 - Walker County Approximately 80 ± Acres

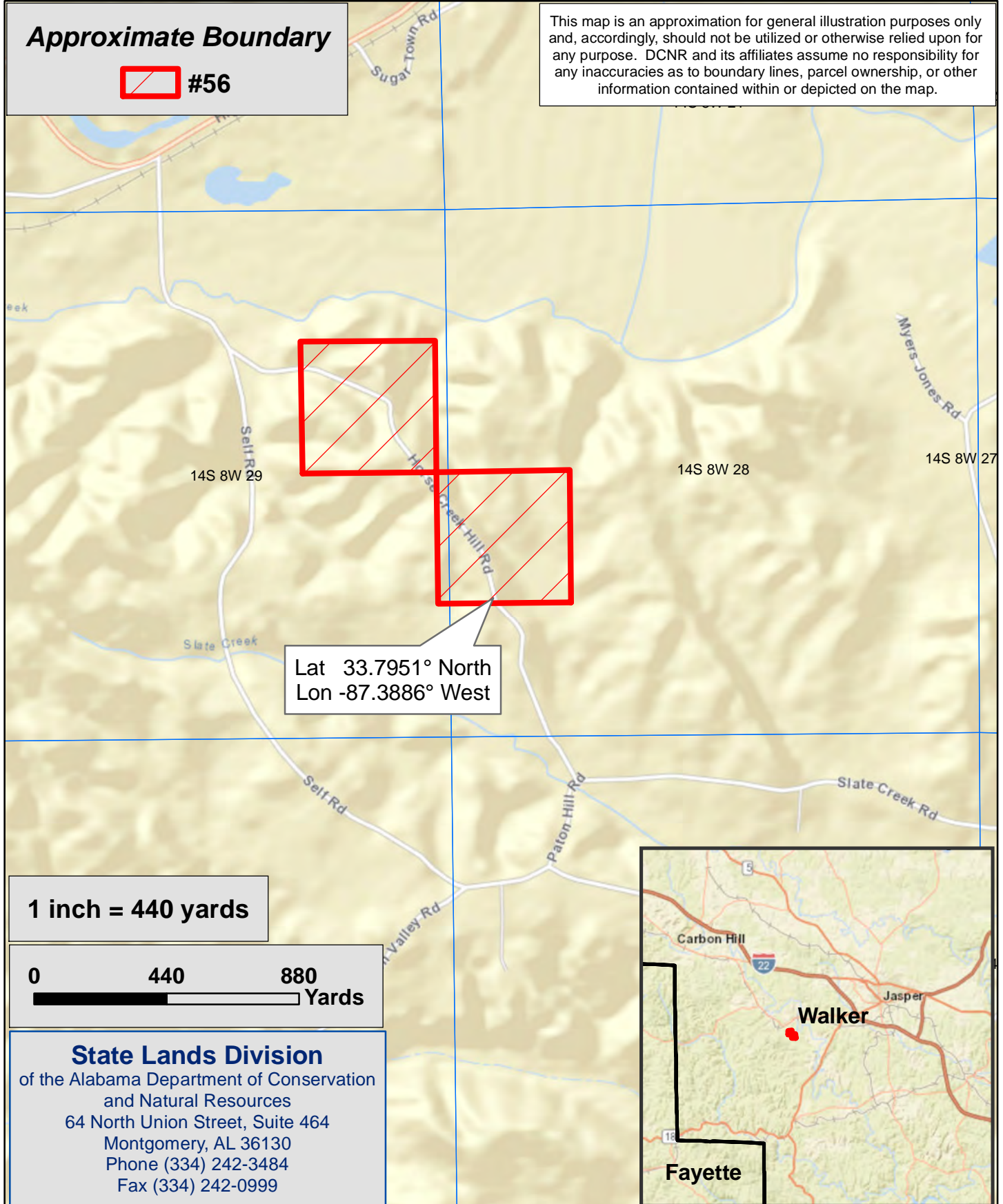


Approximate Boundary



#56

This map is an approximation for general illustration purposes only and, accordingly, should not be utilized or otherwise relied upon for any purpose. DCNR and its affiliates assume no responsibility for any inaccuracies as to boundary lines, parcel ownership, or other information contained within or depicted on the map.



State Lands Division - 2025-2030 Hunting Lease Bid Map

#57 - Walker County Approximately 920 ± Acres

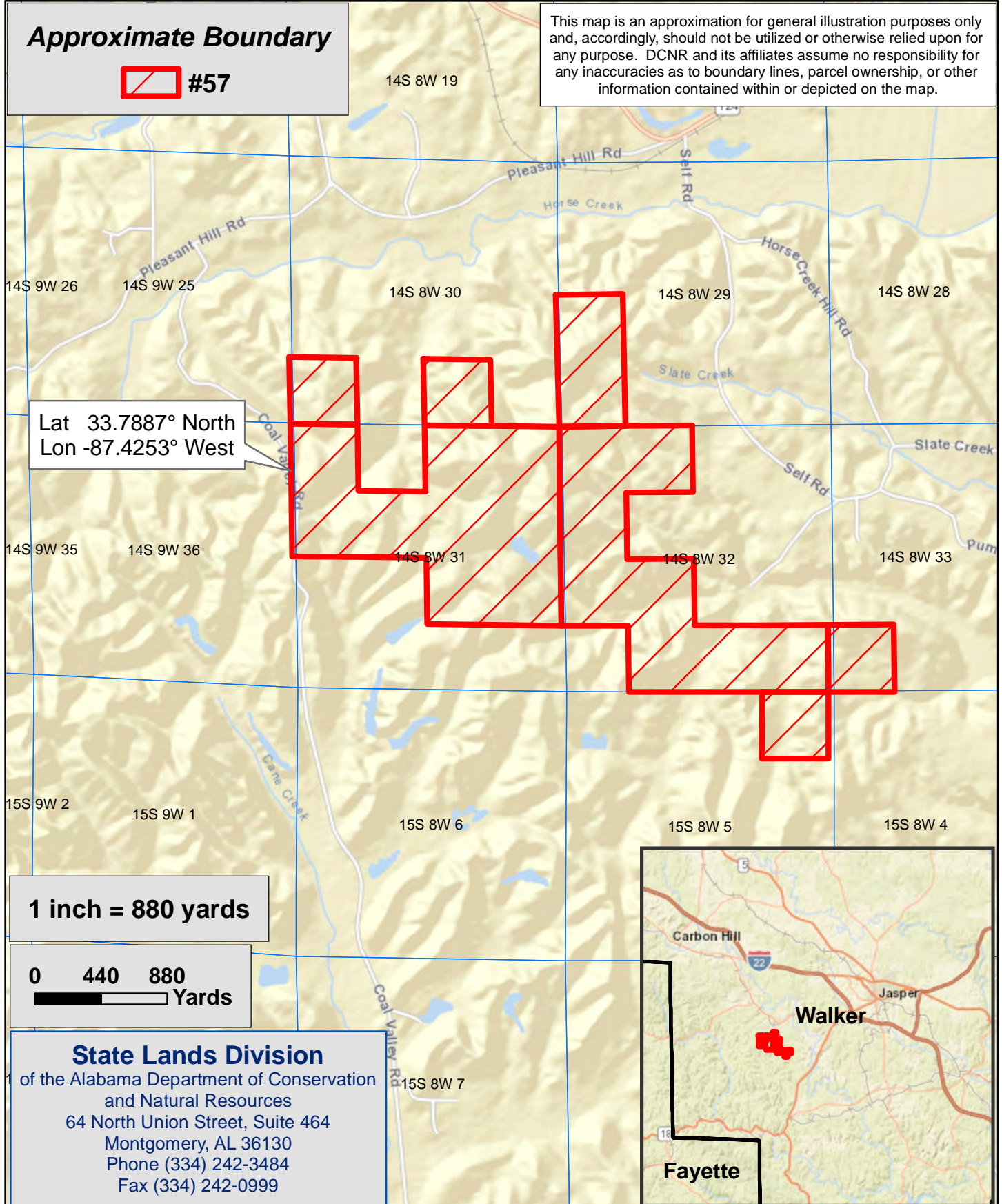


Approximate Boundary



#57

This map is an approximation for general illustration purposes only and, accordingly, should not be utilized or otherwise relied upon for any purpose. DCNR and its affiliates assume no responsibility for any inaccuracies as to boundary lines, parcel ownership, or other information contained within or depicted on the map.



State Lands Division - 2025-2030 Hunting Lease Bid Map

#58 - Walker County Approximately 80 ± Acres

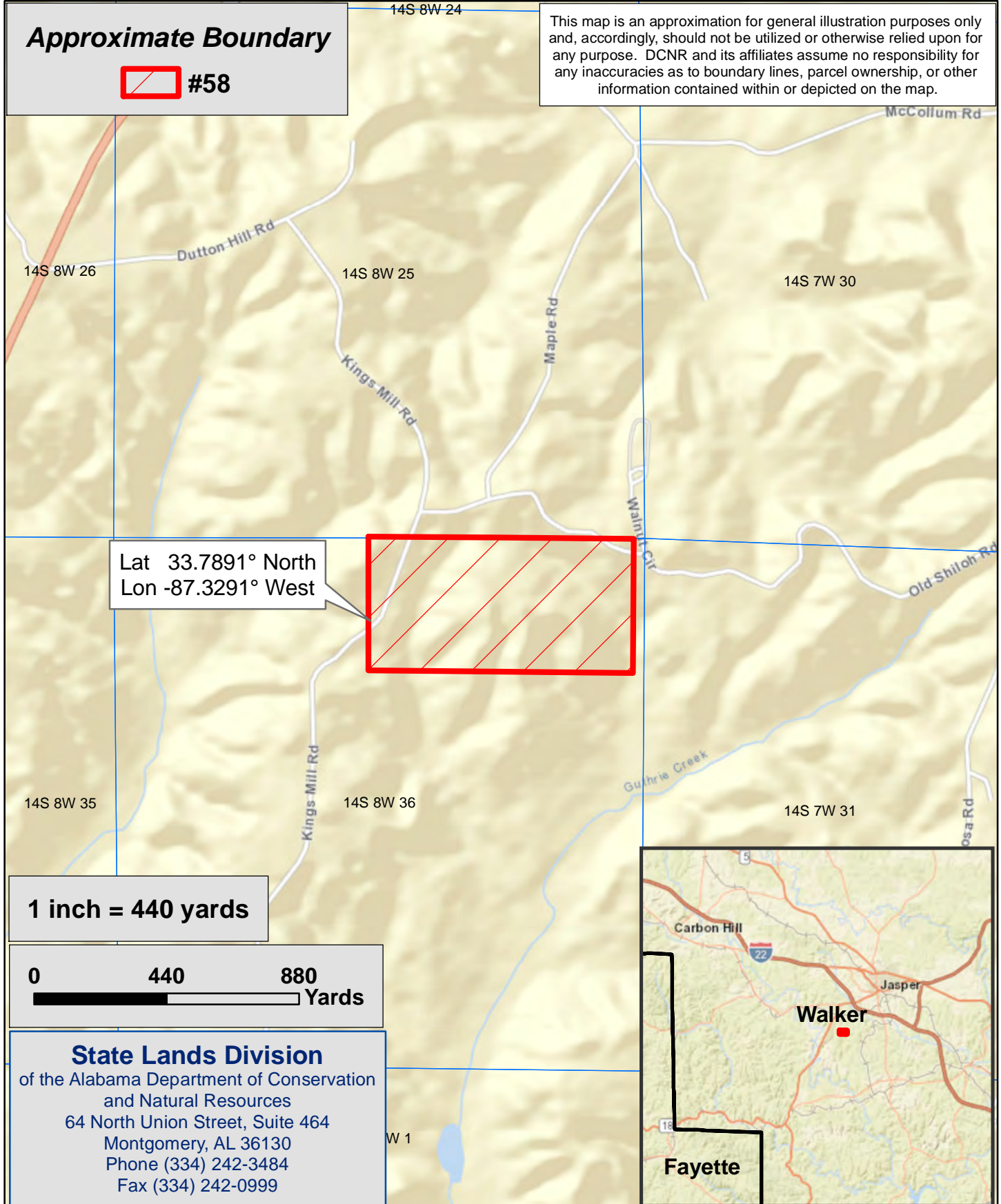


Approximate Boundary



#58

This map is an approximation for general illustration purposes only and, accordingly, should not be utilized or otherwise relied upon for any purpose. DCNR and its affiliates assume no responsibility for any inaccuracies as to boundary lines, parcel ownership, or other information contained within or depicted on the map.



Lat 33.7891° North
Lon -87.3291° West

1 inch = 440 yards

0 440 880
Yards

State Lands Division

of the Alabama Department of Conservation
and Natural Resources
64 North Union Street, Suite 464
Montgomery, AL 36130
Phone (334) 242-3484
Fax (334) 242-0999

State Lands Division - 2025-2030 Hunting Lease Bid Map

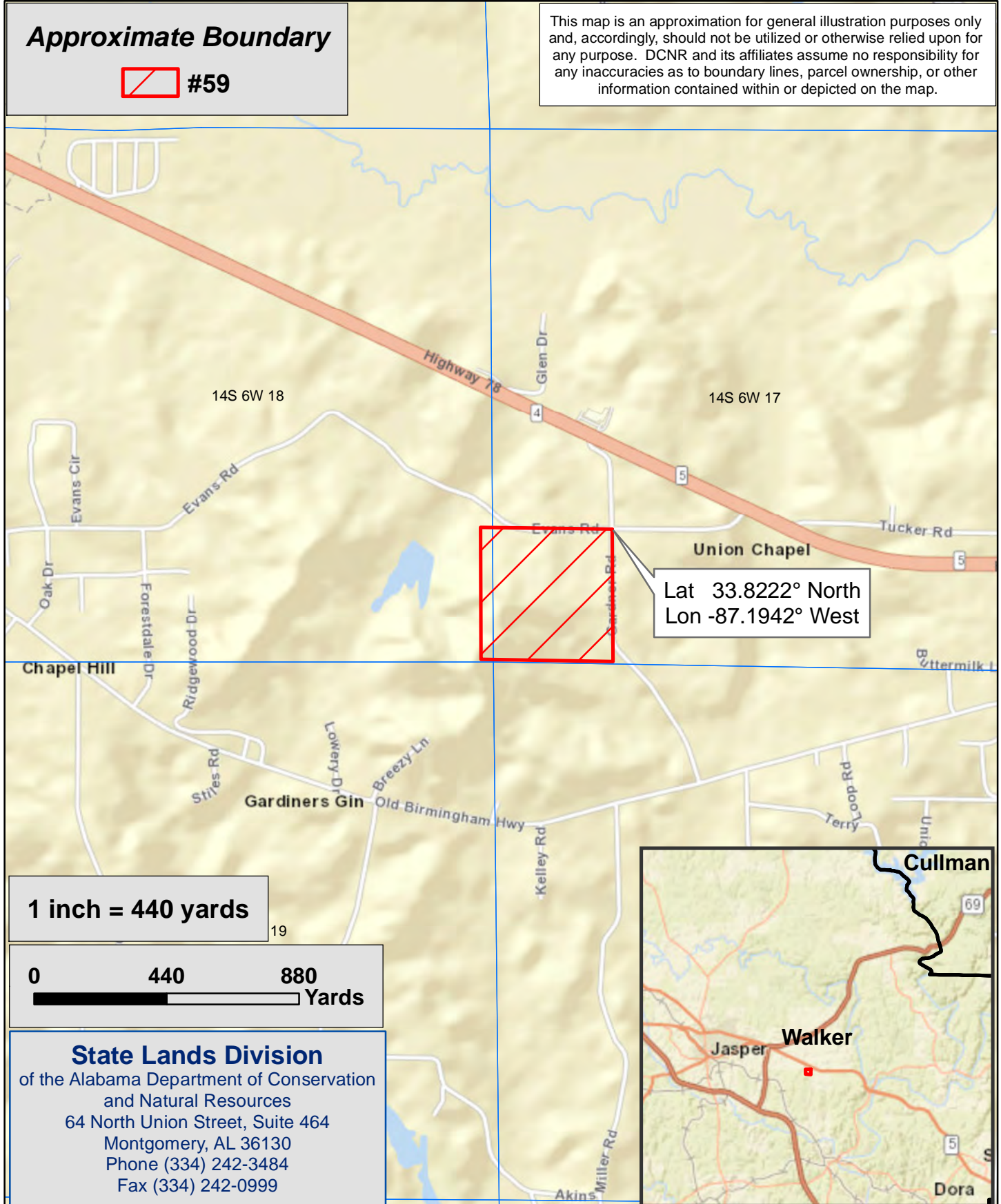
#59 - Walker County Approximately 40 ± Acres



Approximate Boundary



This map is an approximation for general illustration purposes only and, accordingly, should not be utilized or otherwise relied upon for any purpose. DCNR and its affiliates assume no responsibility for any inaccuracies as to boundary lines, parcel ownership, or other information contained within or depicted on the map.



State Lands Division - 2025-2030 Hunting Lease Bid Map

#60 - Walker County

Approximately 40 ± Acres



Approximate Boundary



This map is an approximation for general illustration purposes only and, accordingly, should not be utilized or otherwise relied upon for any purpose. DCNR and its affiliates assume no responsibility for any inaccuracies as to boundary lines, parcel ownership, or other information contained within or depicted on the map.

14S 9W 36

14S 8W 31

14S 8W 32

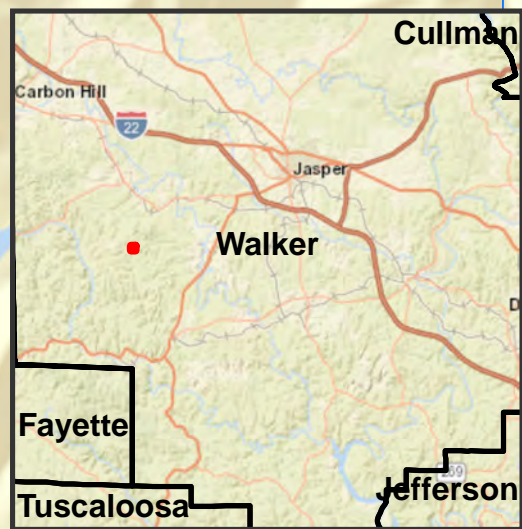
Lat 33.7804° North
Lon -87.4247° West

1 inch = 440 yards

0 440 880
Yards

State Lands Division

of the Alabama Department of Conservation
and Natural Resources
64 North Union Street, Suite 464
Montgomery, AL 36130
Phone (334) 242-3484
Fax (334) 242-0999



State Lands Division - 2025-2030 Hunting Lease Bid Map

#61 - Walker County Approximately 40 ± Acres

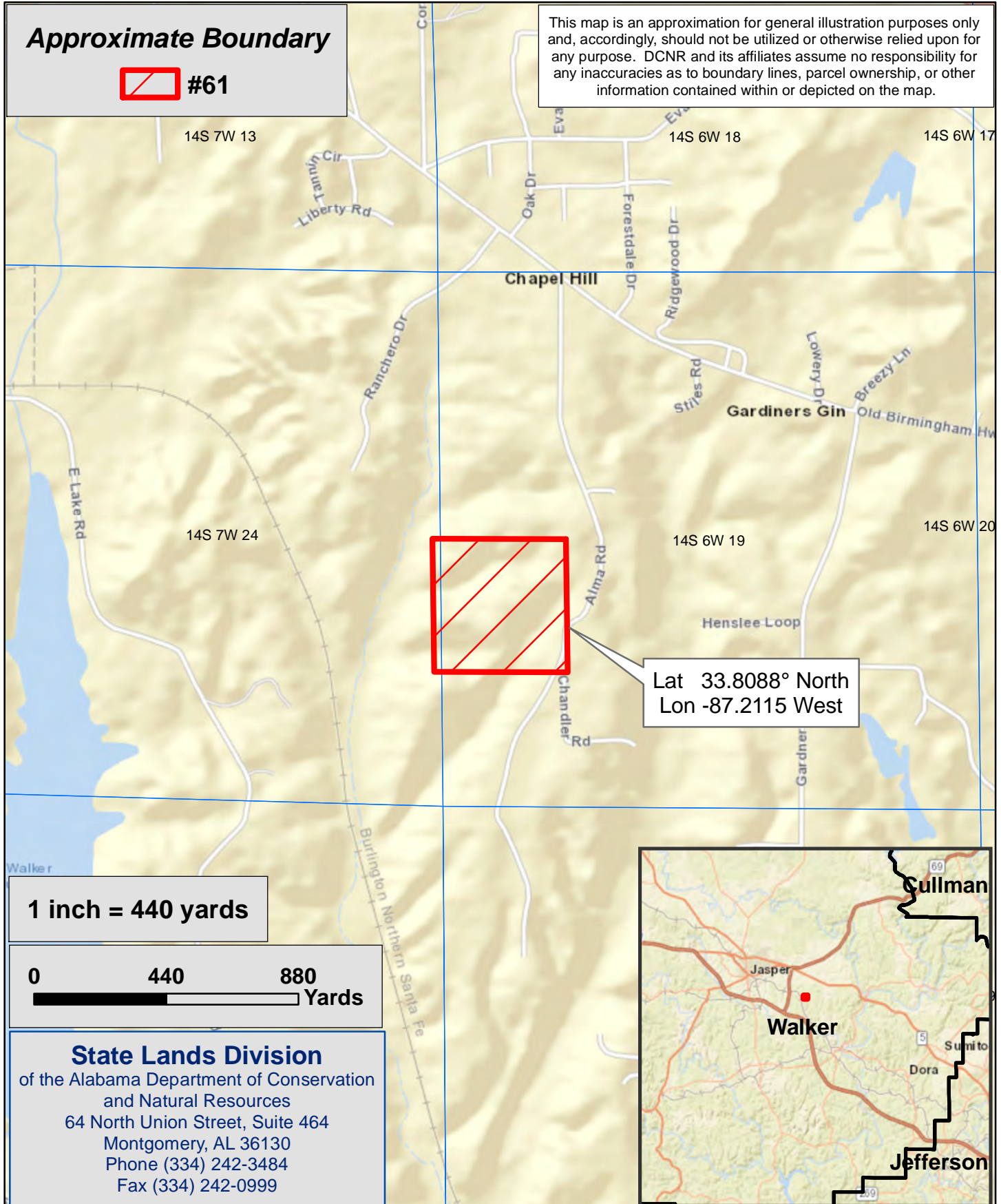


Approximate Boundary



#61

This map is an approximation for general illustration purposes only and, accordingly, should not be utilized or otherwise relied upon for any purpose. DCNR and its affiliates assume no responsibility for any inaccuracies as to boundary lines, parcel ownership, or other information contained within or depicted on the map.



State Lands Division - 2025-2030 Hunting Lease Bid Map

#62 - Walker County Approximately 238 ± Acres



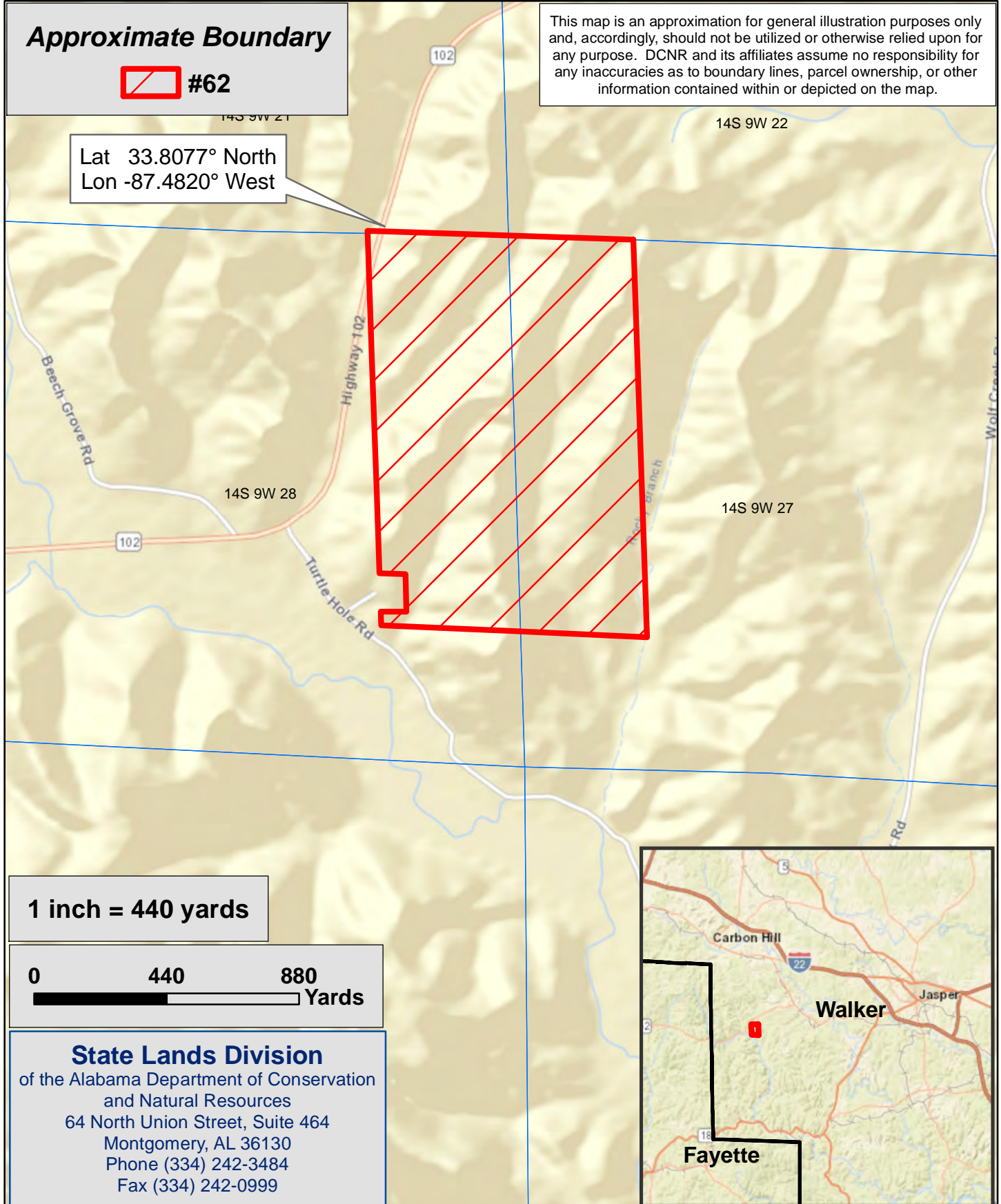
Approximate Boundary



#62

Lat 33.8077° North
Lon -87.4820° West

This map is an approximation for general illustration purposes only and, accordingly, should not be utilized or otherwise relied upon for any purpose. DCNR and its affiliates assume no responsibility for any inaccuracies as to boundary lines, parcel ownership, or other information contained within or depicted on the map.

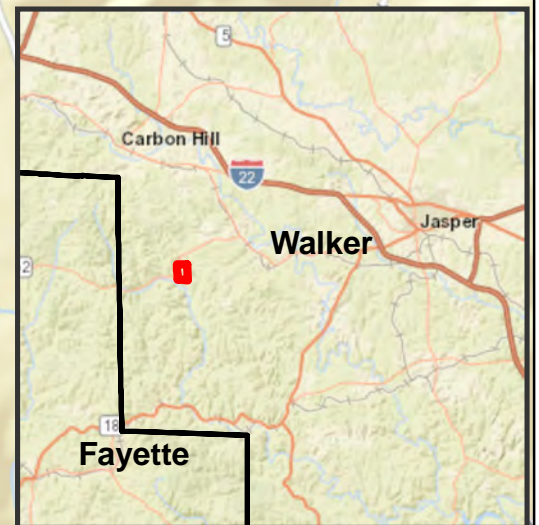


1 inch = 440 yards

0 440 880
Yards

State Lands Division

of the Alabama Department of Conservation
and Natural Resources
64 North Union Street, Suite 464
Montgomery, AL 36130
Phone (334) 242-3484
Fax (334) 242-0999



State Lands Division - 2025-2030 Hunting Lease Bid Map

#63 - Winston County

Approximately 302 ± Acres

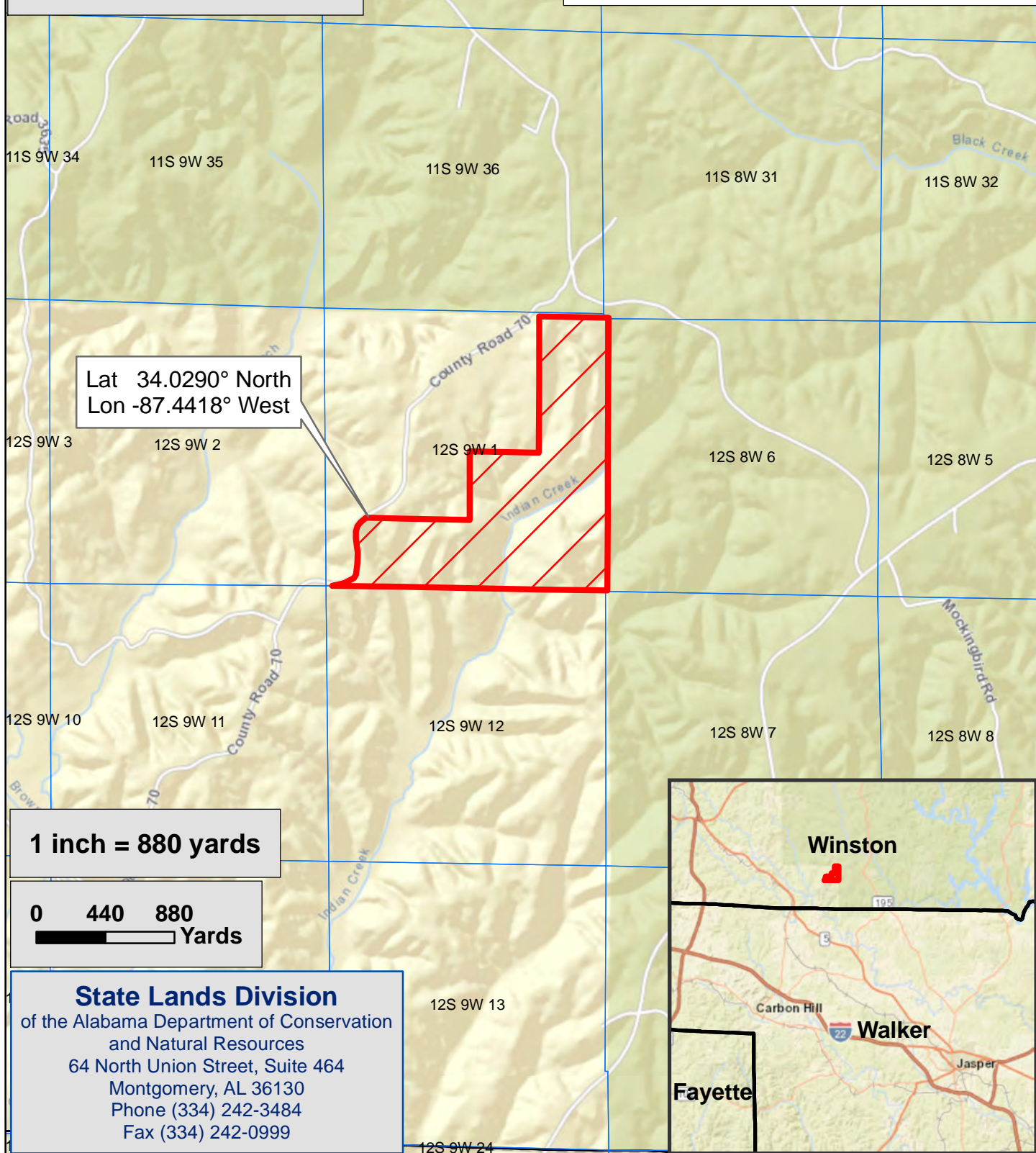


Approximate Boundary



#63

This map is an approximation for general illustration purposes only and, accordingly, should not be utilized or otherwise relied upon for any purpose. DCNR and its affiliates assume no responsibility for any inaccuracies as to boundary lines, parcel ownership, or other information contained within or depicted on the map.



State Lands Division - 2025-2030 Hunting Lease Bid Map

#64 - Winston County Approximately 194 ± Acres

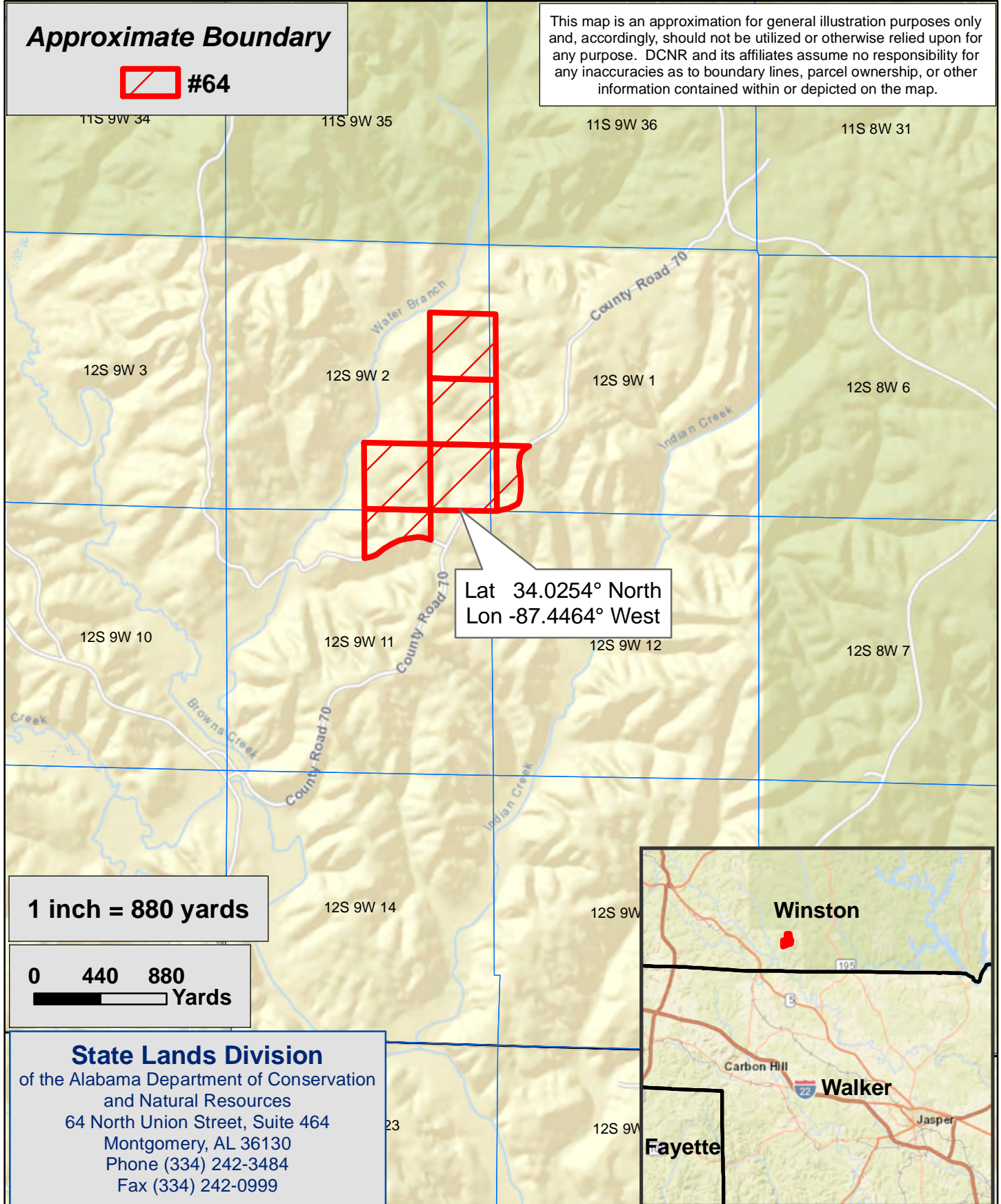


Approximate Boundary



#64

This map is an approximation for general illustration purposes only and, accordingly, should not be utilized or otherwise relied upon for any purpose. DCNR and its affiliates assume no responsibility for any inaccuracies as to boundary lines, parcel ownership, or other information contained within or depicted on the map.



State Lands Division - 2025-2030 Hunting Lease Bid Map

#65 - Winston County Approximately 360 ± Acres

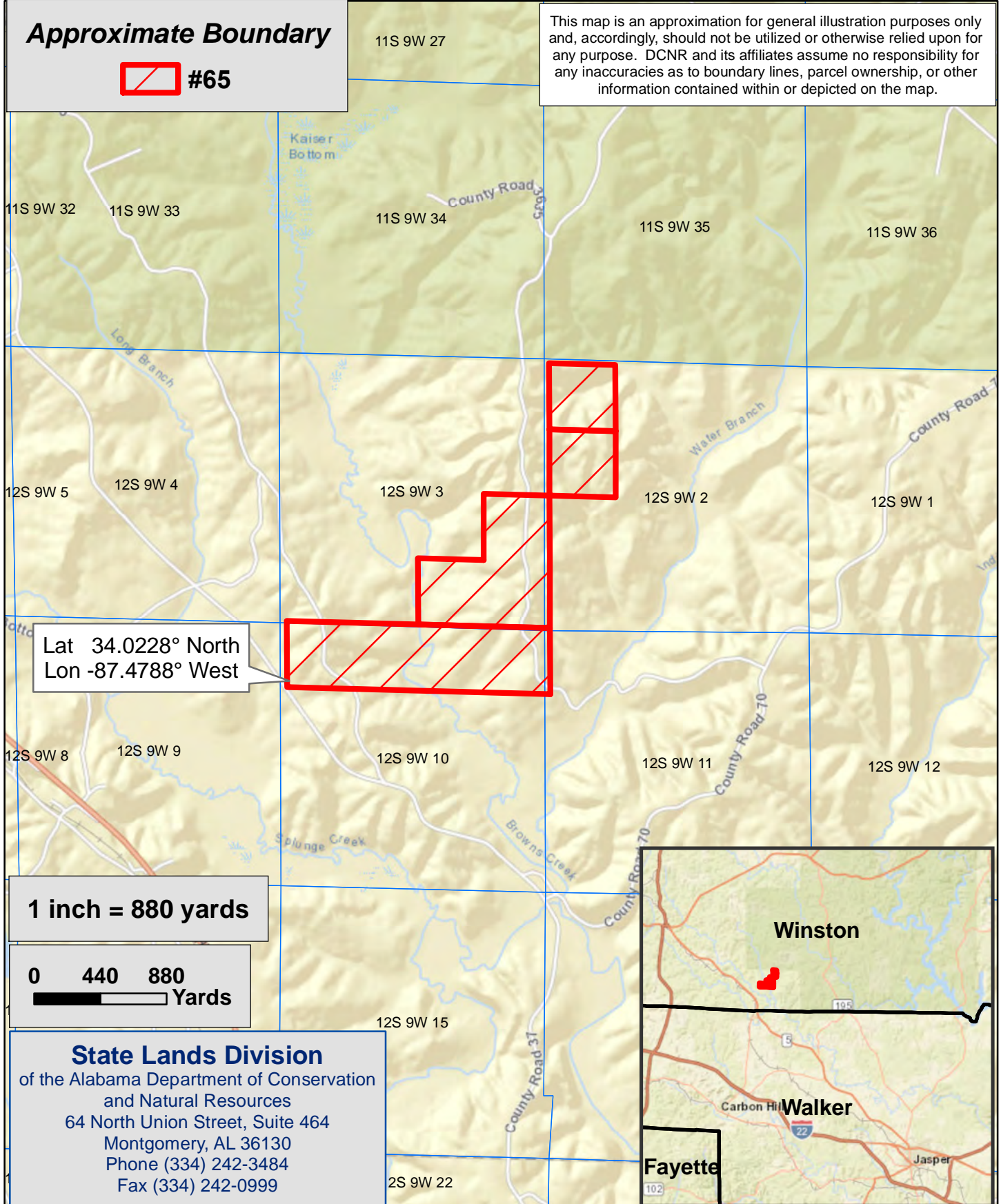


Approximate Boundary



#65

This map is an approximation for general illustration purposes only and, accordingly, should not be utilized or otherwise relied upon for any purpose. DCNR and its affiliates assume no responsibility for any inaccuracies as to boundary lines, parcel ownership, or other information contained within or depicted on the map.



Lat 34.0228° North
Lon -87.4788° West

1 inch = 880 yards

0 440 880
Yards

State Lands Division

of the Alabama Department of Conservation
and Natural Resources
64 North Union Street, Suite 464
Montgomery, AL 36130
Phone (334) 242-3484
Fax (334) 242-0999

State Lands Division - 2025-2030 Hunting Lease Bid Map

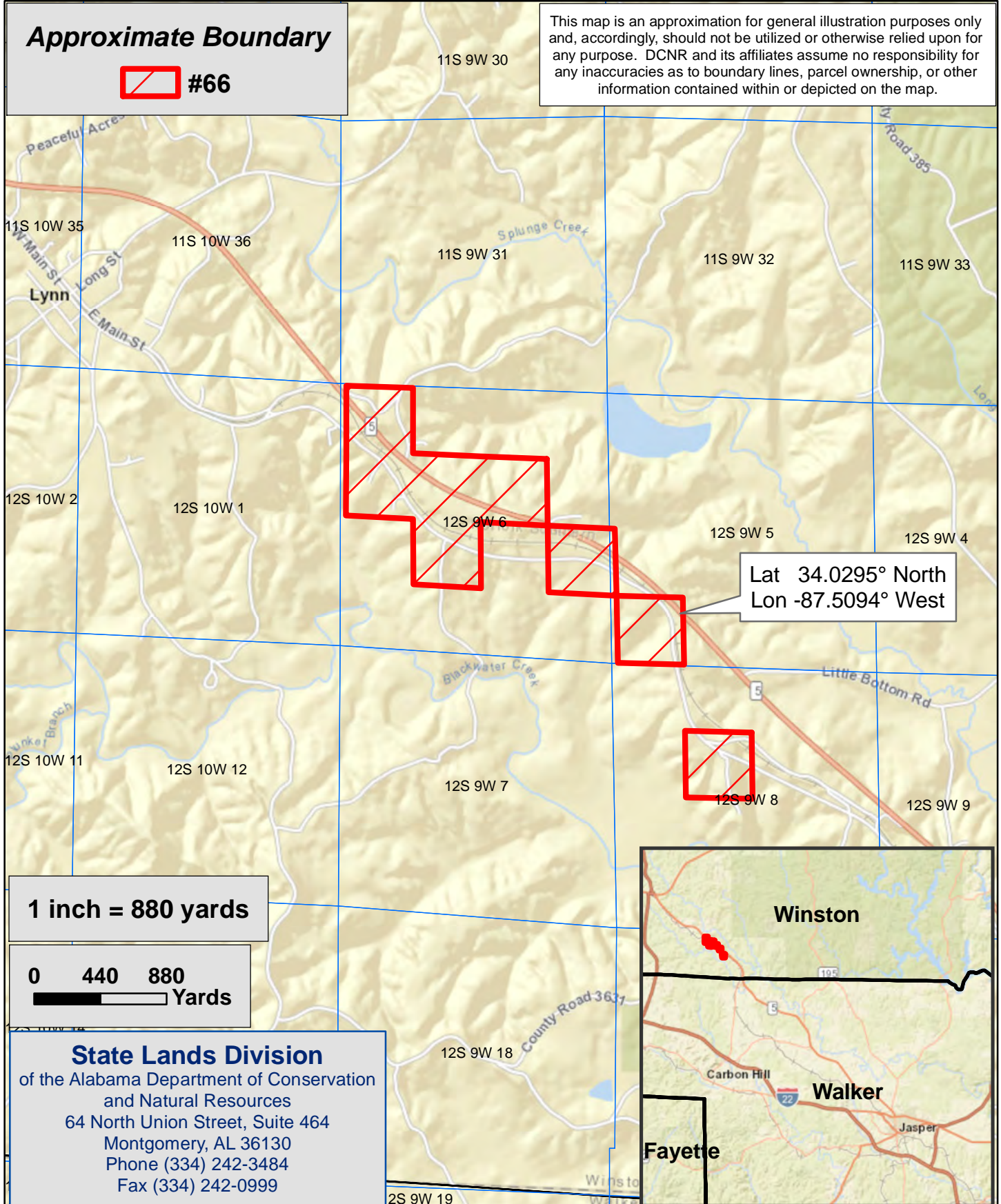
#66 - Winston County Approximately 320 ± Acres



Approximate Boundary



This map is an approximation for general illustration purposes only and, accordingly, should not be utilized or otherwise relied upon for any purpose. DCNR and its affiliates assume no responsibility for any inaccuracies as to boundary lines, parcel ownership, or other information contained within or depicted on the map.



State Lands Division - 2025-2030 Hunting Lease Bid Map

#67 - Winston County Approximately 178 ± Acres

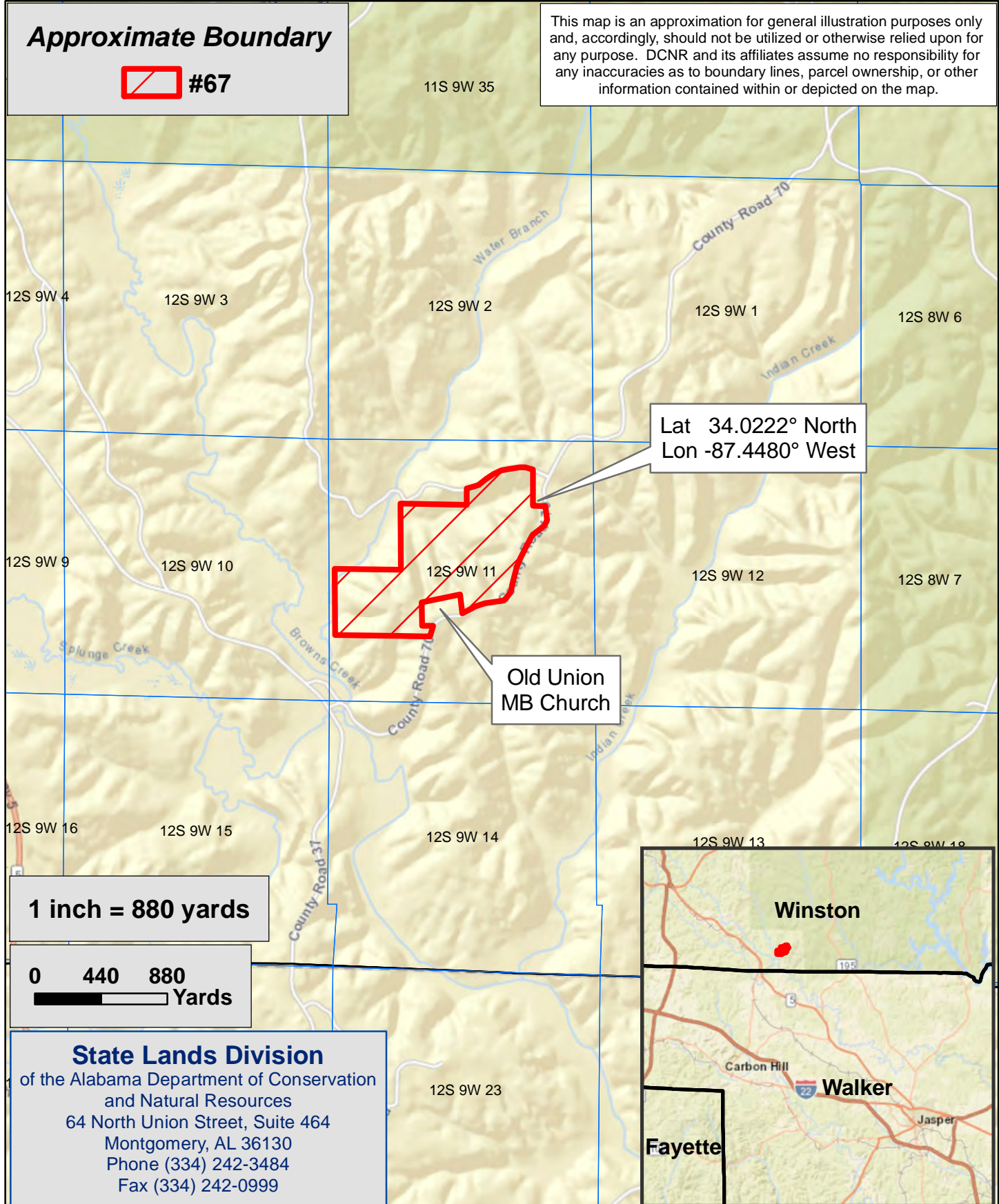


Approximate Boundary



#67

This map is an approximation for general illustration purposes only and, accordingly, should not be utilized or otherwise relied upon for any purpose. DCNR and its affiliates assume no responsibility for any inaccuracies as to boundary lines, parcel ownership, or other information contained within or depicted on the map.



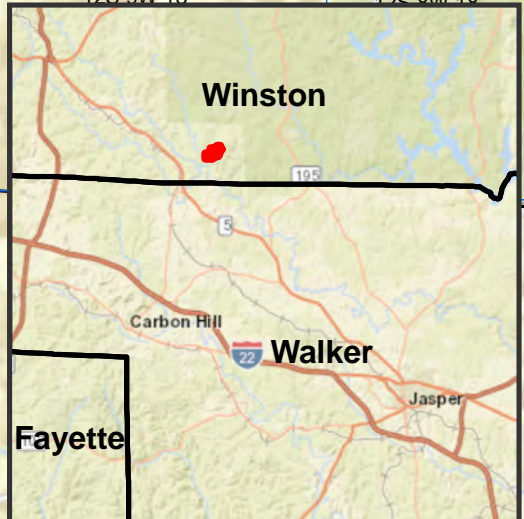
Lat 34.0222° North
Lon -87.4480° West

Old Union
MB Church

1 inch = 880 yards

0 440 880
Yards

State Lands Division
of the Alabama Department of Conservation
and Natural Resources
64 North Union Street, Suite 464
Montgomery, AL 36130
Phone (334) 242-3484
Fax (334) 242-0999



State Lands Division - 2025-2030 Hunting Lease Bid Map

#68 - Winston County

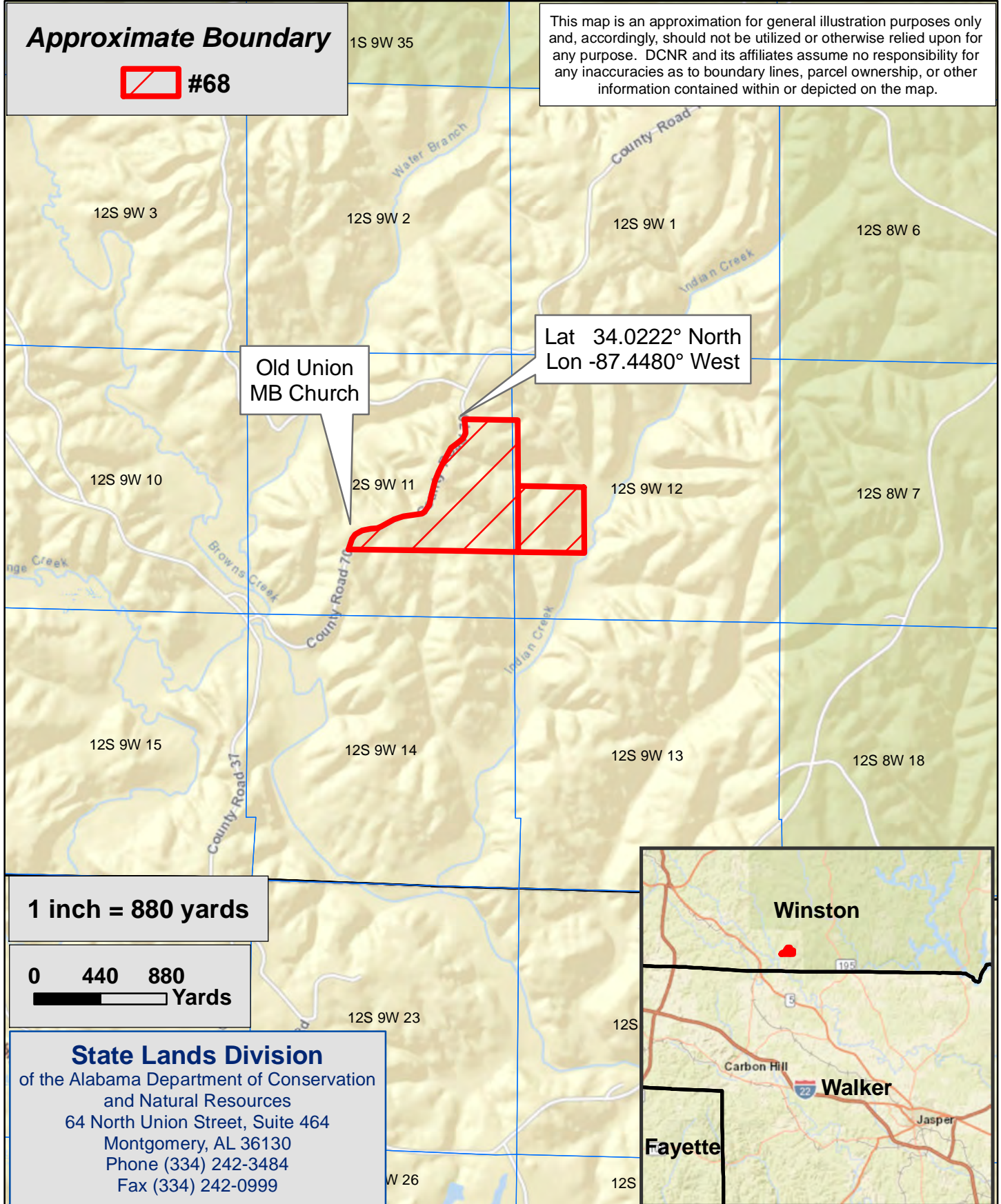
Approximately 153 ± Acres



Approximate Boundary



This map is an approximation for general illustration purposes only and, accordingly, should not be utilized or otherwise relied upon for any purpose. DCNR and its affiliates assume no responsibility for any inaccuracies as to boundary lines, parcel ownership, or other information contained within or depicted on the map.



1 inch = 880 yards

0 440 880
Yards

State Lands Division

of the Alabama Department of Conservation
and Natural Resources
64 North Union Street, Suite 464
Montgomery, AL 36130
Phone (334) 242-3484
Fax (334) 242-0999

State Lands Division - 2025-2030 Hunting Lease Bid Map

#69 - Winston County

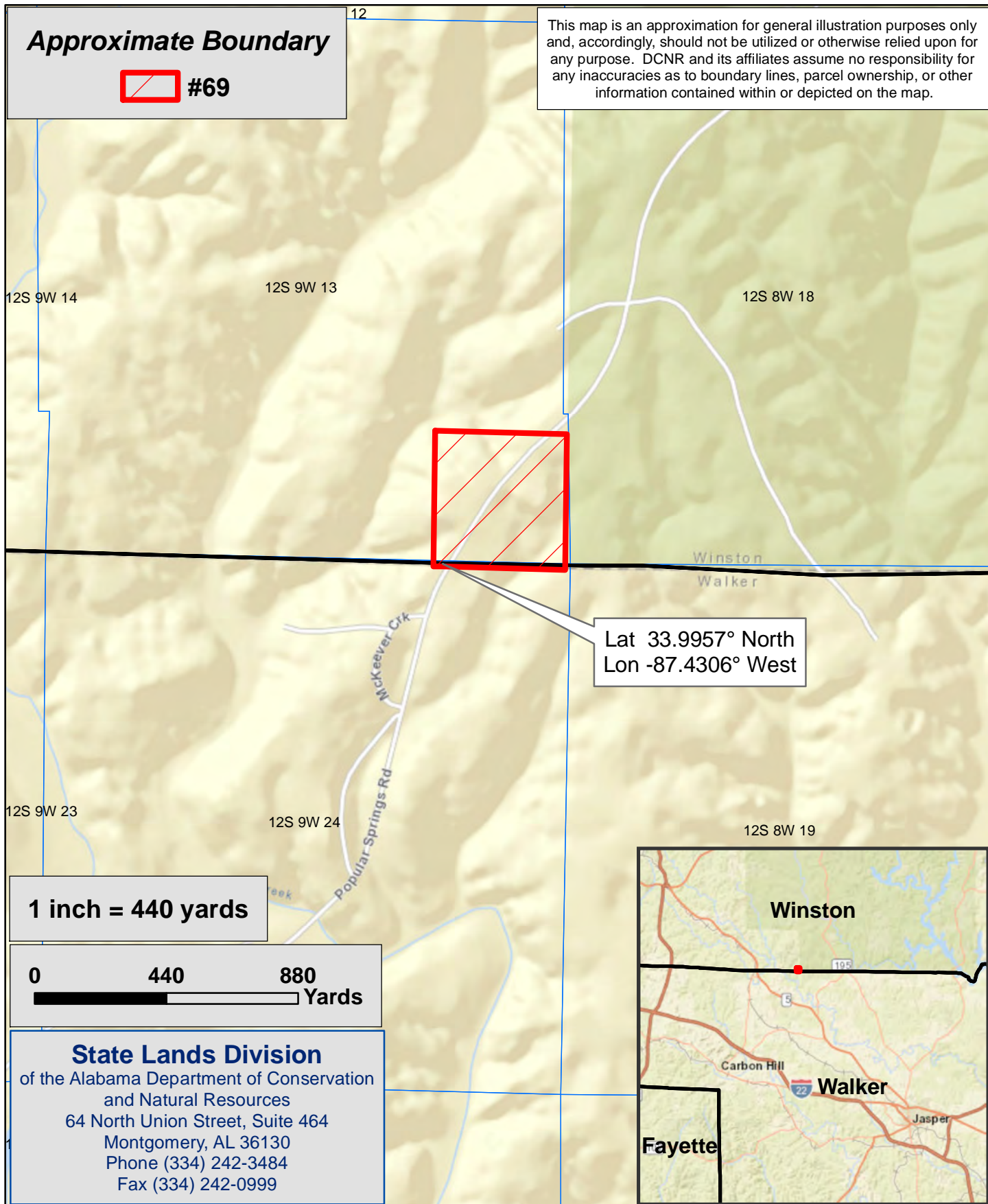
Approximately 40 ± Acres



Approximate Boundary



This map is an approximation for general illustration purposes only and, accordingly, should not be utilized or otherwise relied upon for any purpose. DCNR and its affiliates assume no responsibility for any inaccuracies as to boundary lines, parcel ownership, or other information contained within or depicted on the map.



State Lands Division - 2025-2030 Hunting Lease Bid Map

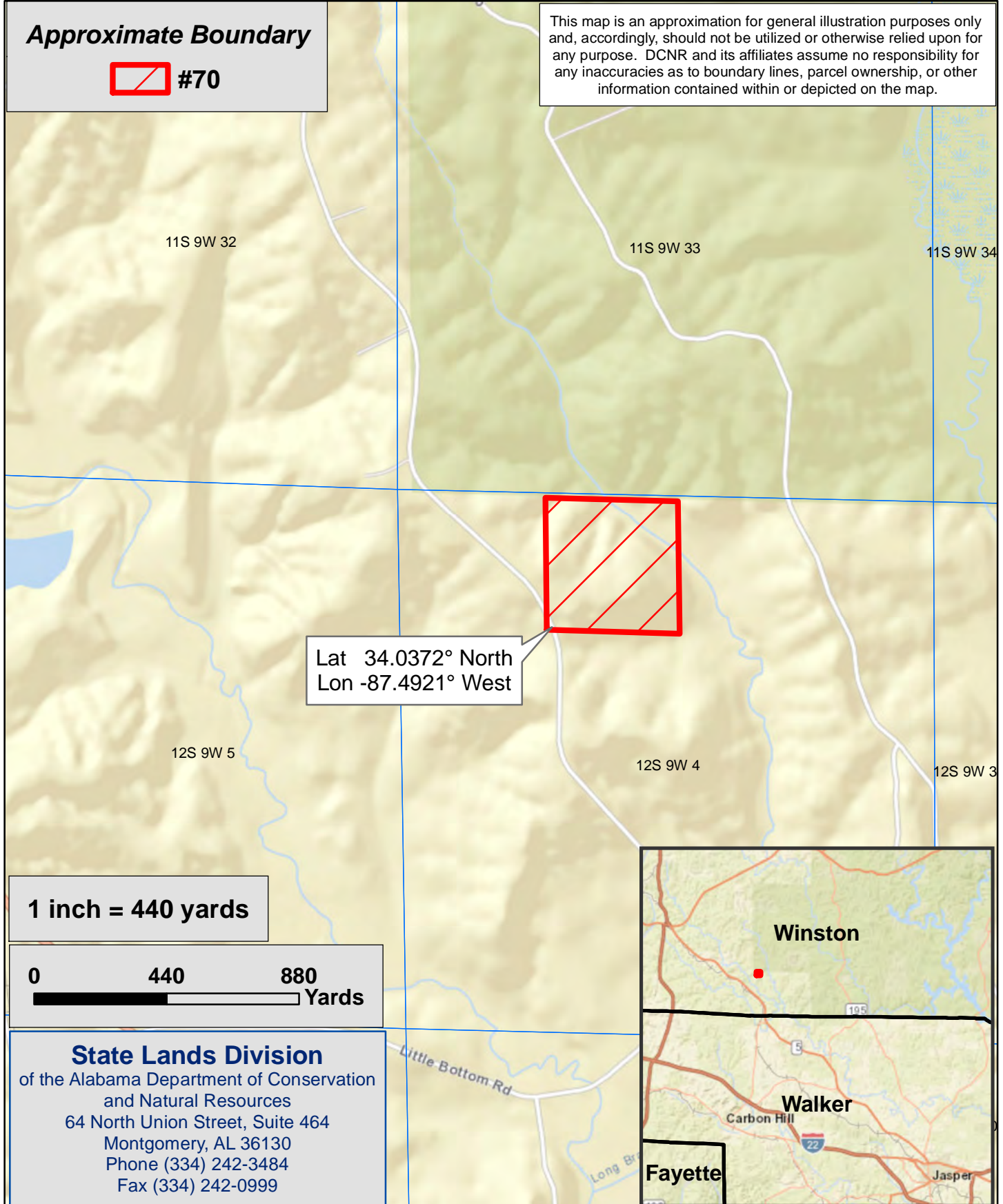
#70 - Winston County Approximately 40 ± Acres



Approximate Boundary



This map is an approximation for general illustration purposes only and, accordingly, should not be utilized or otherwise relied upon for any purpose. DCNR and its affiliates assume no responsibility for any inaccuracies as to boundary lines, parcel ownership, or other information contained within or depicted on the map.



1 inch = 440 yards

0 440 880
Yards

State Lands Division

of the Alabama Department of Conservation
and Natural Resources
64 North Union Street, Suite 464
Montgomery, AL 36130
Phone (334) 242-3484
Fax (334) 242-0999

State Lands Division - 2025-2030 Hunting Lease Bid Map

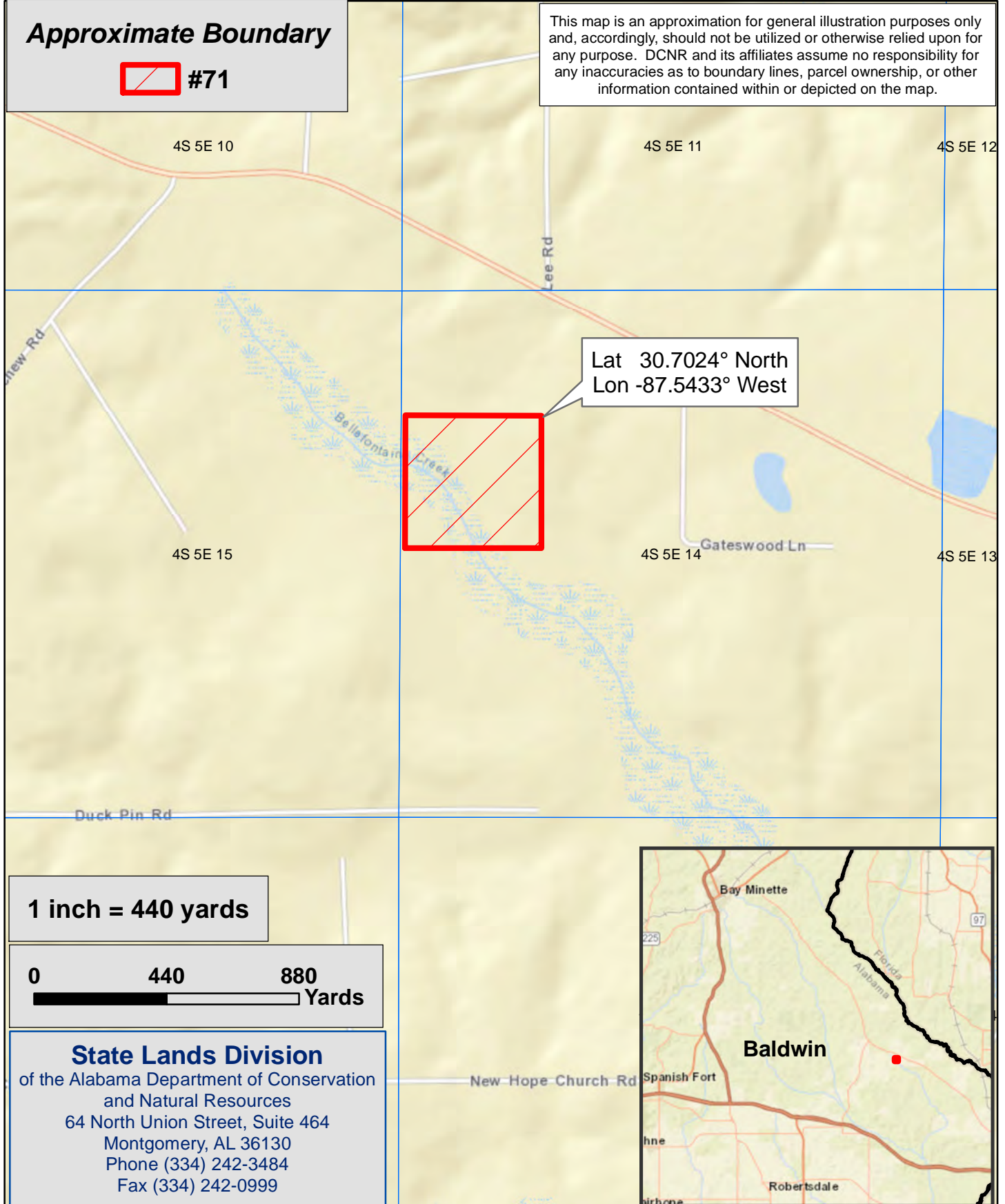
#71 - Baldwin County Approximately 40 ± Acres *NO PUBLIC ACCESS*



Approximate Boundary



This map is an approximation for general illustration purposes only and, accordingly, should not be utilized or otherwise relied upon for any purpose. DCNR and its affiliates assume no responsibility for any inaccuracies as to boundary lines, parcel ownership, or other information contained within or depicted on the map.



1 inch = 440 yards

0 440 880
Yards

State Lands Division

of the Alabama Department of Conservation
and Natural Resources
64 North Union Street, Suite 464
Montgomery, AL 36130
Phone (334) 242-3484
Fax (334) 242-0999

State Lands Division - 2025-2030 Hunting Lease Bid Map

#72 - Baldwin County Approximately 40 ± Acres *NO PUBLIC ACCESS*



Approximate Boundary



#72

This map is an approximation for general illustration purposes only and, accordingly, should not be utilized or otherwise relied upon for any purpose. DCNR and its affiliates assume no responsibility for any inaccuracies as to boundary lines, parcel ownership, or other information contained within or depicted on the map.

4S 5E 27

4S 5E 26

4S 5E 25

Lat 30.6622° North
Lon -87.5478° West

4S 5E 34

4S 5E 35

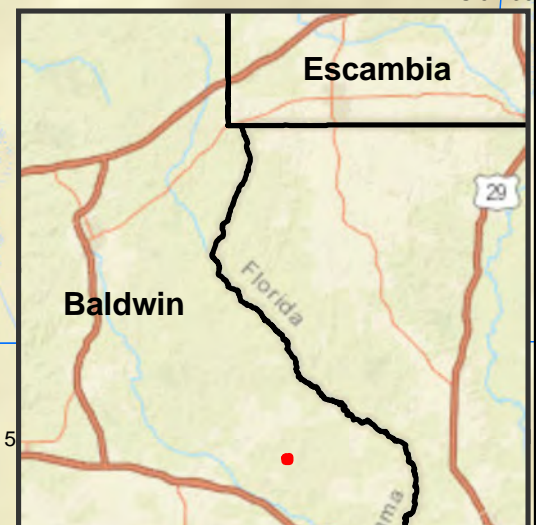
4S 5E 36

1 inch = 347 yards

0 440 880 Yards

State Lands Division

of the Alabama Department of Conservation
and Natural Resources
64 North Union Street, Suite 464
Montgomery, AL 36130
Phone (334) 242-3484
Fax (334) 242-0999



State Lands Division - 2025-2030 Hunting Lease Bid Map

#73 - Baldwin County Approximately 80 ± Acres *NO PUBLIC ACCESS*



Approximate Boundary



#73

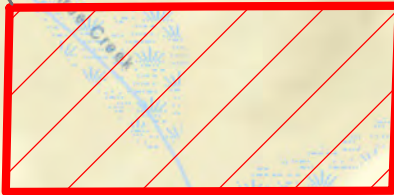
This map is an approximation for general illustration purposes only and, accordingly, should not be utilized or otherwise relied upon for any purpose. DCNR and its affiliates assume no responsibility for any inaccuracies as to boundary lines, parcel ownership, or other information contained within or depicted on the map.

4S 5E 34

4S 5E 35

4S 5E 36

Lat 30.6518° North
Lon -87.5436° West



5S 5E 3

5S 5E 2

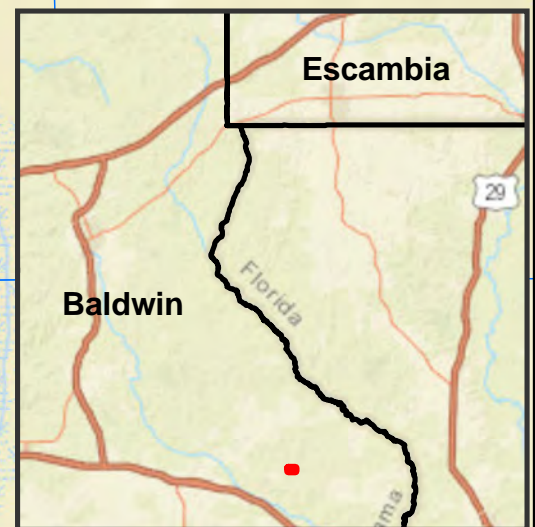
5S 5E 1

1 inch = 440 yards

0 440 880
Yards

State Lands Division

of the Alabama Department of Conservation
and Natural Resources
64 North Union Street, Suite 464
Montgomery, AL 36130
Phone (334) 242-3484
Fax (334) 242-0999



State Lands Division - 2025-2030 Hunting Lease Bid Map

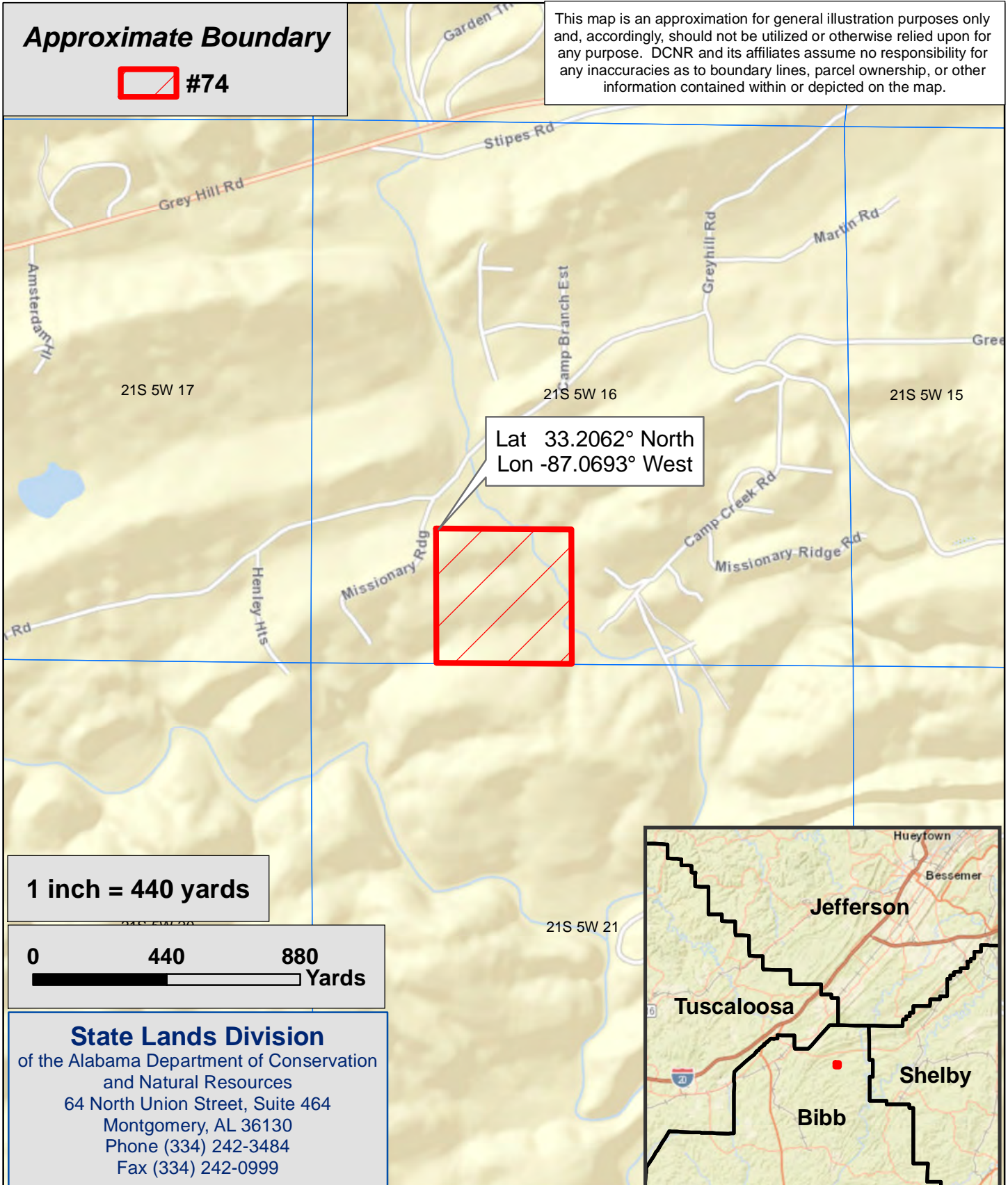
#74 - Bibb County
Approximately 40 ± Acres
NO PUBLIC ACCESS
BOW HUNTING ONLY!



Approximate Boundary



This map is an approximation for general illustration purposes only and, accordingly, should not be utilized or otherwise relied upon for any purpose. DCNR and its affiliates assume no responsibility for any inaccuracies as to boundary lines, parcel ownership, or other information contained within or depicted on the map.



1 inch = 440 yards

0 440 880
Yards

State Lands Division

of the Alabama Department of Conservation
and Natural Resources
64 North Union Street, Suite 464
Montgomery, AL 36130
Phone (334) 242-3484
Fax (334) 242-0999

State Lands Division - 2025-2030 Hunting Lease Bid Map

#75 - Bibb County
Approximately 340 ± Acres
NO PUBLIC ACCESS

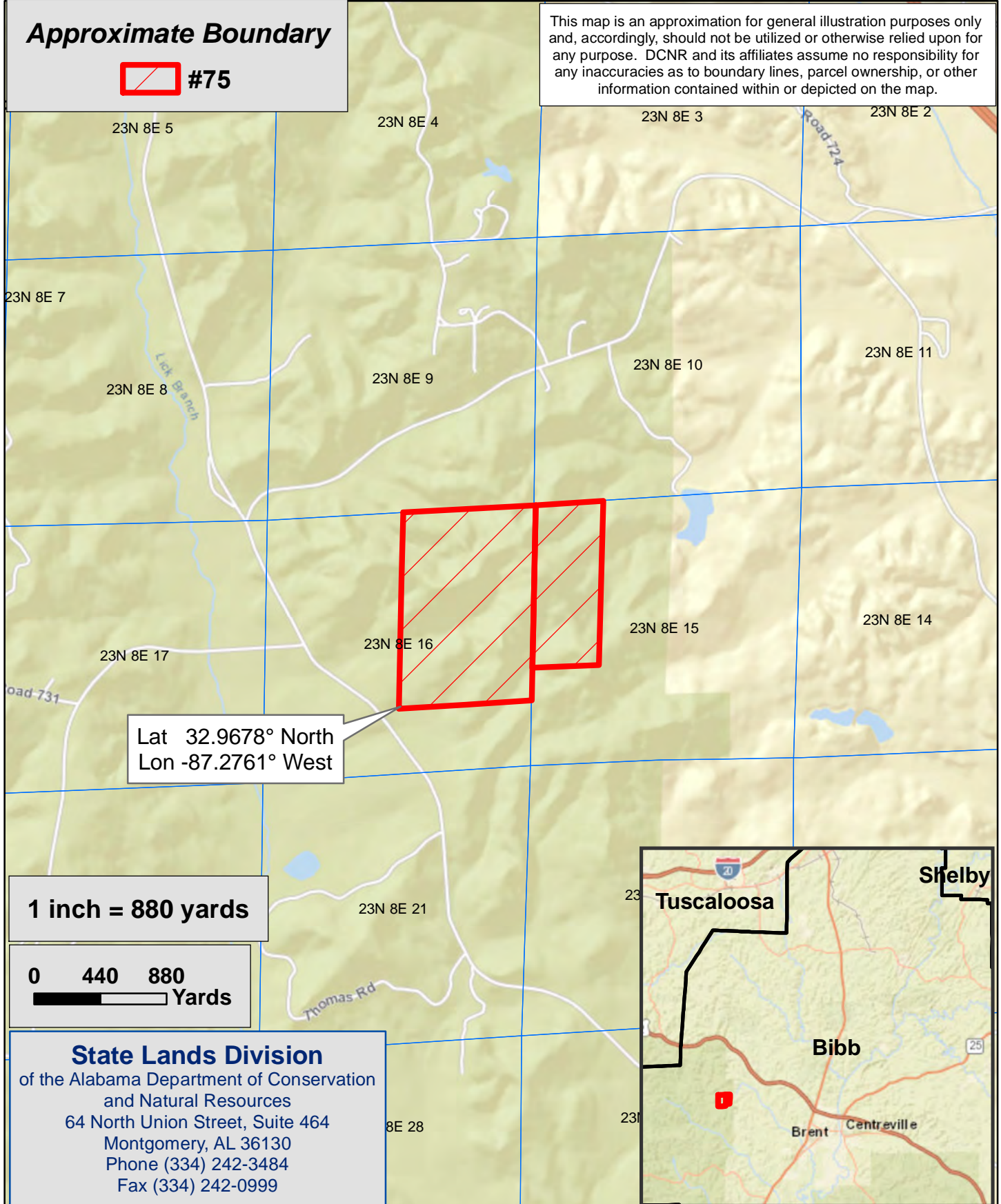


Approximate Boundary



#75

This map is an approximation for general illustration purposes only and, accordingly, should not be utilized or otherwise relied upon for any purpose. DCNR and its affiliates assume no responsibility for any inaccuracies as to boundary lines, parcel ownership, or other information contained within or depicted on the map.



State Lands Division - 2025-2030 Hunting Lease Bid Map

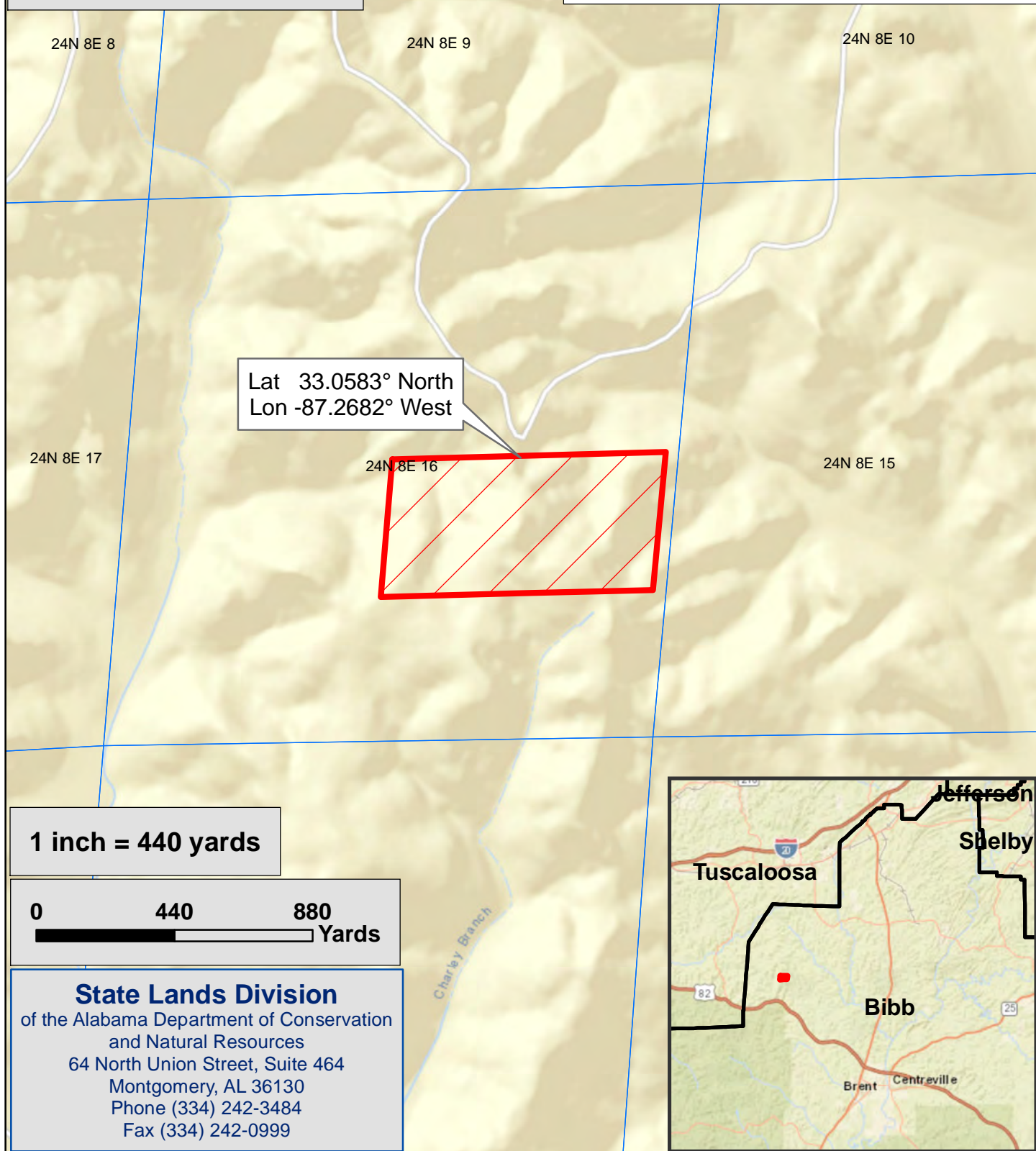
#76 - Bibb County
Approximately 80 ± Acres
NO PUBLIC ACCESS



Approximate Boundary



This map is an approximation for general illustration purposes only and, accordingly, should not be utilized or otherwise relied upon for any purpose. DCNR and its affiliates assume no responsibility for any inaccuracies as to boundary lines, parcel ownership, or other information contained within or depicted on the map.



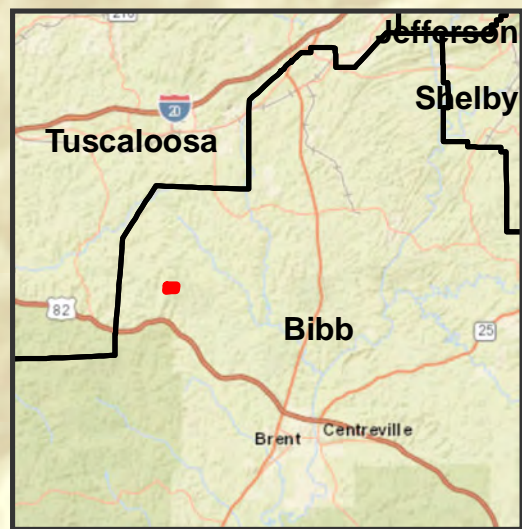
Lat 33.0583° North
Lon -87.2682° West

1 inch = 440 yards

0 440 880
Yards

State Lands Division

of the Alabama Department of Conservation
and Natural Resources
64 North Union Street, Suite 464
Montgomery, AL 36130
Phone (334) 242-3484
Fax (334) 242-0999



State Lands Division - 2025-2030 Hunting Lease Bid Map

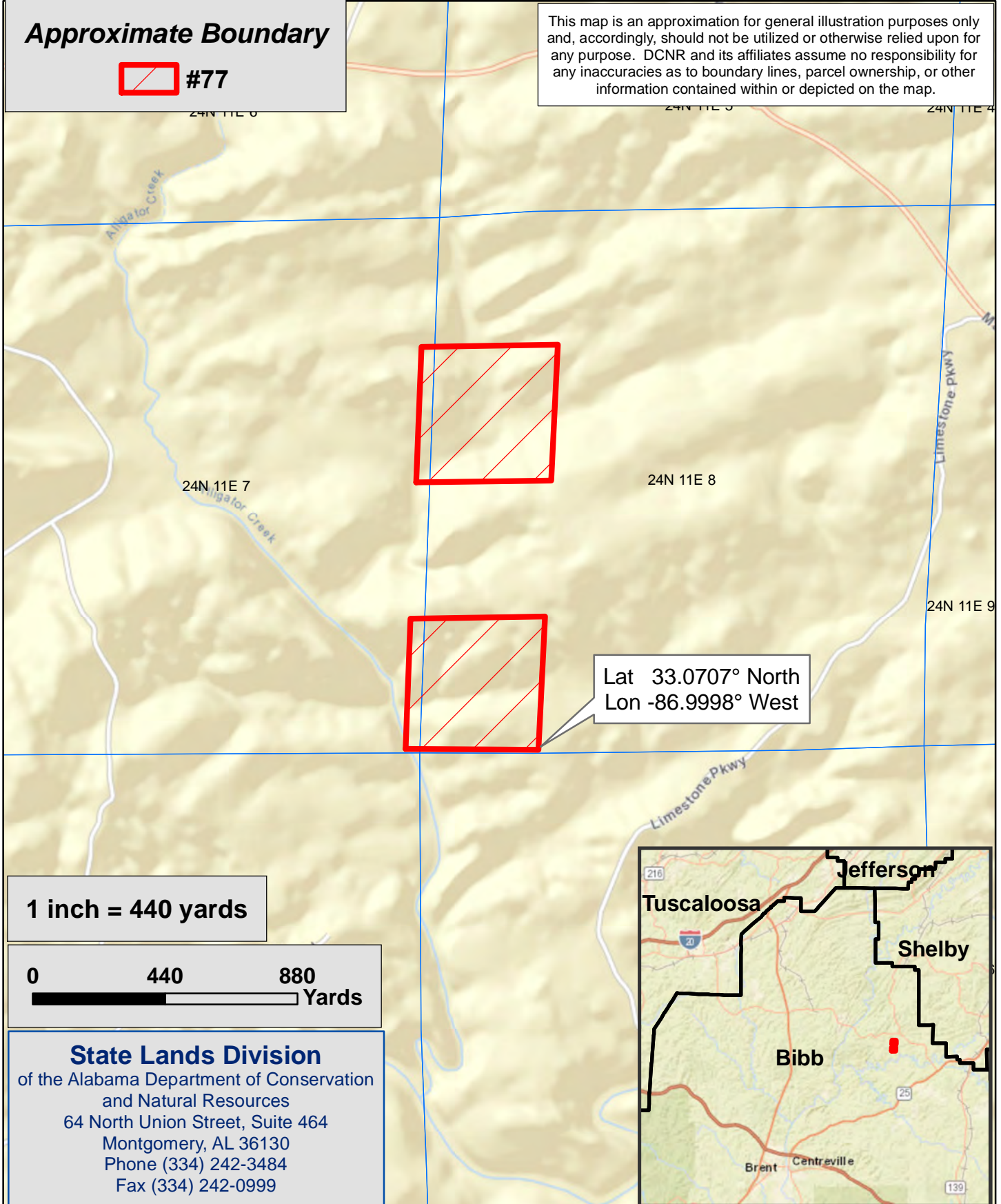
#77 - Bibb County
Approximately 80 ± Acres
NO PUBLIC ACCESS



Approximate Boundary



This map is an approximation for general illustration purposes only and, accordingly, should not be utilized or otherwise relied upon for any purpose. DCNR and its affiliates assume no responsibility for any inaccuracies as to boundary lines, parcel ownership, or other information contained within or depicted on the map.



1 inch = 440 yards

0 440 880
Yards

State Lands Division

of the Alabama Department of Conservation
and Natural Resources
64 North Union Street, Suite 464
Montgomery, AL 36130
Phone (334) 242-3484
Fax (334) 242-0999

State Lands Division - 2025-2030 Hunting Lease Bid Map

#78 - Choctaw County
Approximately 160 ± Acres
NO PUBLIC ACCESS

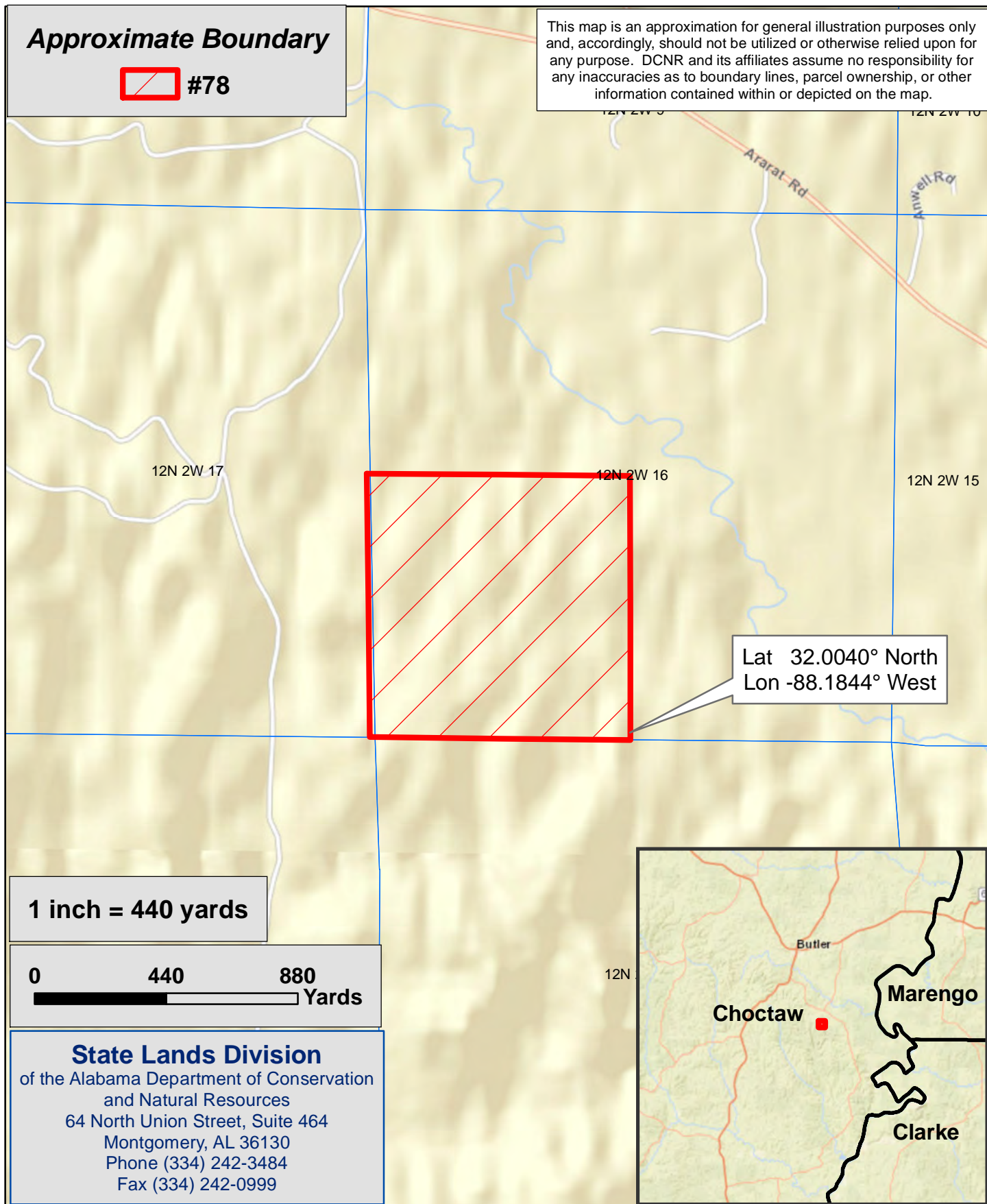


Approximate Boundary



#78

This map is an approximation for general illustration purposes only and, accordingly, should not be utilized or otherwise relied upon for any purpose. DCNR and its affiliates assume no responsibility for any inaccuracies as to boundary lines, parcel ownership, or other information contained within or depicted on the map.

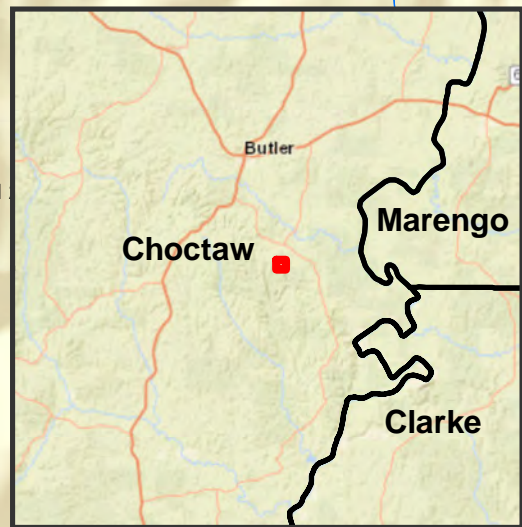


1 inch = 440 yards

0 440 880
Yards

State Lands Division

of the Alabama Department of Conservation
and Natural Resources
64 North Union Street, Suite 464
Montgomery, AL 36130
Phone (334) 242-3484
Fax (334) 242-0999



State Lands Division - 2025-2030 Hunting Lease Bid Map

#79 - Clay County

Approximately 160 ± Acres

NO PUBLIC ACCESS

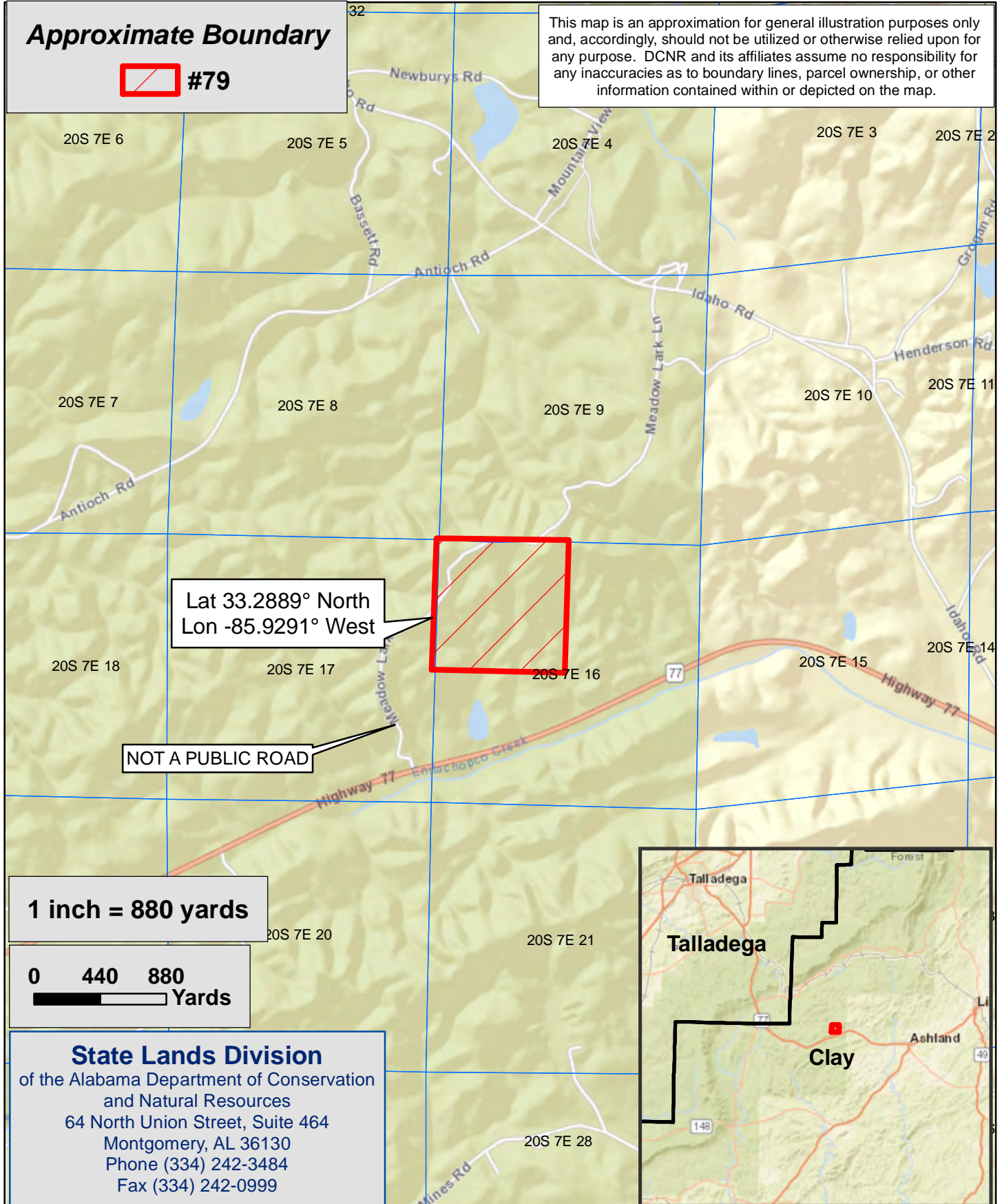


Approximate Boundary



#79

This map is an approximation for general illustration purposes only and, accordingly, should not be utilized or otherwise relied upon for any purpose. DCNR and its affiliates assume no responsibility for any inaccuracies as to boundary lines, parcel ownership, or other information contained within or depicted on the map.



Lat 33.2889° North
Lon -85.9291° West

NOT A PUBLIC ROAD

1 inch = 880 yards

0 440 880
Yards

State Lands Division

of the Alabama Department of Conservation
and Natural Resources
64 North Union Street, Suite 464
Montgomery, AL 36130
Phone (334) 242-3484
Fax (334) 242-0999

State Lands Division - 2025-2030 Hunting Lease Bid Map

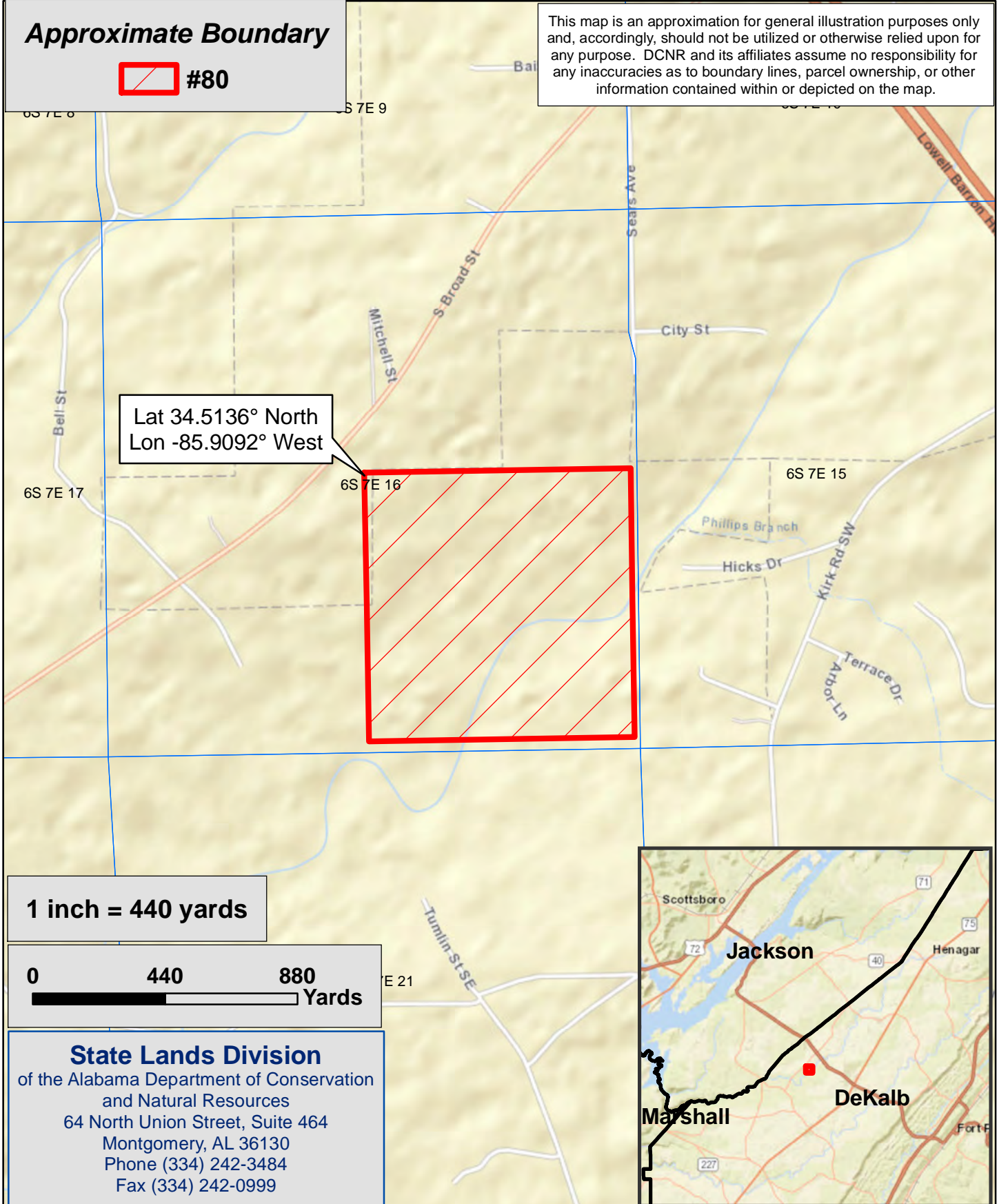
#80 - Dekalb County
Approximately 160 ± Acres
NO PUBLIC ACCESS



Approximate Boundary



This map is an approximation for general illustration purposes only and, accordingly, should not be utilized or otherwise relied upon for any purpose. DCNR and its affiliates assume no responsibility for any inaccuracies as to boundary lines, parcel ownership, or other information contained within or depicted on the map.



1 inch = 440 yards

0 440 880
Yards

State Lands Division

of the Alabama Department of Conservation
and Natural Resources
64 North Union Street, Suite 464
Montgomery, AL 36130
Phone (334) 242-3484
Fax (334) 242-0999

State Lands Division - 2025-2030 Hunting Lease Bid Map

#81 - Dekalb County
Approximately 80 ± Acres
NO PUBLIC ACCESS



Approximate Boundary



9S 7E 16

9S 7E 15

9S 7E 14

9S 7E 21

9S 7E 22

9S 7E 23

Lat 34.2365° North
Lon -85.8923° West

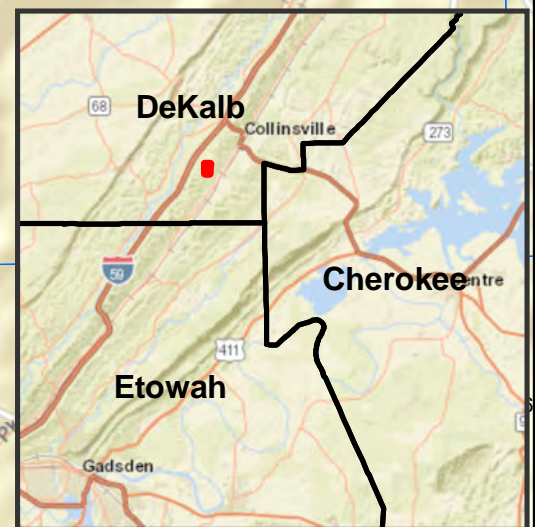
1 inch = 440 yards

0 440 880
Yards

State Lands Division

of the Alabama Department of Conservation
and Natural Resources
64 North Union Street, Suite 464
Montgomery, AL 36130
Phone (334) 242-3484
Fax (334) 242-0999

This map is an approximation for general illustration purposes only and, accordingly, should not be utilized or otherwise relied upon for any purpose. DCNR and its affiliates assume no responsibility for any inaccuracies as to boundary lines, parcel ownership, or other information contained within or depicted on the map.



State Lands Division - 2025-2030 Hunting Lease Bid Map

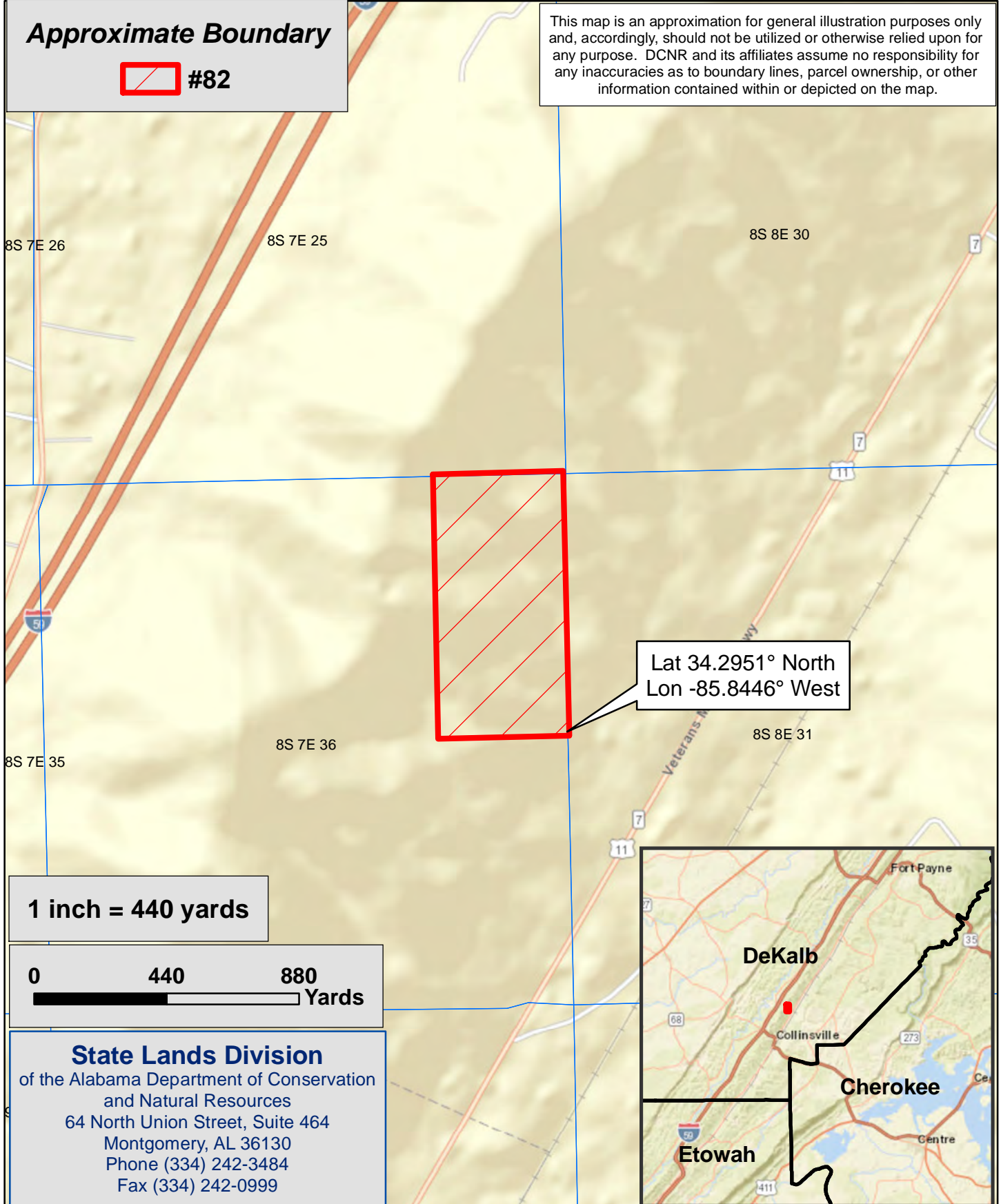
#82 - DeKalb County
Approximately 80 ± Acres
NO PUBLIC ACCESS



Approximate Boundary



This map is an approximation for general illustration purposes only and, accordingly, should not be utilized or otherwise relied upon for any purpose. DCNR and its affiliates assume no responsibility for any inaccuracies as to boundary lines, parcel ownership, or other information contained within or depicted on the map.

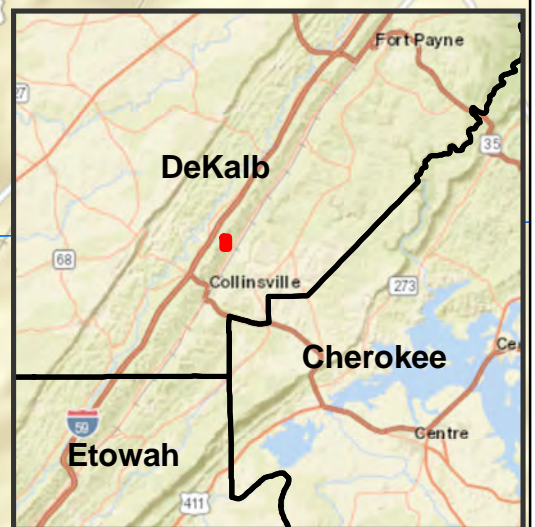


1 inch = 440 yards

0 440 880
Yards

State Lands Division

of the Alabama Department of Conservation
and Natural Resources
64 North Union Street, Suite 464
Montgomery, AL 36130
Phone (334) 242-3484
Fax (334) 242-0999



State Lands Division - 2025-2030 Hunting Lease Bid Map

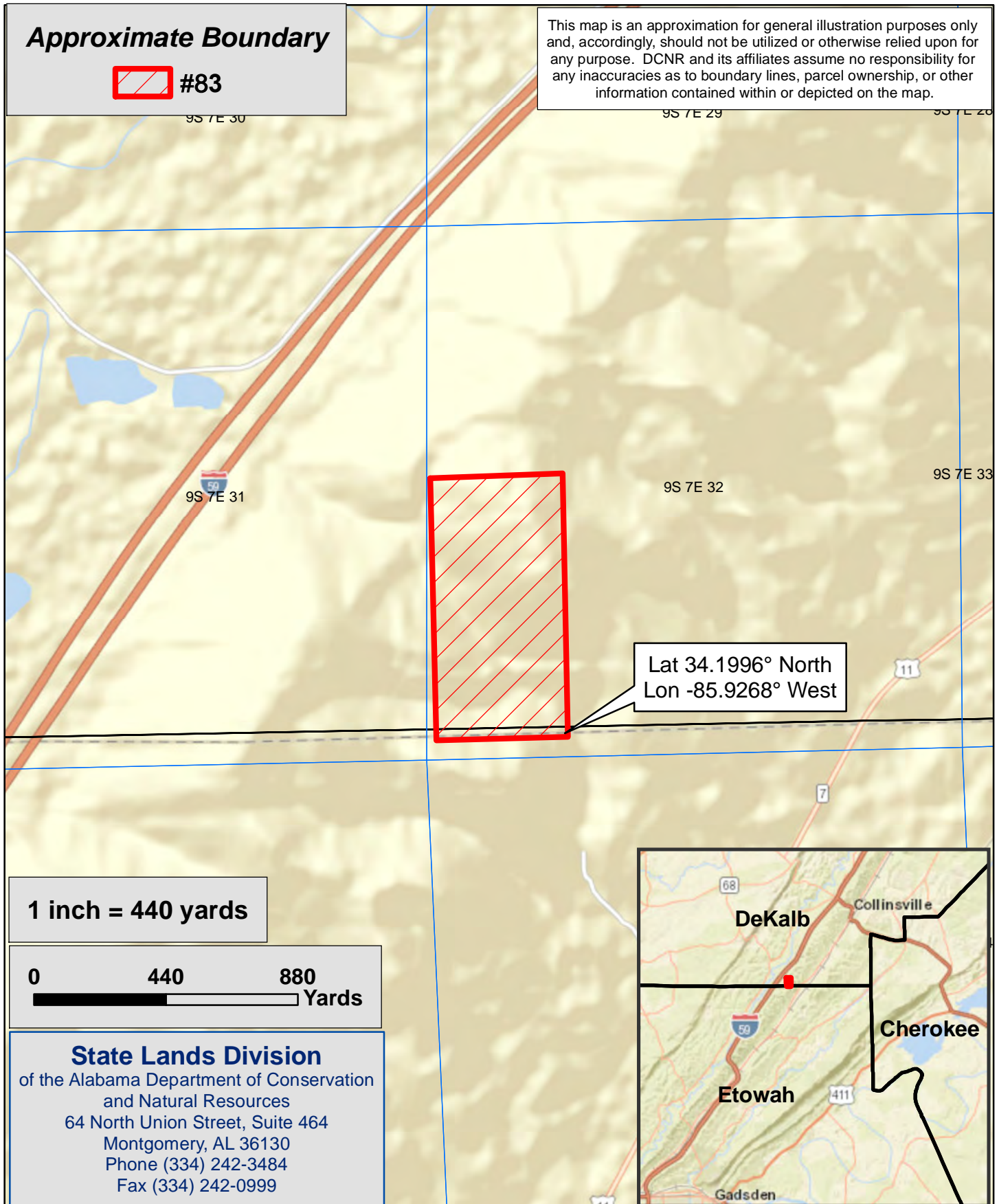
#83 - Dekalb County
Approximately 80 ± Acres
NO PUBLIC ACCESS



Approximate Boundary

 **#83**

This map is an approximation for general illustration purposes only and, accordingly, should not be utilized or otherwise relied upon for any purpose. DCNR and its affiliates assume no responsibility for any inaccuracies as to boundary lines, parcel ownership, or other information contained within or depicted on the map.



State Lands Division - 2025-2030 Hunting Lease Bid Map

#84 - Etowah County Approximately 120 ± Acres *NO PUBLIC ACCESS*



Approximate Boundary

10S 6E 2



#84

10S 6E 1

This map is an approximation for general illustration purposes only and, accordingly, should not be utilized or otherwise relied upon for any purpose. DCNR and its affiliates assume no responsibility for any inaccuracies as to boundary lines, parcel ownership, or other information contained within or depicted on the map.

10S 6E 11

10S 6E 12

10S 7E 7

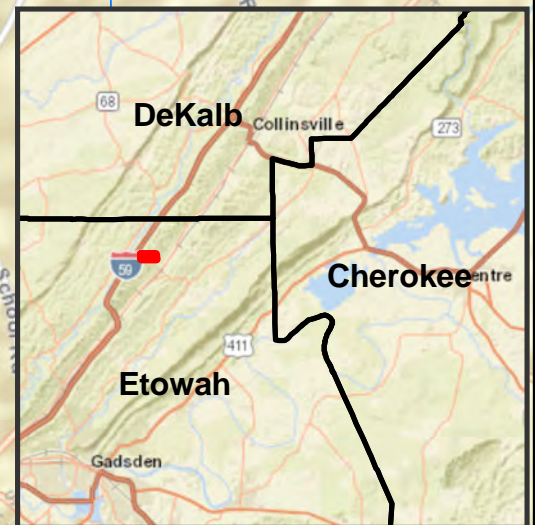
Lat 34.1702° North
Lon -85.9476° West

1 inch = 440 yards

0 440 880
Yards

State Lands Division

of the Alabama Department of Conservation
and Natural Resources
64 North Union Street, Suite 464
Montgomery, AL 36130
Phone (334) 242-3484
Fax (334) 242-0999



State Lands Division - 2025-2030 Hunting Lease Bid Map

#85 - Etowah County Approximately 40 ± Acres *NO PUBLIC ACCESS*

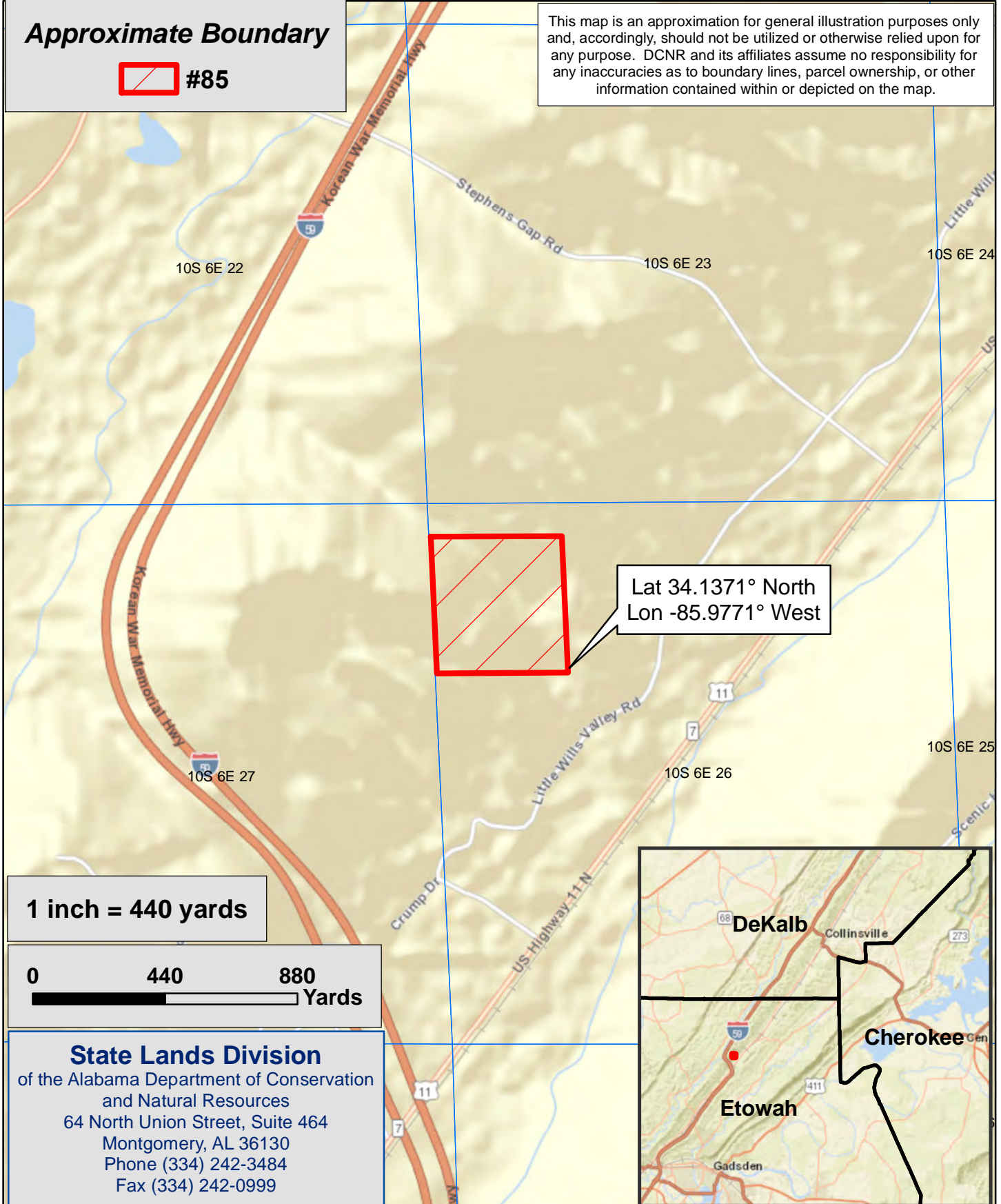


Approximate Boundary



#85

This map is an approximation for general illustration purposes only and, accordingly, should not be utilized or otherwise relied upon for any purpose. DCNR and its affiliates assume no responsibility for any inaccuracies as to boundary lines, parcel ownership, or other information contained within or depicted on the map.



1 inch = 440 yards

0 440 880
Yards

State Lands Division

of the Alabama Department of Conservation
and Natural Resources
64 North Union Street, Suite 464
Montgomery, AL 36130
Phone (334) 242-3484
Fax (334) 242-0999

State Lands Division - 2025-2030 Hunting Lease Bid Map

#86 - Etowah County Approximately 40 ± Acres *NO PUBLIC ACCESS*

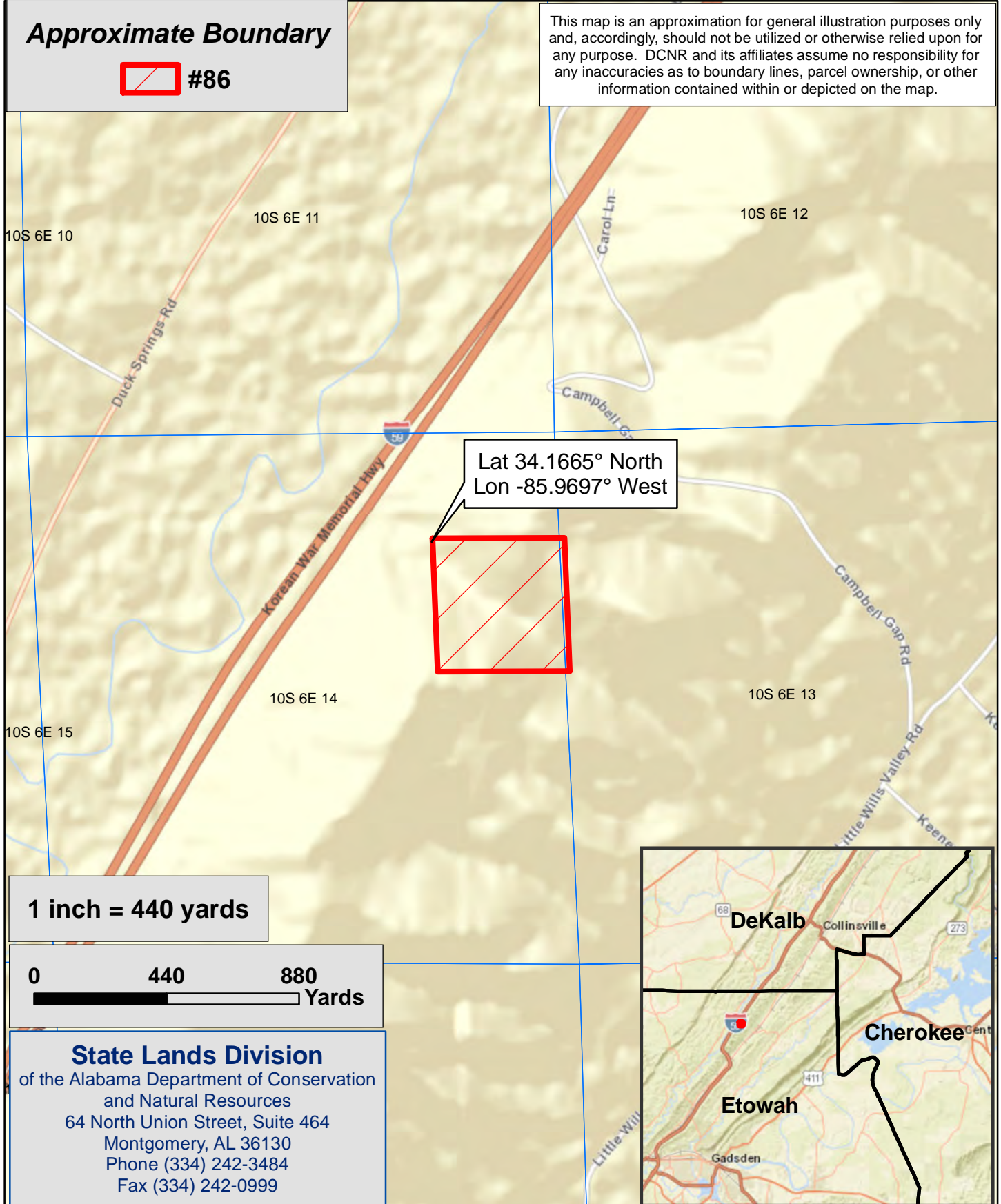


Approximate Boundary



#86

This map is an approximation for general illustration purposes only and, accordingly, should not be utilized or otherwise relied upon for any purpose. DCNR and its affiliates assume no responsibility for any inaccuracies as to boundary lines, parcel ownership, or other information contained within or depicted on the map.



1 inch = 440 yards

0 440 880
Yards

State Lands Division

of the Alabama Department of Conservation
and Natural Resources
64 North Union Street, Suite 464
Montgomery, AL 36130
Phone (334) 242-3484
Fax (334) 242-0999

State Lands Division - 2025-2030 Hunting Lease Bid Map

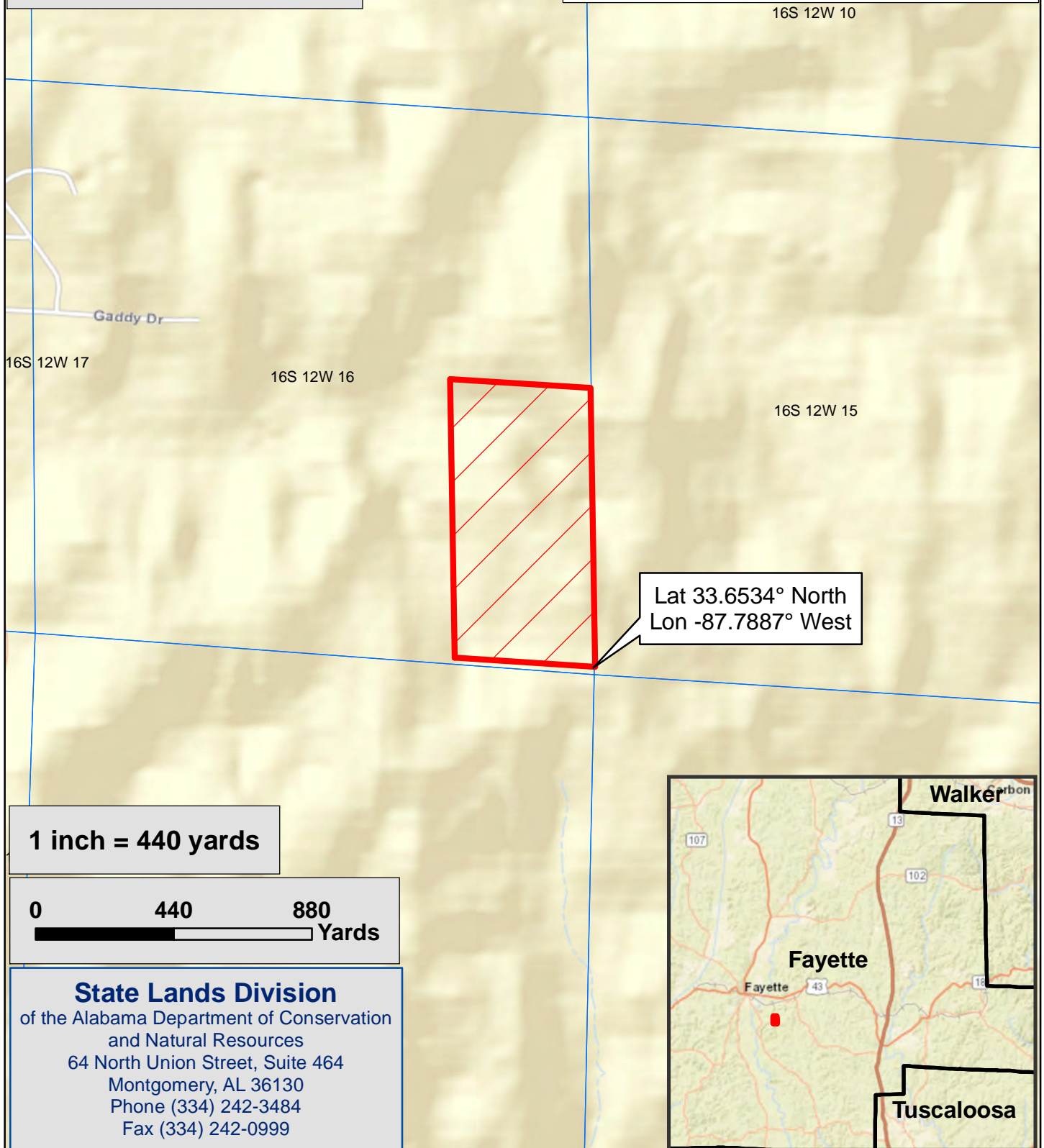
#87 - Fayette County
Approximately 80 ± Acres
NO PUBLIC ACCESS



Approximate Boundary



This map is an approximation for general illustration purposes only and, accordingly, should not be utilized or otherwise relied upon for any purpose. DCNR and its affiliates assume no responsibility for any inaccuracies as to boundary lines, parcel ownership, or other information contained within or depicted on the map.

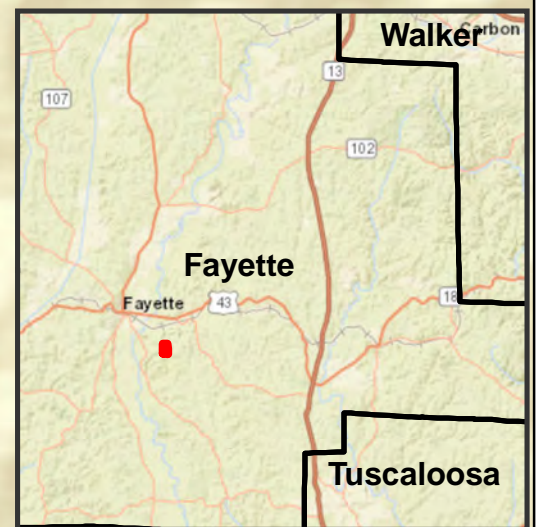


1 inch = 440 yards

0 440 880
Yards

State Lands Division

of the Alabama Department of Conservation
and Natural Resources
64 North Union Street, Suite 464
Montgomery, AL 36130
Phone (334) 242-3484
Fax (334) 242-0999



State Lands Division - 2025-2030 Hunting Lease Bid Map

#88 - Greene County
Approximately 640 ± Acres

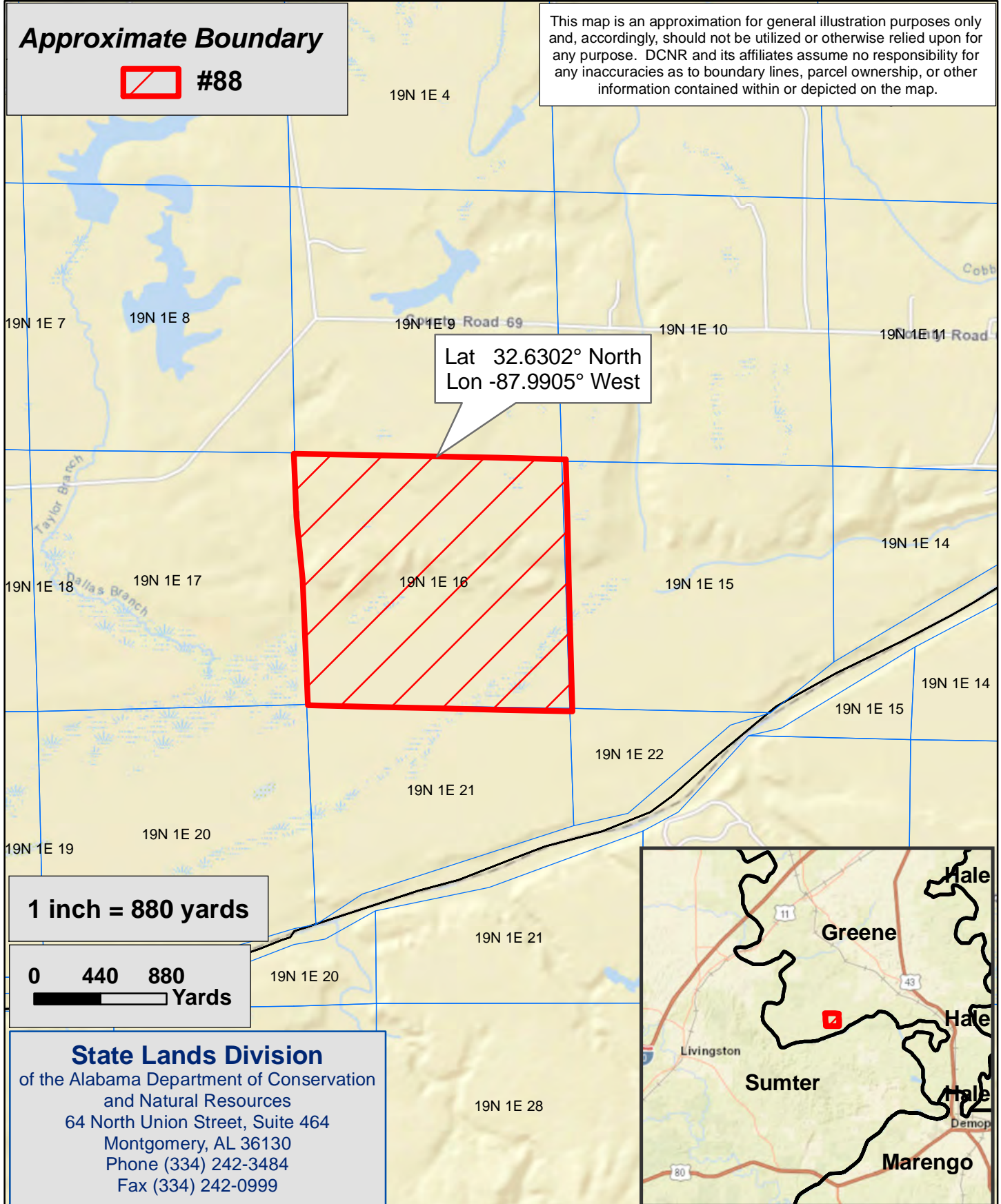
NO PUBLIC ACCESS



Approximate Boundary



This map is an approximation for general illustration purposes only and, accordingly, should not be utilized or otherwise relied upon for any purpose. DCNR and its affiliates assume no responsibility for any inaccuracies as to boundary lines, parcel ownership, or other information contained within or depicted on the map.

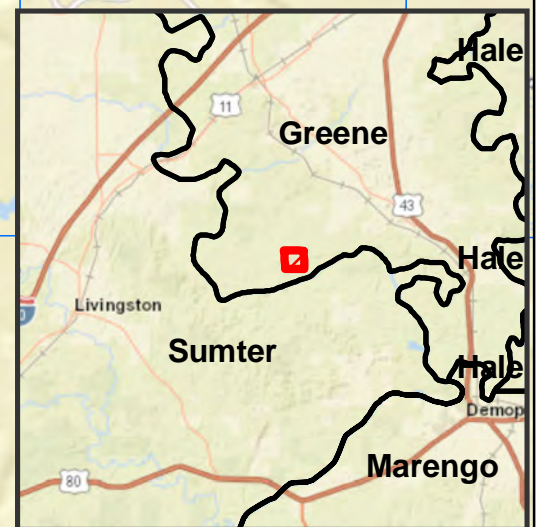


1 inch = 880 yards

0 440 880
Yards

State Lands Division

of the Alabama Department of Conservation
and Natural Resources
64 North Union Street, Suite 464
Montgomery, AL 36130
Phone (334) 242-3484
Fax (334) 242-0999



State Lands Division - 2025-2030 Hunting Lease Bid Map

#89 - Greene County
Approximately 50 ± Acres
NO PUBLIC ACCESS

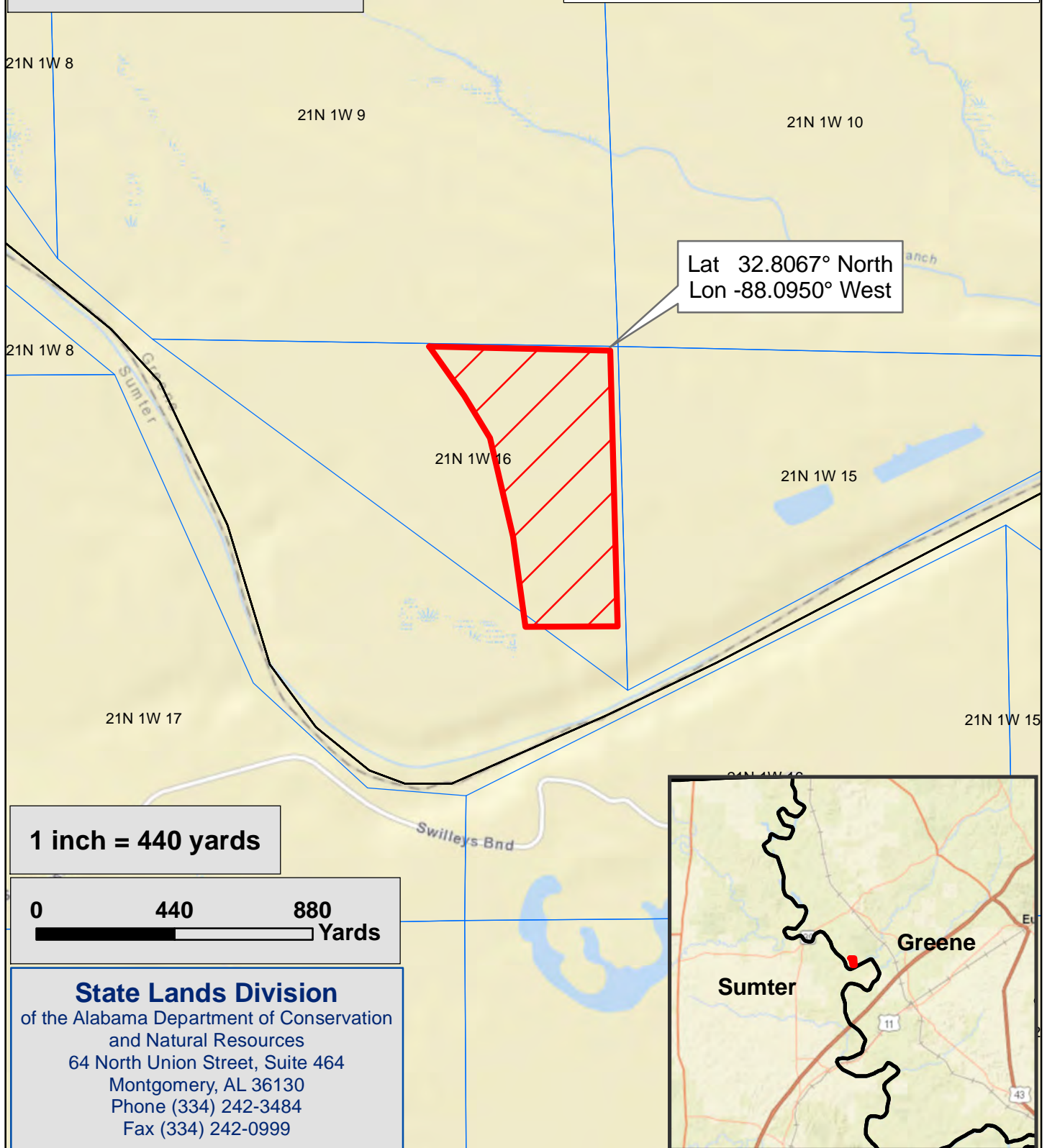


Approximate Boundary



#89

This map is an approximation for general illustration purposes only and, accordingly, should not be utilized or otherwise relied upon for any purpose. DCNR and its affiliates assume no responsibility for any inaccuracies as to boundary lines, parcel ownership, or other information contained within or depicted on the map.

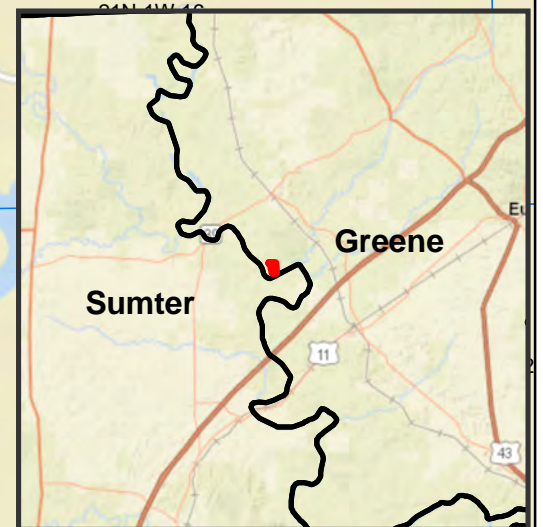


1 inch = 440 yards

0 440 880
Yards

State Lands Division

of the Alabama Department of Conservation
and Natural Resources
64 North Union Street, Suite 464
Montgomery, AL 36130
Phone (334) 242-3484
Fax (334) 242-0999



State Lands Division - 2025-2030 Hunting Lease Bid Map

#90 - Greene County

Approximately 250 ± Acres

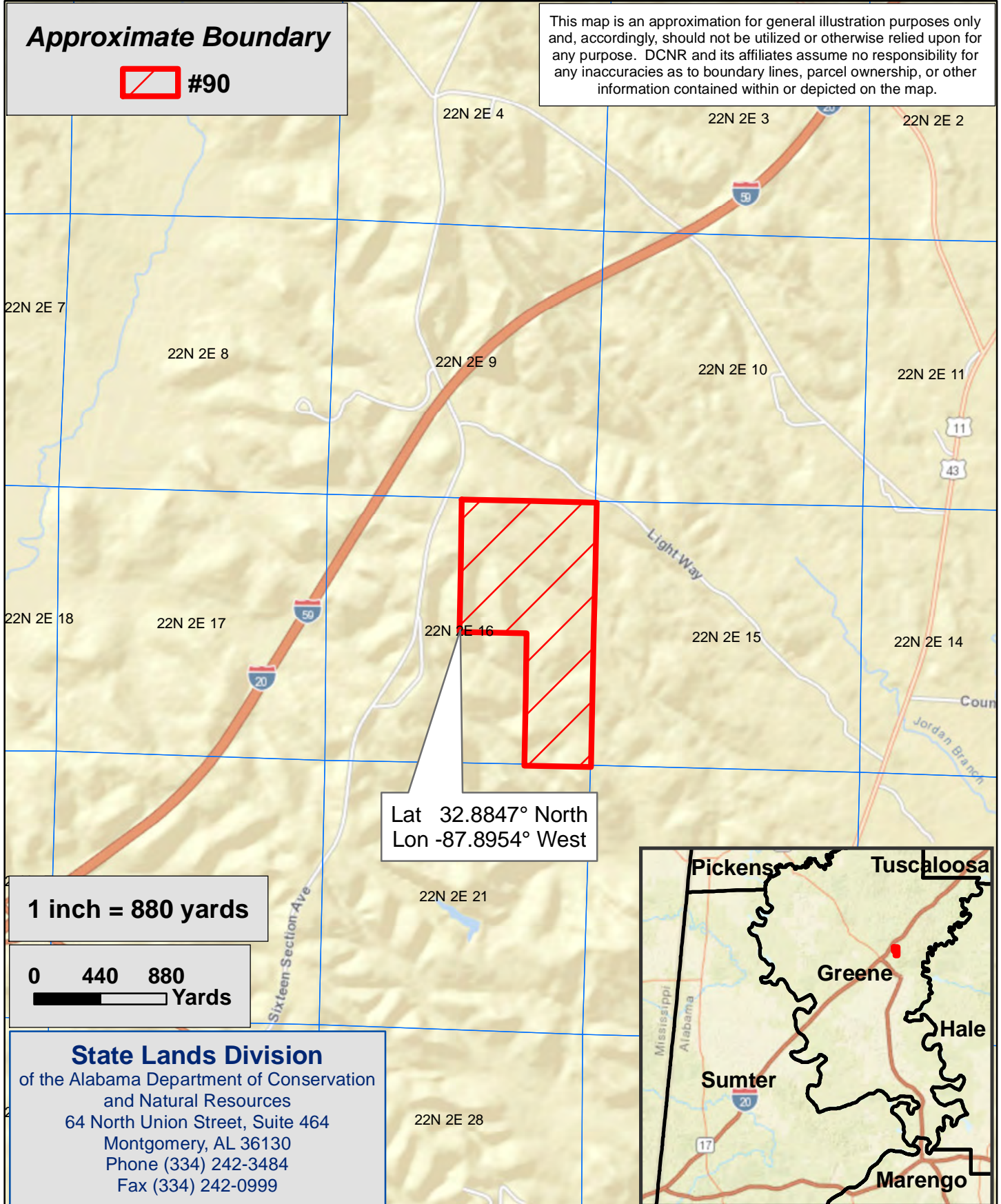
NO PUBLIC ACCESS



Approximate Boundary



This map is an approximation for general illustration purposes only and, accordingly, should not be utilized or otherwise relied upon for any purpose. DCNR and its affiliates assume no responsibility for any inaccuracies as to boundary lines, parcel ownership, or other information contained within or depicted on the map.



1 inch = 880 yards

0 440 880
Yards

State Lands Division

of the Alabama Department of Conservation
and Natural Resources
64 North Union Street, Suite 464
Montgomery, AL 36130
Phone (334) 242-3484
Fax (334) 242-0999

State Lands Division - 2025-2030 Hunting Lease Bid Map

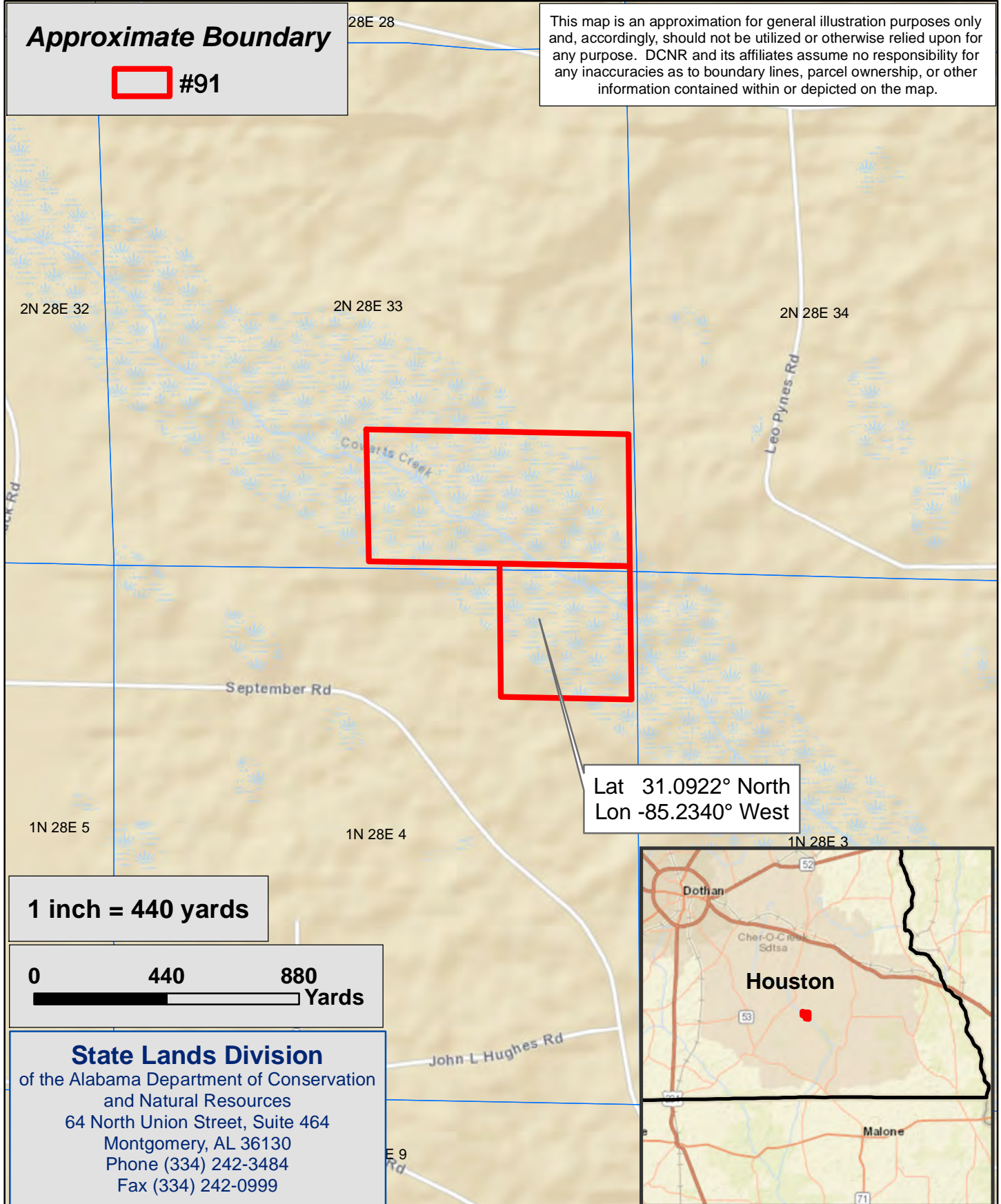
#91 - Houston County Approximately 120 ± Acres *NO PUBLIC ACCESS*



Approximate Boundary

 #91

This map is an approximation for general illustration purposes only and, accordingly, should not be utilized or otherwise relied upon for any purpose. DCNR and its affiliates assume no responsibility for any inaccuracies as to boundary lines, parcel ownership, or other information contained within or depicted on the map.



1 inch = 440 yards

0 440 880
Yards

State Lands Division

of the Alabama Department of Conservation
and Natural Resources
64 North Union Street, Suite 464
Montgomery, AL 36130
Phone (334) 242-3484
Fax (334) 242-0999



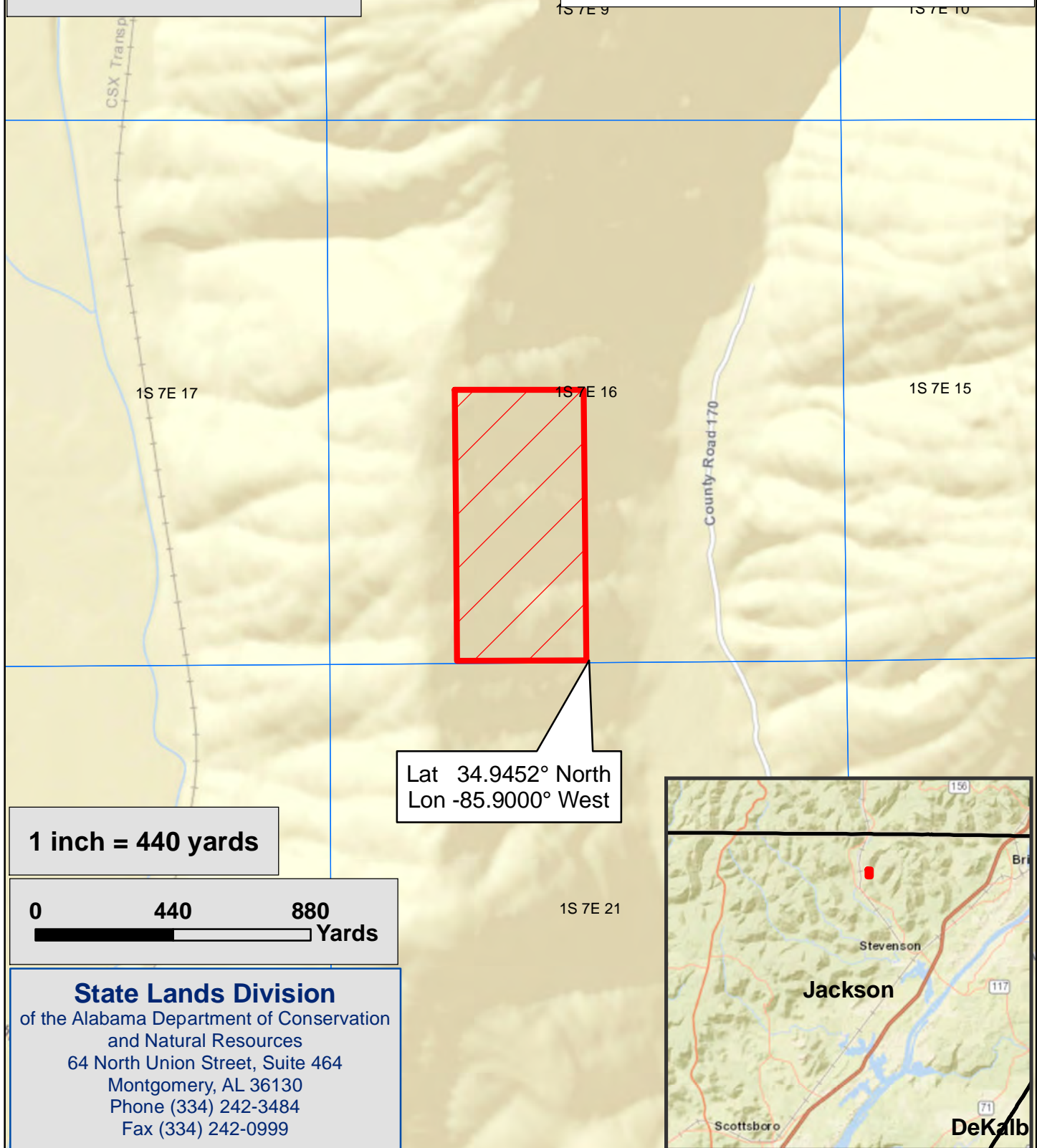
State Lands Division - 2025-2030 Hunting Lease Bid Map
#92 - Jackson County
Approximately 80 ± Acres
NO PUBLIC ACCESS



Approximate Boundary



This map is an approximation for general illustration purposes only and, accordingly, should not be utilized or otherwise relied upon for any purpose. DCNR and its affiliates assume no responsibility for any inaccuracies as to boundary lines, parcel ownership, or other information contained within or depicted on the map.



1 inch = 440 yards

0 440 880
Yards

State Lands Division
of the Alabama Department of Conservation
and Natural Resources
64 North Union Street, Suite 464
Montgomery, AL 36130
Phone (334) 242-3484
Fax (334) 242-0999

State Lands Division - 2025-2030 Hunting Lease Bid Map

#93 - Jackson County Approximately 40 ± Acres *NO PUBLIC ACCESS*

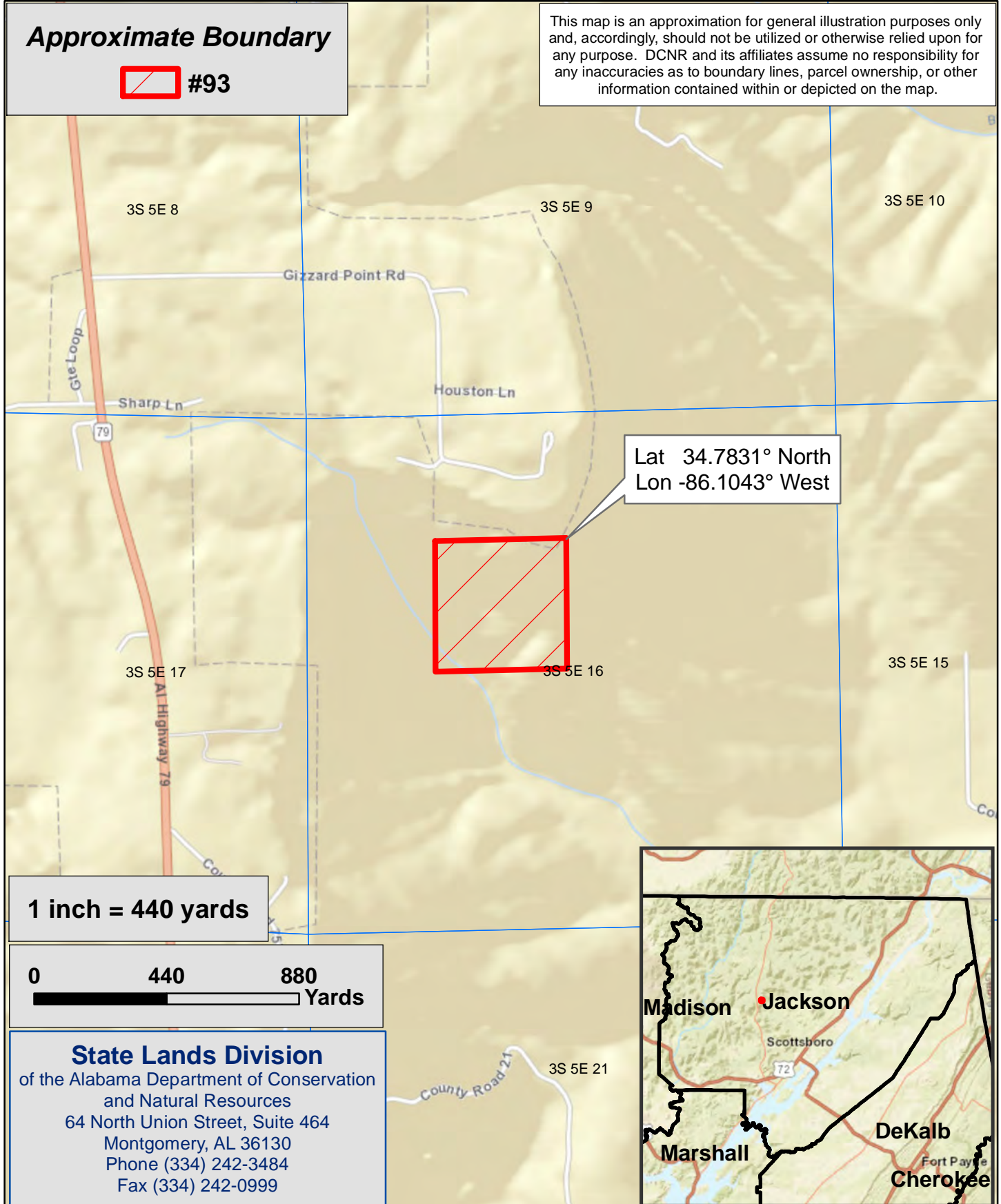


Approximate Boundary



#93

This map is an approximation for general illustration purposes only and, accordingly, should not be utilized or otherwise relied upon for any purpose. DCNR and its affiliates assume no responsibility for any inaccuracies as to boundary lines, parcel ownership, or other information contained within or depicted on the map.

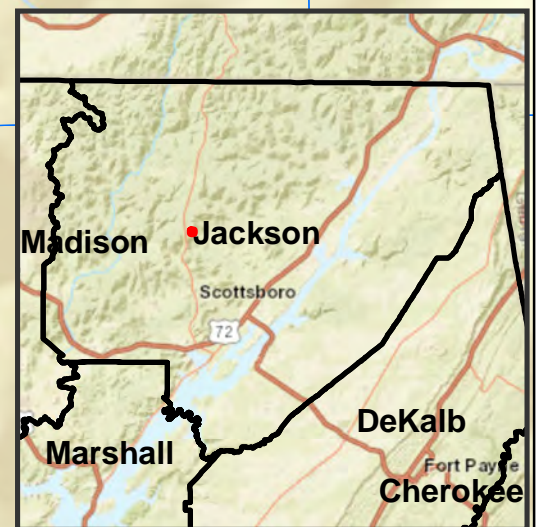


1 inch = 440 yards

0 440 880
Yards

State Lands Division

of the Alabama Department of Conservation
and Natural Resources
64 North Union Street, Suite 464
Montgomery, AL 36130
Phone (334) 242-3484
Fax (334) 242-0999



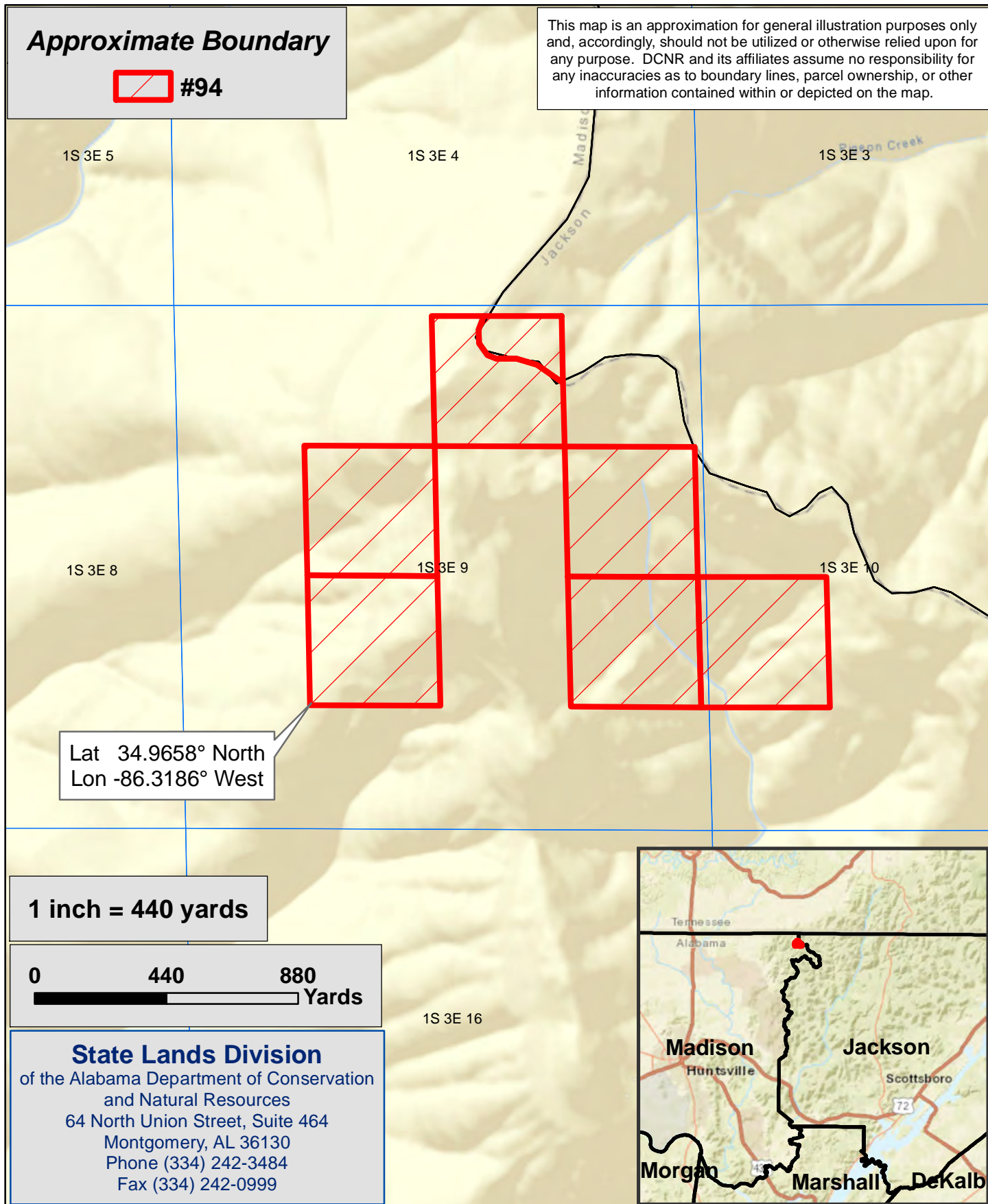
State Lands Division - 2025-2030 Hunting Lease Bid Map
#94 - Jackson and Madison Counties
Approximately 240 ± Acres
NO PUBLIC ACCESS



Approximate Boundary



This map is an approximation for general illustration purposes only and, accordingly, should not be utilized or otherwise relied upon for any purpose. DCNR and its affiliates assume no responsibility for any inaccuracies as to boundary lines, parcel ownership, or other information contained within or depicted on the map.



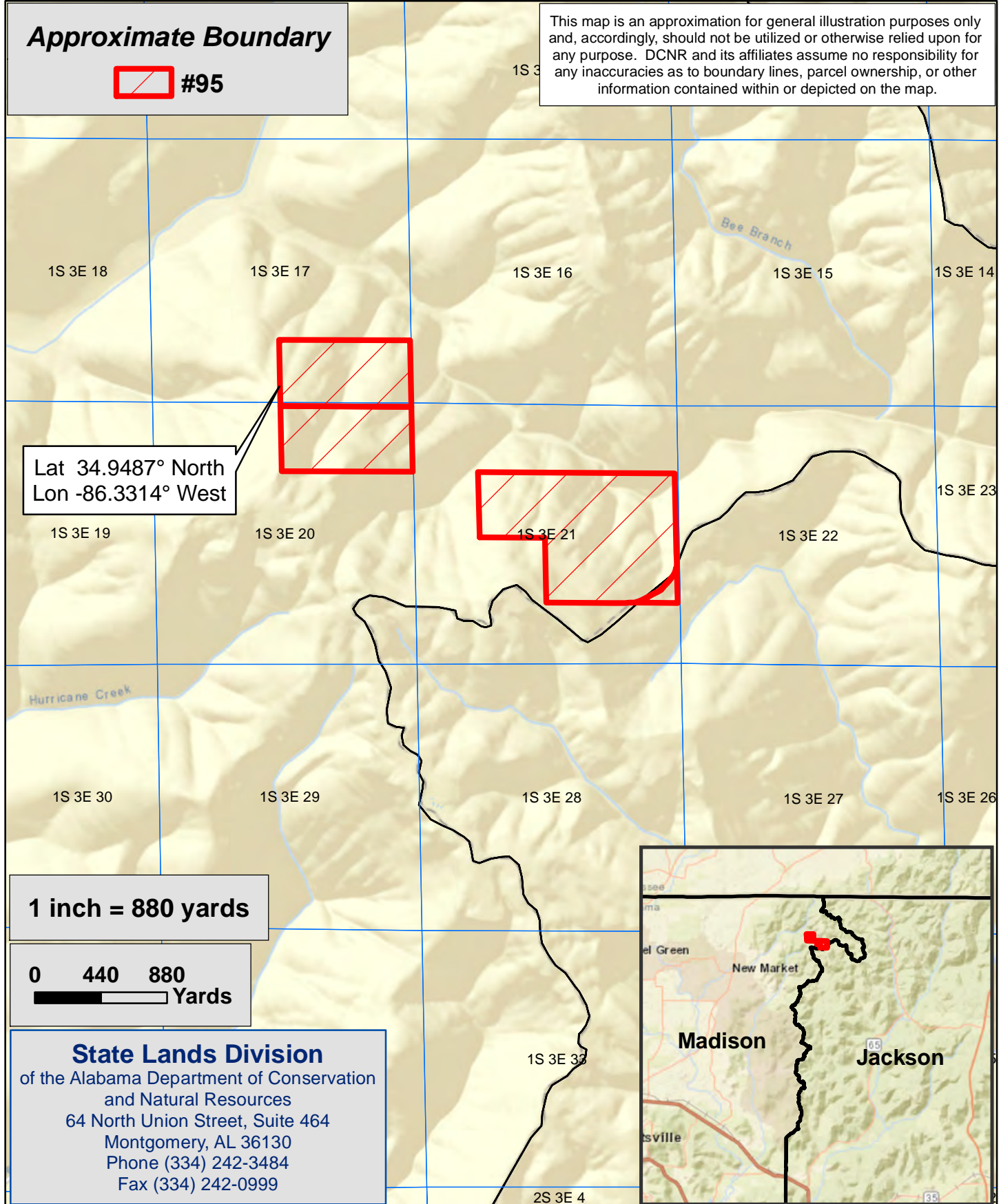
State Lands Division - 2025-2030 Hunting Lease Bid Map
#95 - Jackson and Madison Counties
Approximately 360 ± Acres
NO PUBLIC ACCESS



Approximate Boundary



This map is an approximation for general illustration purposes only and, accordingly, should not be utilized or otherwise relied upon for any purpose. DCNR and its affiliates assume no responsibility for any inaccuracies as to boundary lines, parcel ownership, or other information contained within or depicted on the map.



Lat 34.9487° North
Lon -86.3314° West

1 inch = 880 yards

0 440 880
Yards

State Lands Division

of the Alabama Department of Conservation
and Natural Resources
64 North Union Street, Suite 464
Montgomery, AL 36130
Phone (334) 242-3484
Fax (334) 242-0999

State Lands Division - 2025-2030 Hunting Lease Bid Map
#96 - Jackson and Madison Counties
Approximately 400 ± Acres
NO PUBLIC ACCESS



Approximate Boundary



This map is an approximation for general illustration purposes only and, accordingly, should not be utilized or otherwise relied upon for any purpose. DCNR and its affiliates assume no responsibility for any inaccuracies as to boundary lines, parcel ownership, or other information contained within or depicted on the map.

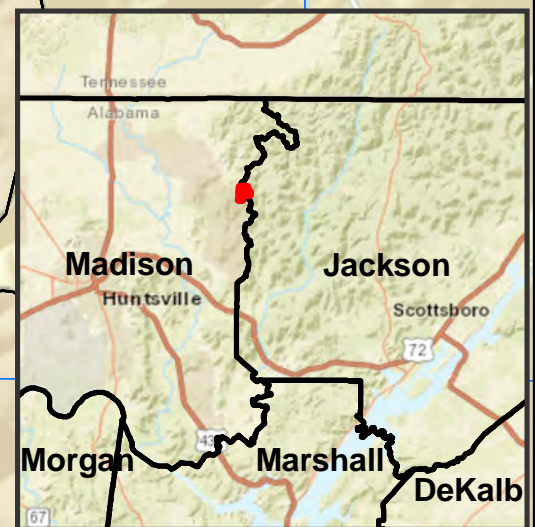
Lat 34.8688° North
Lon -86.3461° West

1 inch = 880 yards

0 440 880
Yards

State Lands Division

of the Alabama Department of Conservation
and Natural Resources
64 North Union Street, Suite 464
Montgomery, AL 36130
Phone (334) 242-3484
Fax (334) 242-0999



State Lands Division - 2025-2030 Hunting Lease Bid Map

#97 - Jefferson County
Approximately 80 ± Acres
NO PUBLIC ACCESS
BOW HUNTING ONLY!

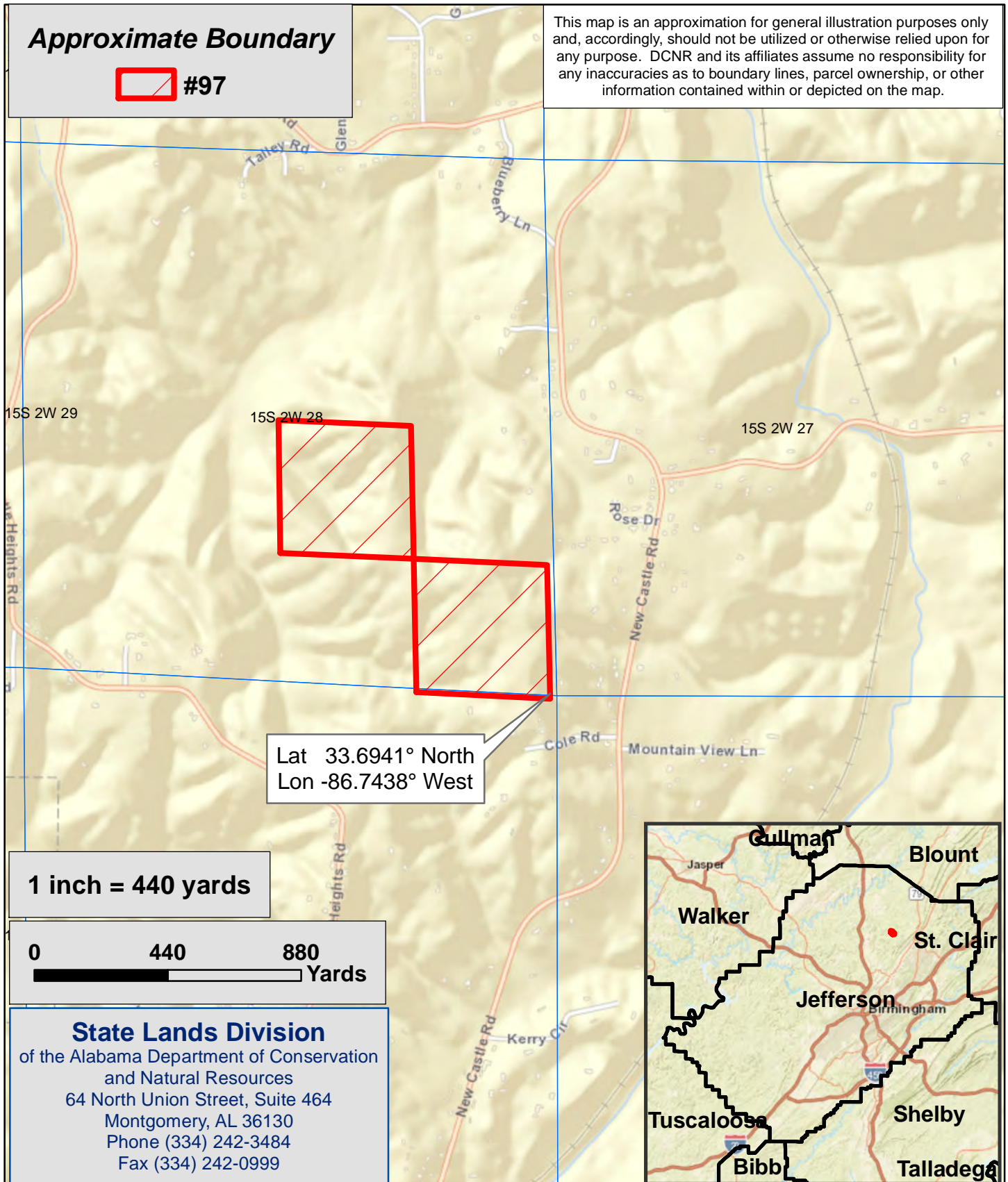


Approximate Boundary



#97

This map is an approximation for general illustration purposes only and, accordingly, should not be utilized or otherwise relied upon for any purpose. DCNR and its affiliates assume no responsibility for any inaccuracies as to boundary lines, parcel ownership, or other information contained within or depicted on the map.



1 inch = 440 yards

0 440 880
Yards

State Lands Division

of the Alabama Department of Conservation
and Natural Resources
64 North Union Street, Suite 464
Montgomery, AL 36130
Phone (334) 242-3484
Fax (334) 242-0999

State Lands Division - 2025-2030 Hunting Lease Bid Map

#98 - Jefferson County

Approximately 230 ± Acres

NO PUBLIC ACCESS



Approximate Boundary



#98

This map is an approximation for general illustration purposes only and, accordingly, should not be utilized or otherwise relied upon for any purpose. DCNR and its affiliates assume no responsibility for any inaccuracies as to boundary lines, parcel ownership, or other information contained within or depicted on the map.

Lat 33.6915° North
Lon -86.8987° West

15S 4W 36

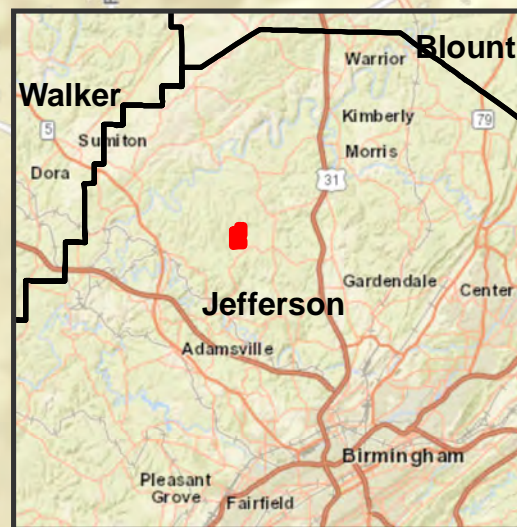
15S 3W 31

1 inch = 440 yards

0 440 880
Yards

State Lands Division

of the Alabama Department of Conservation
and Natural Resources
64 North Union Street, Suite 464
Montgomery, AL 36130
Phone (334) 242-3484
Fax (334) 242-0999



State Lands Division - 2025-2030 Hunting Lease Bid Map

#99 - Lamar County Approximately 40 ± Acres *NO PUBLIC ACCESS*



Approximate Boundary



#99

This map is an approximation for general illustration purposes only and, accordingly, should not be utilized or otherwise relied upon for any purpose. DCNR and its affiliates assume no responsibility for any inaccuracies as to boundary lines, parcel ownership, or other information contained within or depicted on the map.

Lat 33.5592° North
Lon -88.2185° West

17S 16W 29

17S 16W 21

17S 16W 22

17S 16W 28

17S 16W 27

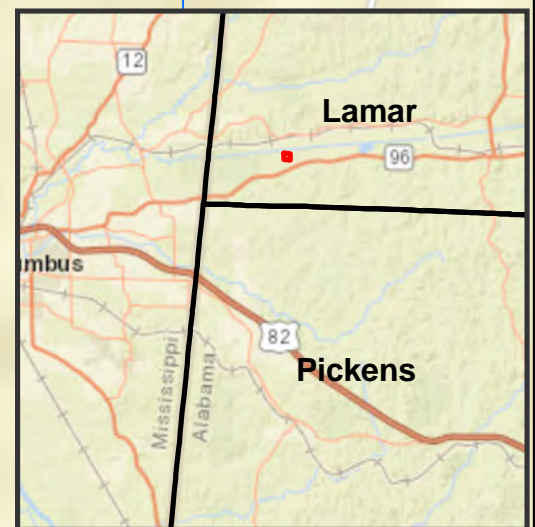
17S 16W 33

1 inch = 440 yards

0 440 880
Yards

State Lands Division

of the Alabama Department of Conservation
and Natural Resources
64 North Union Street, Suite 464
Montgomery, AL 36130
Phone (334) 242-3484
Fax (334) 242-0999



State Lands Division - 2025-2030 Hunting Lease Bid Map

#100 - Madison County
Approximately 800 ± Acres
NO PUBLIC ACCESS

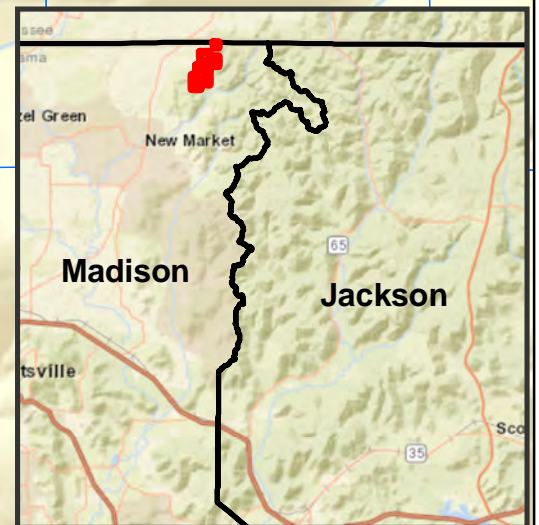
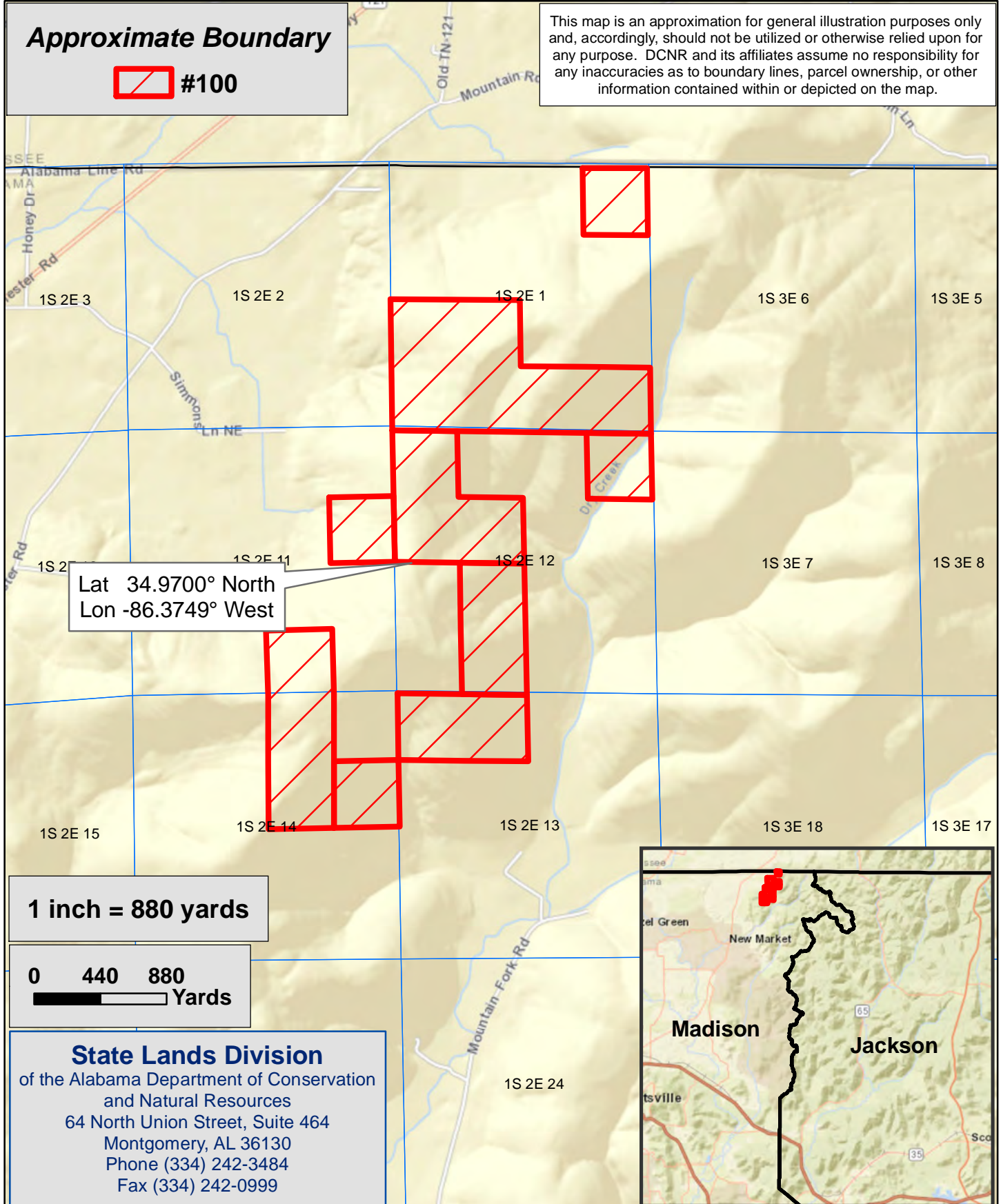


Approximate Boundary



#100

This map is an approximation for general illustration purposes only and, accordingly, should not be utilized or otherwise relied upon for any purpose. DCNR and its affiliates assume no responsibility for any inaccuracies as to boundary lines, parcel ownership, or other information contained within or depicted on the map.



State Lands Division - 2025-2030 Hunting Lease Bid Map

#101 - Madison County
Approximately 40 ± Acres
NO PUBLIC ACCESS



Approximate Boundary



This map is an approximation for general illustration purposes only and, accordingly, should not be utilized or otherwise relied upon for any purpose. DCNR and its affiliates assume no responsibility for any inaccuracies as to boundary lines, parcel ownership, or other information contained within or depicted on the map.

1S 3E 6

1S 3E 5

1S 3E 4

Lat 34.9730° North
Lon -86.3400° West

1S 3E 7

1S 3E 8

1S 3E 9

1 inch = 440 yards

0 440 880
Yards

State Lands Division

of the Alabama Department of Conservation
and Natural Resources
64 North Union Street, Suite 464
Montgomery, AL 36130
Phone (334) 242-3484
Fax (334) 242-0999



State Lands Division - 2025-2030 Hunting Lease Bid Map

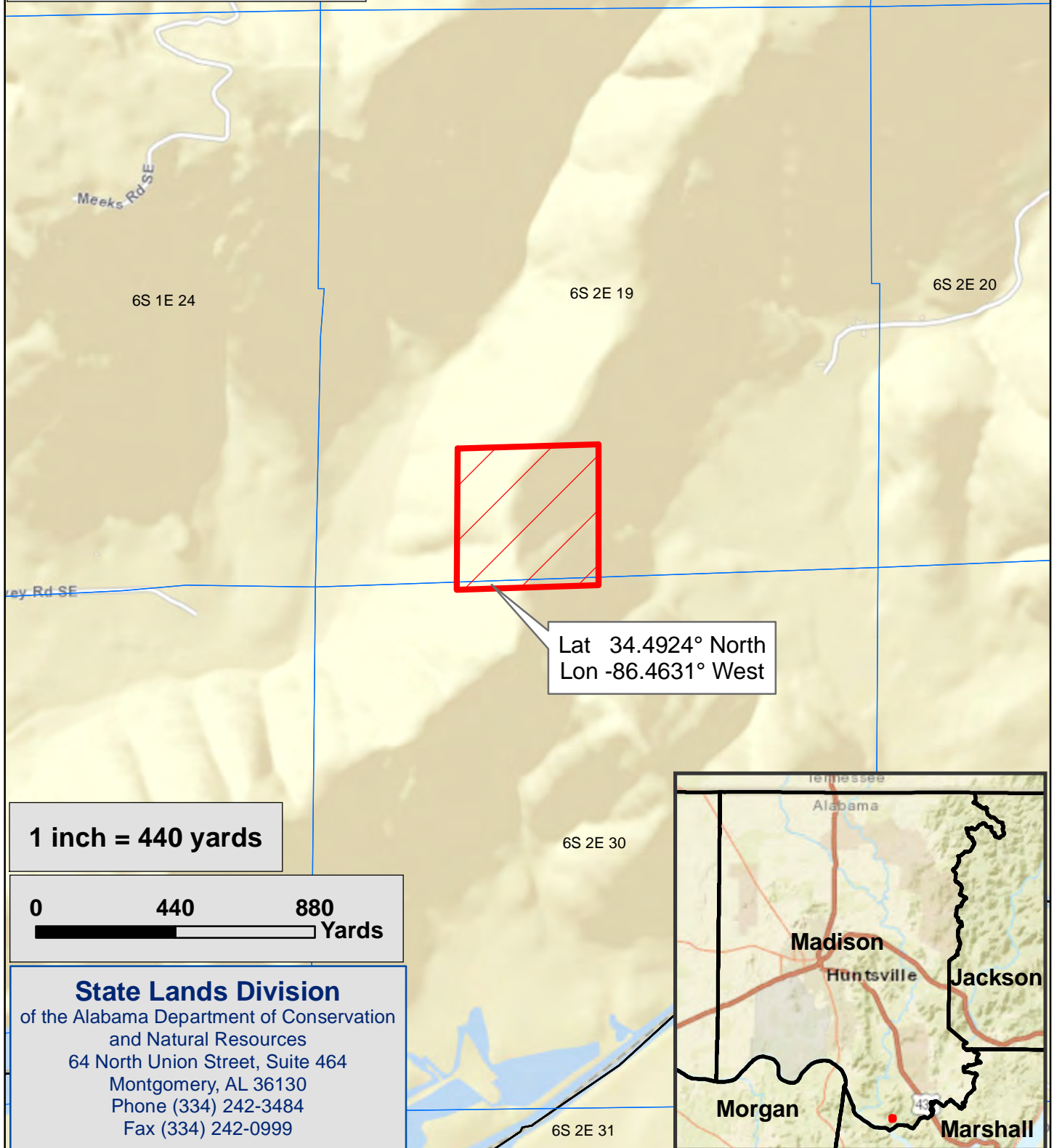
#102 - Madison County Approximately 40 ± Acres *NO PUBLIC ACCESS*



Approximate Boundary



This map is an approximation for general illustration purposes only and, accordingly, should not be utilized or otherwise relied upon for any purpose. DCNR and its affiliates assume no responsibility for any inaccuracies as to boundary lines, parcel ownership, or other information contained within or depicted on the map.



1 inch = 440 yards

0 440 880
Yards

State Lands Division

of the Alabama Department of Conservation
and Natural Resources
64 North Union Street, Suite 464
Montgomery, AL 36130
Phone (334) 242-3484
Fax (334) 242-0999

State Lands Division - 2025-2030 Hunting Lease Bid Map

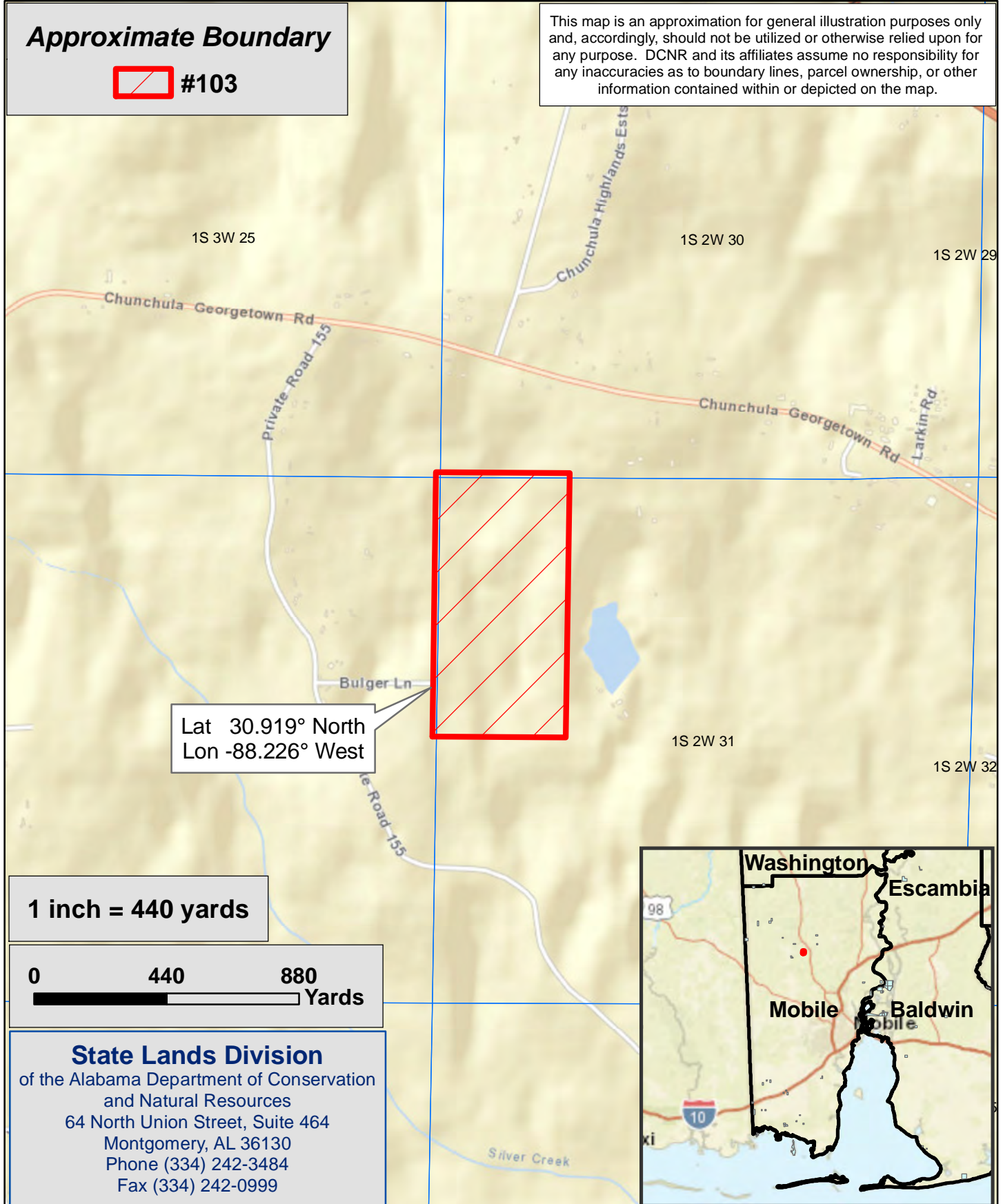
#103 - Mobile County Approximately 80 ± Acres *NO PUBLIC ACCESS*



Approximate Boundary



This map is an approximation for general illustration purposes only and, accordingly, should not be utilized or otherwise relied upon for any purpose. DCNR and its affiliates assume no responsibility for any inaccuracies as to boundary lines, parcel ownership, or other information contained within or depicted on the map.



Lat 30.919° North
Lon -88.226° West

1 inch = 440 yards

0 440 880
Yards

State Lands Division

of the Alabama Department of Conservation
and Natural Resources
64 North Union Street, Suite 464
Montgomery, AL 36130
Phone (334) 242-3484
Fax (334) 242-0999

State Lands Division - 2025-2030 Hunting Lease Bid Map

#104 - Mobile County
Approximately 222 ± Acres
NO PUBLIC ACCESS



Approximate Boundary



#104

This map is an approximation for general illustration purposes only and, accordingly, should not be utilized or otherwise relied upon for any purpose. DCNR and its affiliates assume no responsibility for any inaccuracies as to boundary lines, parcel ownership, or other information contained within or depicted on the map.

1S 4W 7

1S 4W 8

Lat 30.961° North
Lon -88.421° West

Woods Rd

1S 4W 18

1S 4W 17

1 inch = 440 yards

0 440 880
Yards

State Lands Division

of the Alabama Department of Conservation
and Natural Resources
64 North Union Street, Suite 464
Montgomery, AL 36130
Phone (334) 242-3484
Fax (334) 242-0999

1S 4W 19



State Lands Division - 2025-2030 Hunting Lease Bid Map

#105 - Mobile County
Approximately 80 ± Acres
NO PUBLIC ACCESS



Approximate Boundary



#105

This map is an approximation for general illustration purposes only and, accordingly, should not be utilized or otherwise relied upon for any purpose. DCNR and its affiliates assume no responsibility for any inaccuracies as to boundary lines, parcel ownership, or other information contained within or depicted on the map.

1S 2W 4

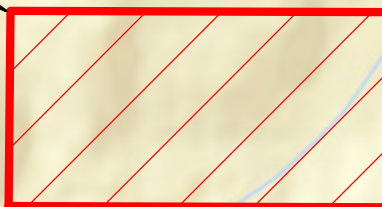
1S 2W 8

1S 2W 9

Log Creek

1S 2W 10

Lat 30.9720° North
Lon -88.1830° West



1 inch = 440 yards

0 440 880
Yards

State Lands Division

of the Alabama Department of Conservation
and Natural Resources
64 North Union Street, Suite 464
Montgomery, AL 36130
Phone (334) 242-3484
Fax (334) 242-0999



State Lands Division - 2025-2030 Hunting Lease Bid Map

#106 - Mobile County

Approximately 160 ± Acres

NO PUBLIC ACCESS



Approximate Boundary



This map is an approximation for general illustration purposes only and, accordingly, should not be utilized or otherwise relied upon for any purpose. DCNR and its affiliates assume no responsibility for any inaccuracies as to boundary lines, parcel ownership, or other information contained within or depicted on the map.

2N 4W 20

2N 4W 21

2N 4W 22

Lat 31.1070° North
Lon -88.3980° West

2N 4W 29

2N 4W 28

2N 4W 27

Jeffries Hwy

1 inch = 440 yards

0 440 880
Yards

State Lands Division

of the Alabama Department of Conservation
and Natural Resources
64 North Union Street, Suite 464
Montgomery, AL 36130
Phone (334) 242-3484
Fax (334) 242-0999

Washington

Mobile

Baldwin

2N 4W

Mobile

State Lands Division - 2025-2030 Hunting Lease Bid Map

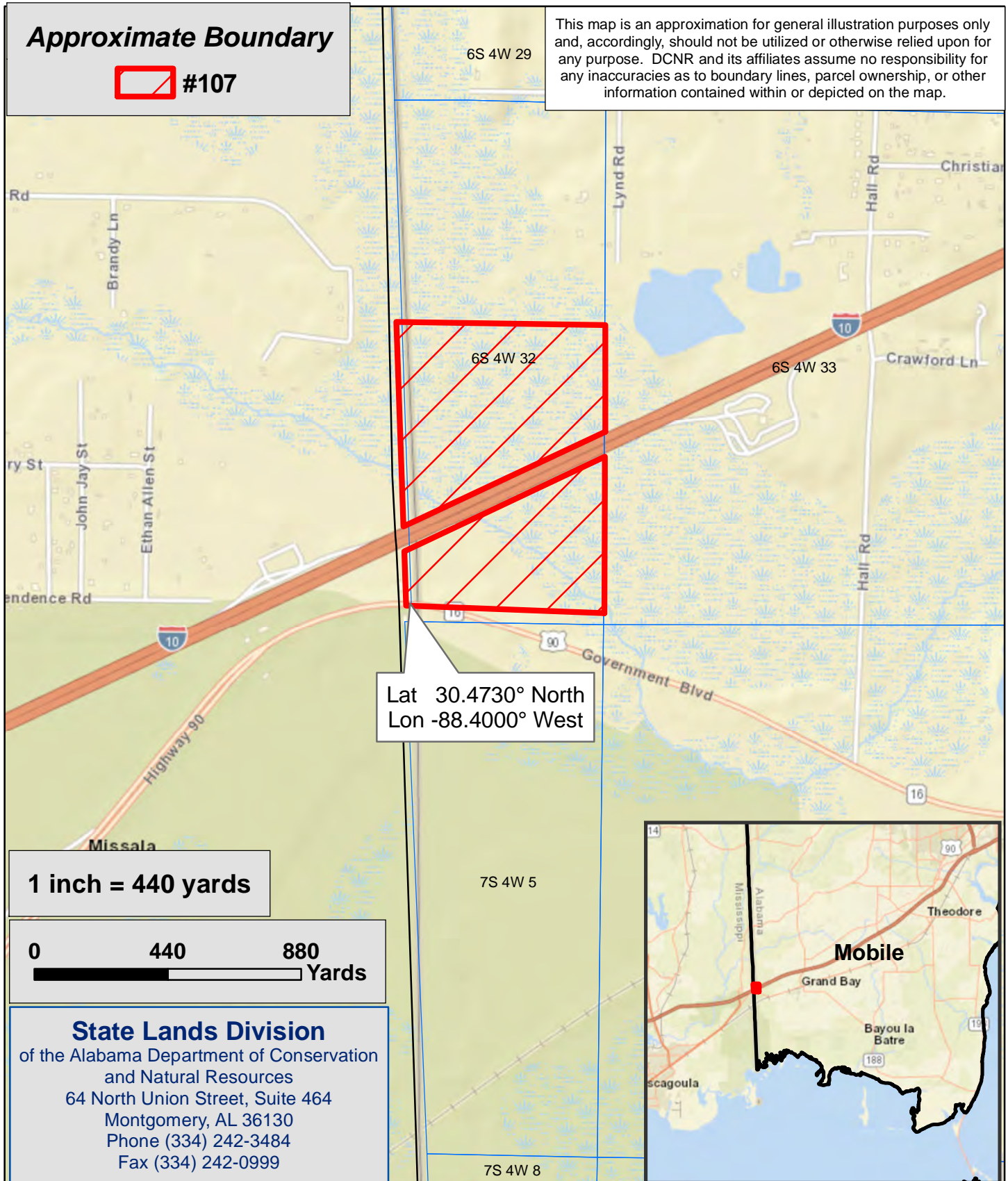
#107 - Mobile County
Approximately 96 ± Acres
NO PUBLIC ACCESS
BOW HUNTING ONLY!



Approximate Boundary



This map is an approximation for general illustration purposes only and, accordingly, should not be utilized or otherwise relied upon for any purpose. DCNR and its affiliates assume no responsibility for any inaccuracies as to boundary lines, parcel ownership, or other information contained within or depicted on the map.



1 inch = 440 yards

0 440 880
Yards

State Lands Division

of the Alabama Department of Conservation
and Natural Resources
64 North Union Street, Suite 464
Montgomery, AL 36130
Phone (334) 242-3484
Fax (334) 242-0999

State Lands Division - 2025-2030 Hunting Lease Bid Map

#108 - Morgan County
Approximately 80 ± Acres
NO PUBLIC ACCESS



Approximate Boundary



#108

This map is an approximation for general illustration purposes only and, accordingly, should not be utilized or otherwise relied upon for any purpose. DCNR and its affiliates assume no responsibility for any inaccuracies as to boundary lines, parcel ownership, or other information contained within or depicted on the map.

8S 4W 9

8S 4W 17

W Lacon Rd

8S 4W 16

W Lacon Rd

8S 4W 15

Lat 34.3404° North
Lon -86.9531° West

Wilhite Dr

W Lacon Rd

Simmons Ln

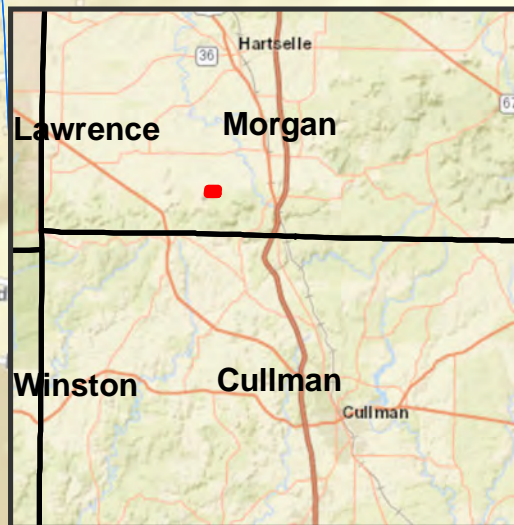
Jones Branch

1 inch = 440 yards

0 440 880
Yards

State Lands Division

of the Alabama Department of Conservation
and Natural Resources
64 North Union Street, Suite 464
Montgomery, AL 36130
Phone (334) 242-3484
Fax (334) 242-0999



State Lands Division - 2025-2030 Hunting Lease Bid Map

#109 - Morgan County

Approximately 120 ± Acres

NO PUBLIC ACCESS

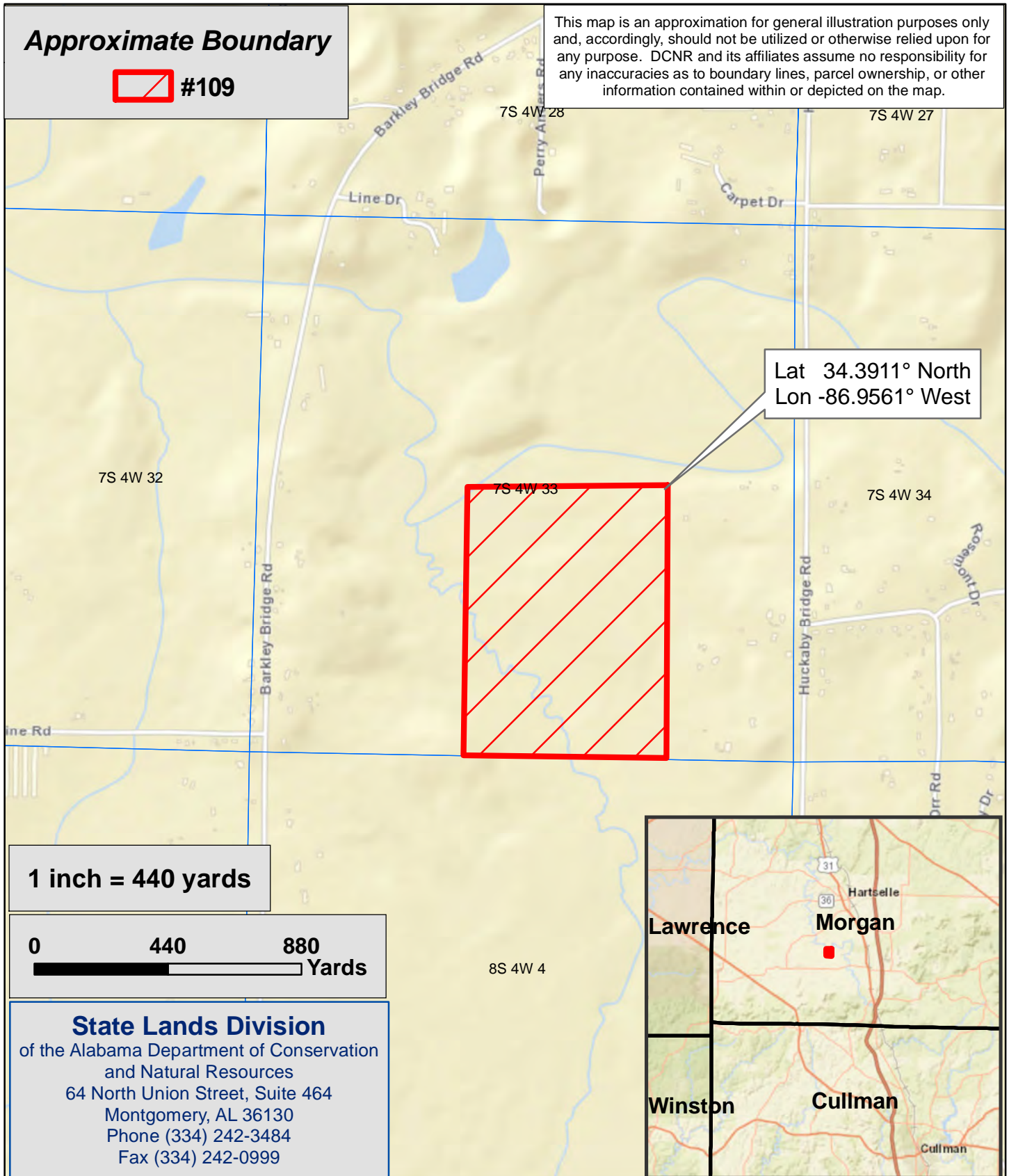
Alabama Department of Mental Health Institutional Land




Approximate Boundary

 **#109**

This map is an approximation for general illustration purposes only and, accordingly, should not be utilized or otherwise relied upon for any purpose. DCNR and its affiliates assume no responsibility for any inaccuracies as to boundary lines, parcel ownership, or other information contained within or depicted on the map.

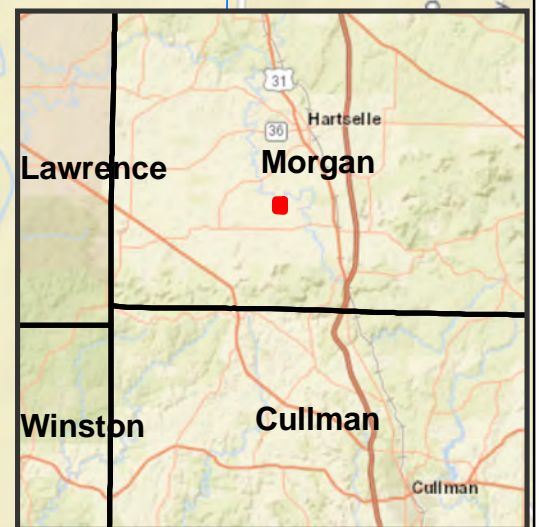


1 inch = 440 yards

0 440 880
 **Yards**

State Lands Division

of the Alabama Department of Conservation
and Natural Resources
64 North Union Street, Suite 464
Montgomery, AL 36130
Phone (334) 242-3484
Fax (334) 242-0999



State Lands Division - 2025-2030 Hunting Lease Bid Map

#110 - Pike County Approximately 40 ± Acres *NO PUBLIC ACCESS*

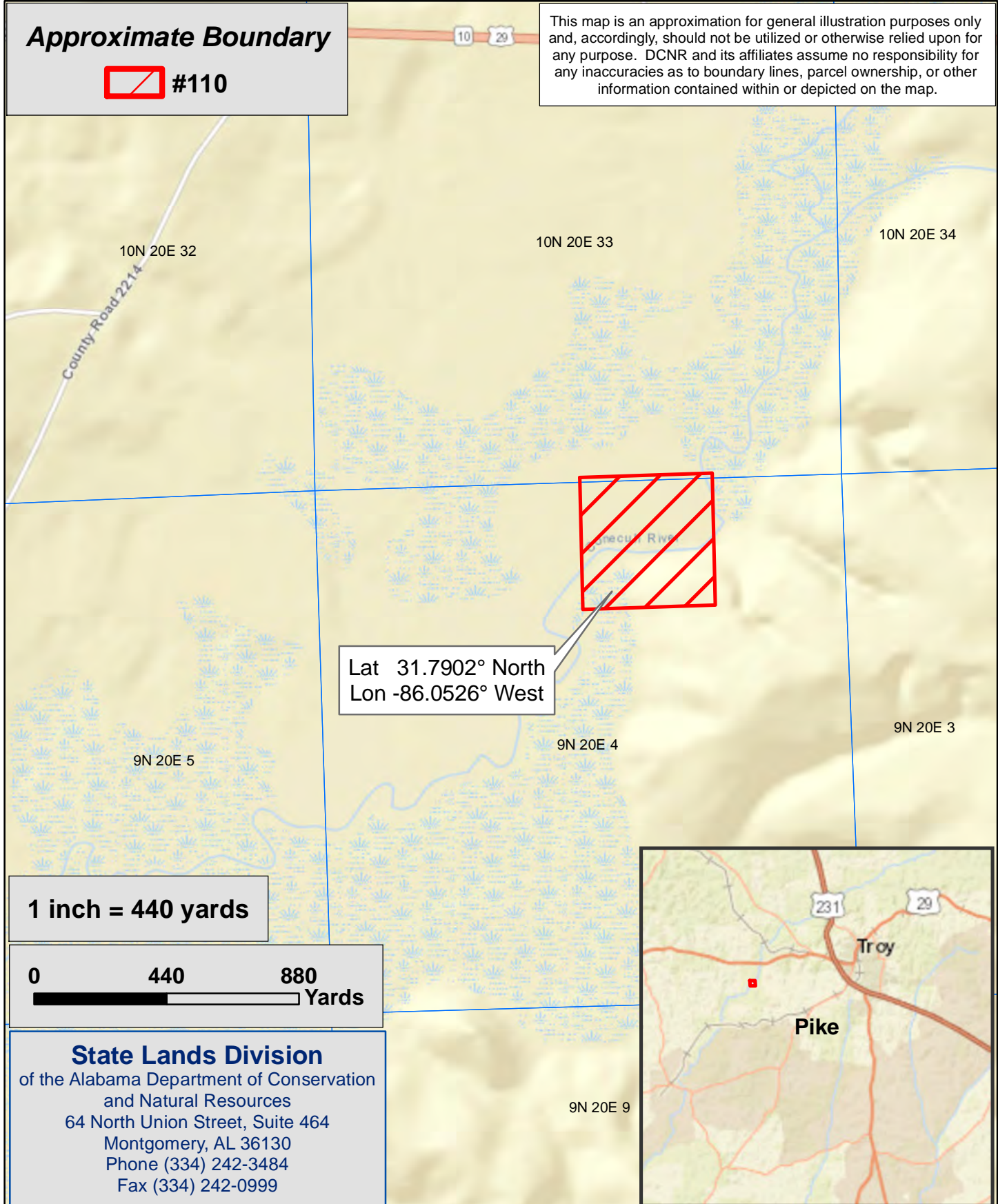


Approximate Boundary



#110

This map is an approximation for general illustration purposes only and, accordingly, should not be utilized or otherwise relied upon for any purpose. DCNR and its affiliates assume no responsibility for any inaccuracies as to boundary lines, parcel ownership, or other information contained within or depicted on the map.



State Lands Division - 2025-2030 Hunting Lease Bid Map
#111- Shelby County
Approximately 80 ± Acres
NO PUBLIC ACCESS

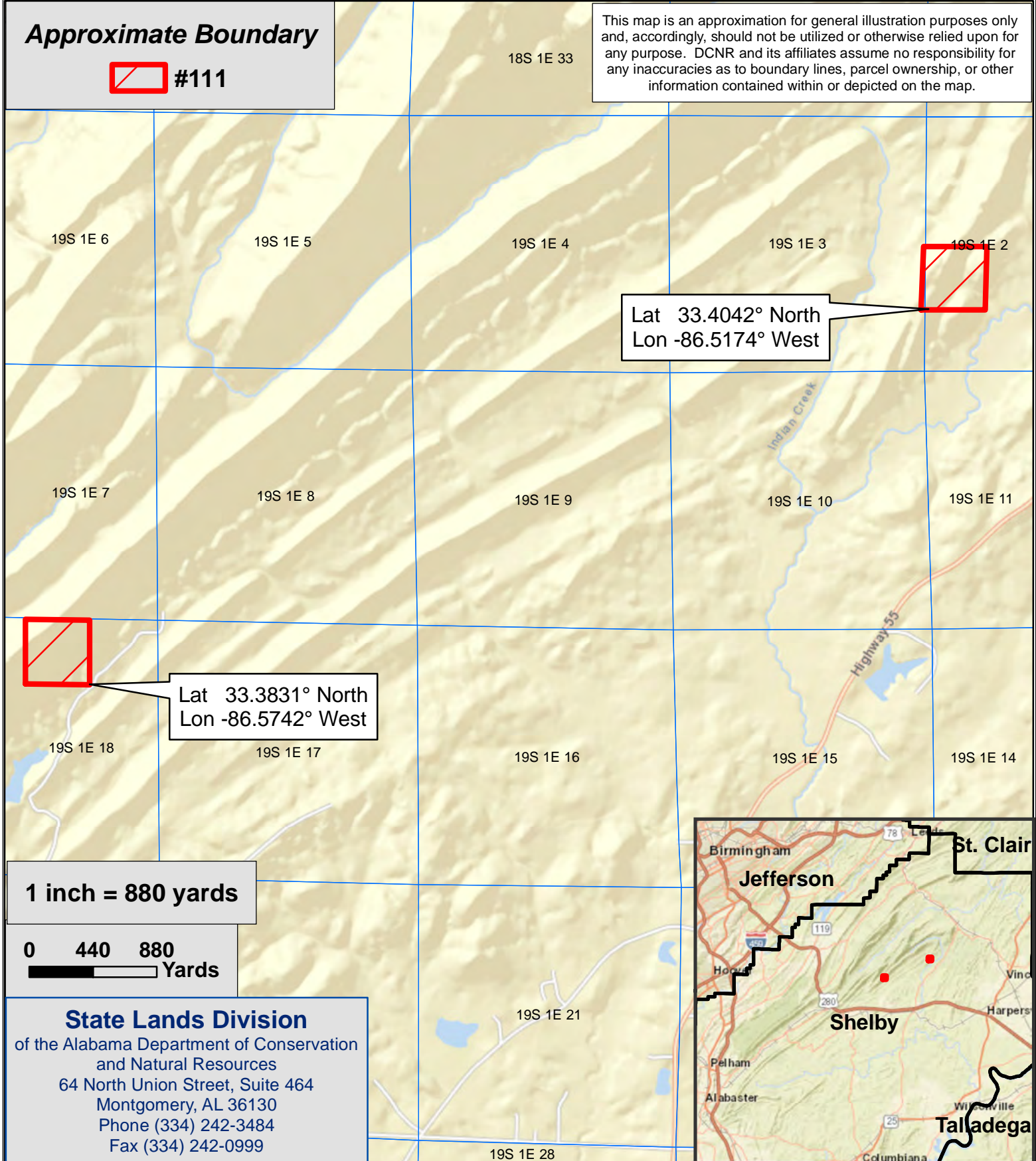


Approximate Boundary



#111

This map is an approximation for general illustration purposes only and, accordingly, should not be utilized or otherwise relied upon for any purpose. DCNR and its affiliates assume no responsibility for any inaccuracies as to boundary lines, parcel ownership, or other information contained within or depicted on the map.



1 inch = 880 yards

0 440 880
Yards

State Lands Division

of the Alabama Department of Conservation
and Natural Resources
64 North Union Street, Suite 464
Montgomery, AL 36130
Phone (334) 242-3484
Fax (334) 242-0999

State Lands Division - 2025-2030 Hunting Lease Bid Map
#112 - Talladega County
Approximately 40 ± Acres
NO PUBLIC ACCESS

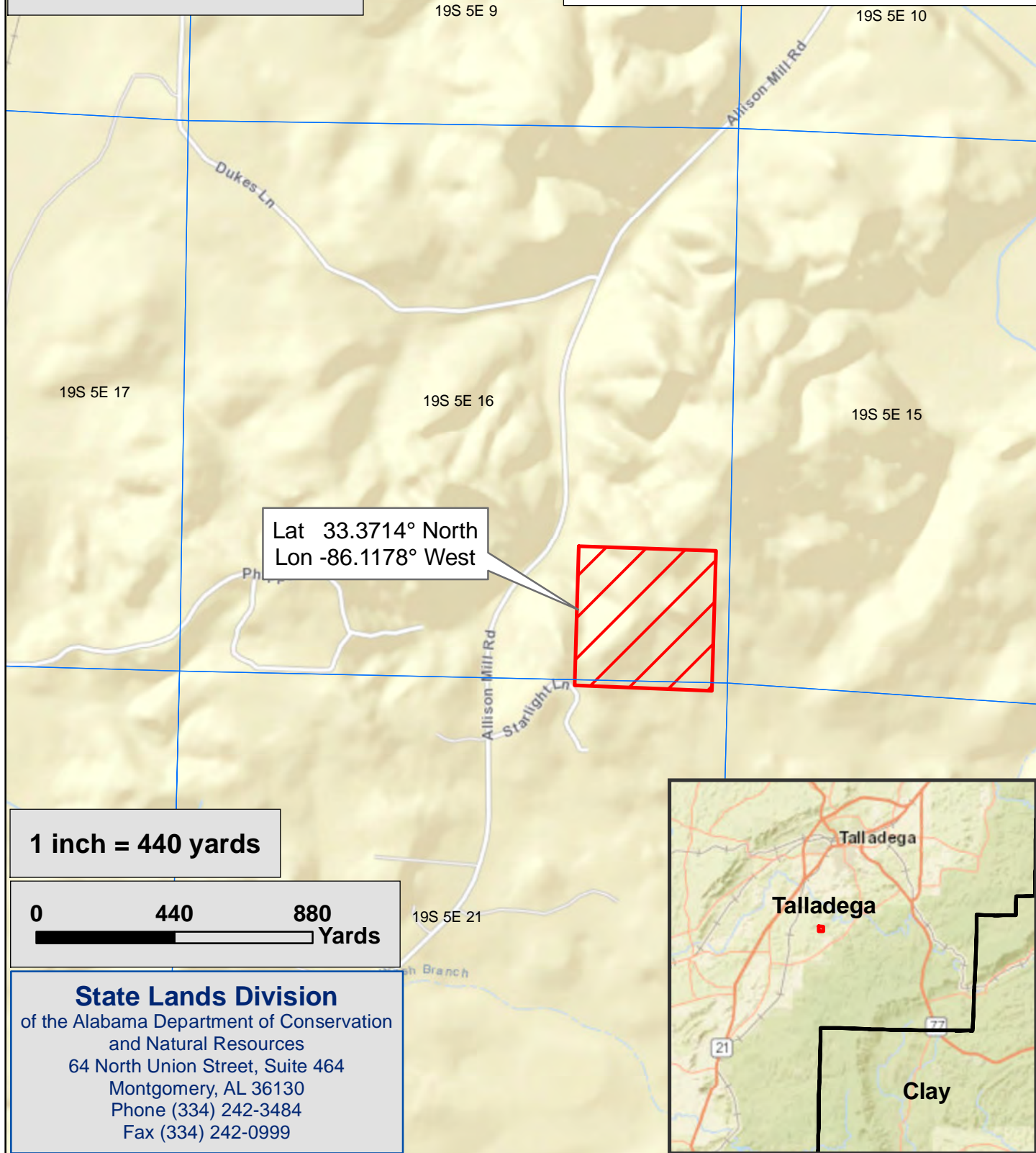


Approximate Boundary



#112

This map is an approximation for general illustration purposes only and, accordingly, should not be utilized or otherwise relied upon for any purpose. DCNR and its affiliates assume no responsibility for any inaccuracies as to boundary lines, parcel ownership, or other information contained within or depicted on the map.



State Lands Division - 2025-2030 Hunting Lease Bid Map

#113 - Tuscaloosa County Approximately 249 ± Acres

NO PUBLIC ACCESS

Alabama Department of Mental Health Institutional Land



Approximate Boundary

 #113

This map is an approximation for general illustration purposes only and, accordingly, should not be utilized or otherwise relied upon for any purpose. DCNR and its affiliates assume no responsibility for any inaccuracies as to boundary lines, parcel ownership, or other information contained within or depicted on the map.

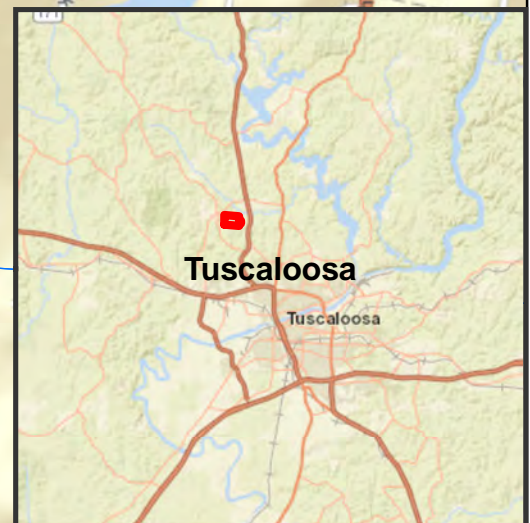
Lat 33.2925° North
Lon -87.6080° West

1 inch = 440 yards

0 440 880
Yards

State Lands Division

of the Alabama Department of Conservation
and Natural Resources
64 North Union Street, Suite 464
Montgomery, AL 36130
Phone (334) 242-3484
Fax (334) 242-0999



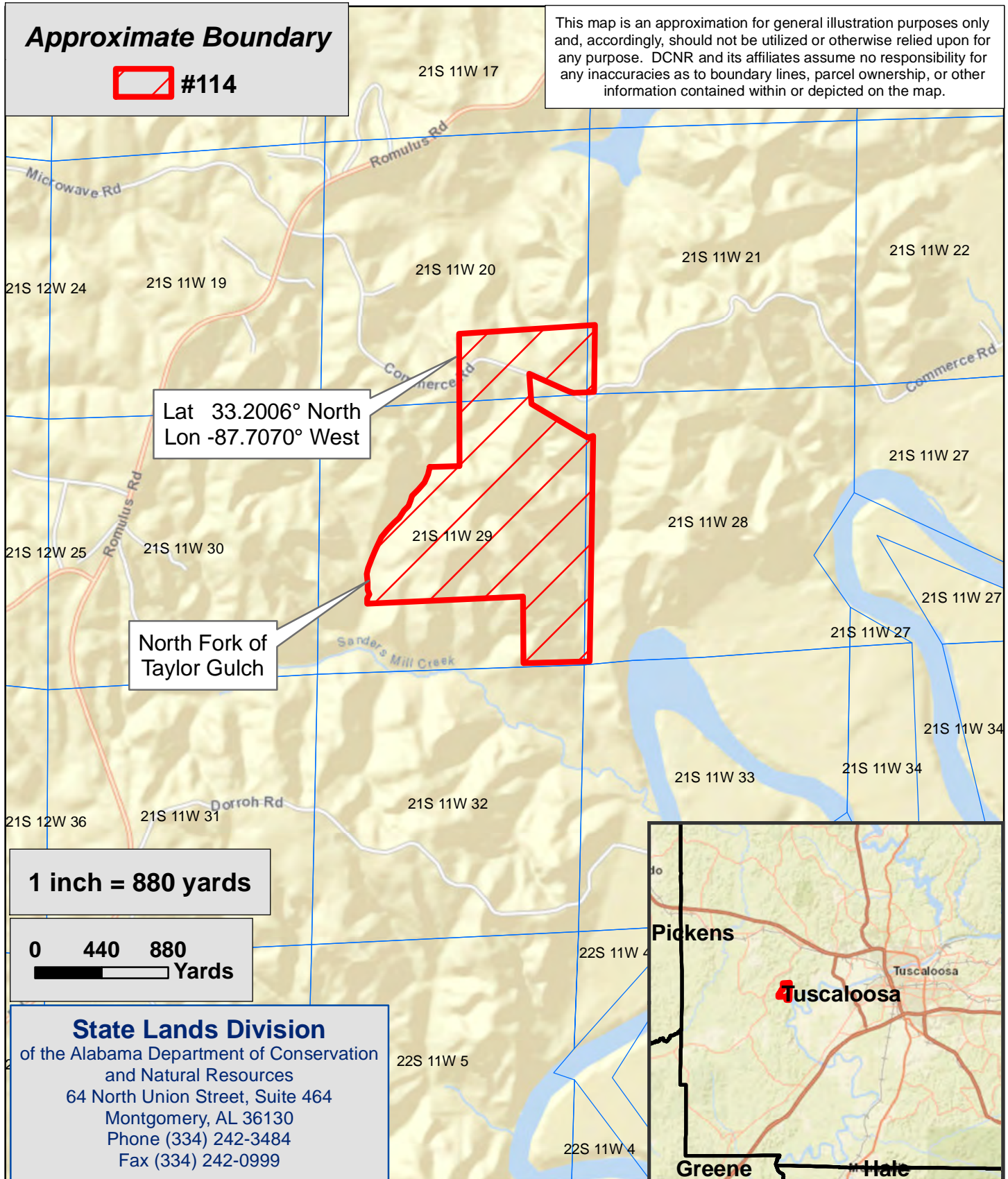
State Lands Division - 2025-2030 Hunting Lease Bid Map
#114 - Tuscaloosa County Approximately 426 ± Acres
NO PUBLIC ACCESS
Alabama Department of Mental Health Institutional Land



Approximate Boundary



This map is an approximation for general illustration purposes only and, accordingly, should not be utilized or otherwise relied upon for any purpose. DCNR and its affiliates assume no responsibility for any inaccuracies as to boundary lines, parcel ownership, or other information contained within or depicted on the map.



Lat 33.2006° North
Lon -87.7070° West

North Fork of
Taylor Gulch

1 inch = 880 yards

0 440 880
Yards

State Lands Division

of the Alabama Department of Conservation
and Natural Resources
64 North Union Street, Suite 464
Montgomery, AL 36130
Phone (334) 242-3484
Fax (334) 242-0999

State Lands Division - 2025-2030 Hunting Lease Bid Map
#115 - Tuscaloosa County Approximately 401 ± Acres
NO PUBLIC ACCESS
Alabama Department of Mental Health Institutional Land

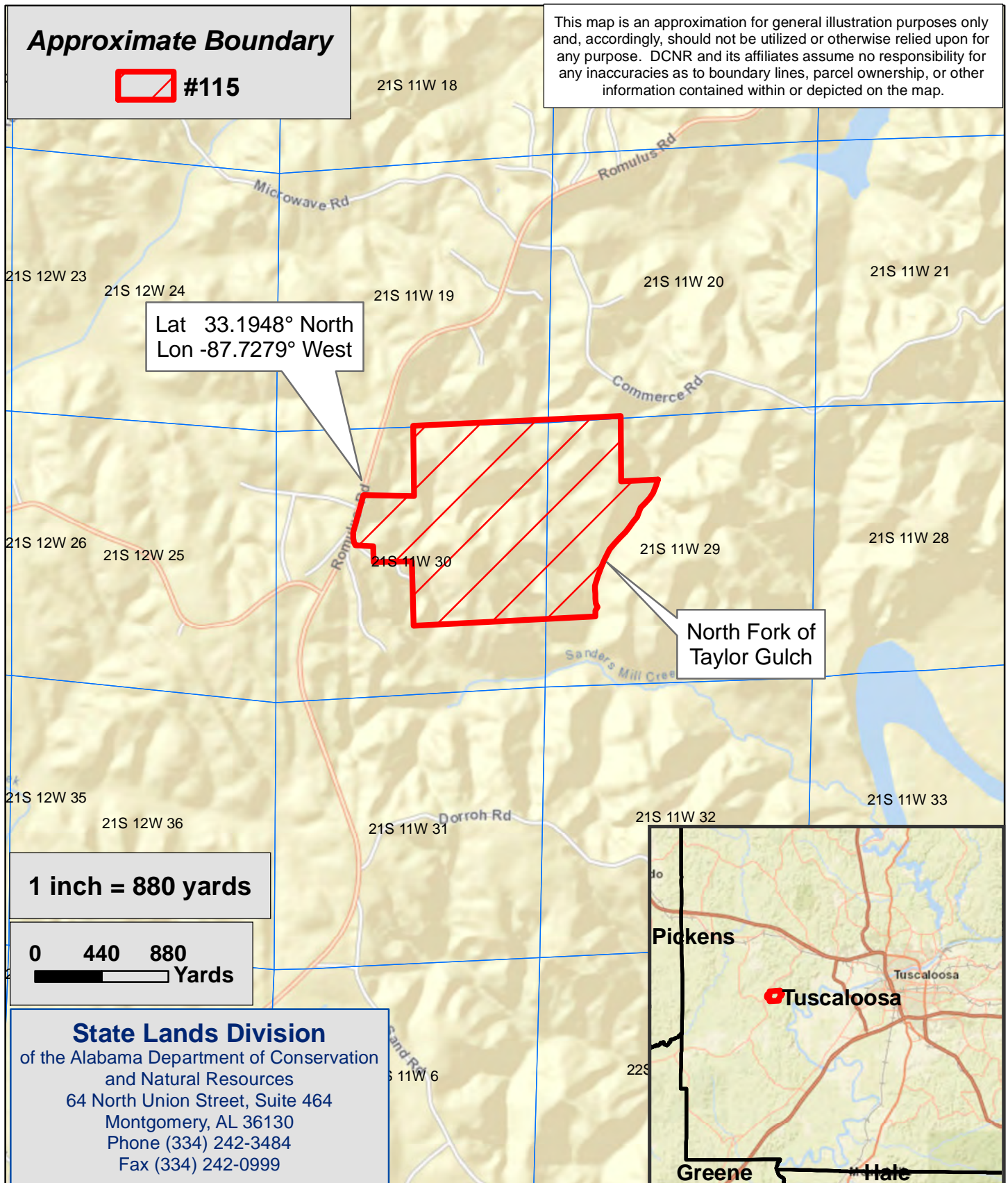


Approximate Boundary



#115

This map is an approximation for general illustration purposes only and, accordingly, should not be utilized or otherwise relied upon for any purpose. DCNR and its affiliates assume no responsibility for any inaccuracies as to boundary lines, parcel ownership, or other information contained within or depicted on the map.



Lat 33.1948° North
Lon -87.7279° West

North Fork of
Taylor Gulch

1 inch = 880 yards

0 440 880
Yards

State Lands Division

of the Alabama Department of Conservation
and Natural Resources
64 North Union Street, Suite 464
Montgomery, AL 36130
Phone (334) 242-3484
Fax (334) 242-0999

State Lands Division - 2025-2030 Hunting Lease Bid Map

#116 - Walker County Approximately 40 ± Acres *NO PUBLIC ACCESS*



Approximate Boundary



#116

This map is an approximation for general illustration purposes only and, accordingly, should not be utilized or otherwise relied upon for any purpose. DCNR and its affiliates assume no responsibility for any inaccuracies as to boundary lines, parcel ownership, or other information contained within or depicted on the map.

12S 9W 14

Lat 33.9870° North
Lon -87.4529° West

12S 9W 22

12S 9W 23

12S 9W 24

ings Rd

New Oak Grove Rd

Twin Valley Rd

Popular Springs Rd

Blackwater Creek

1 inch = 440 yards

0 440 880
Yards

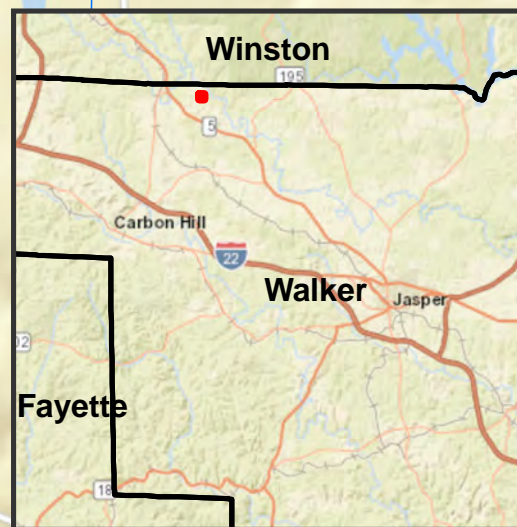
State Lands Division

of the Alabama Department of Conservation
and Natural Resources
64 North Union Street, Suite 464
Montgomery, AL 36130
Phone (334) 242-3484
Fax (334) 242-0999

12S 9W 26

Busby Church Rd

Highway 5



State Lands Division - 2025-2030 Hunting Lease Bid Map

#117 - Walker County Approximately 40 ± Acres *NO PUBLIC ACCESS*

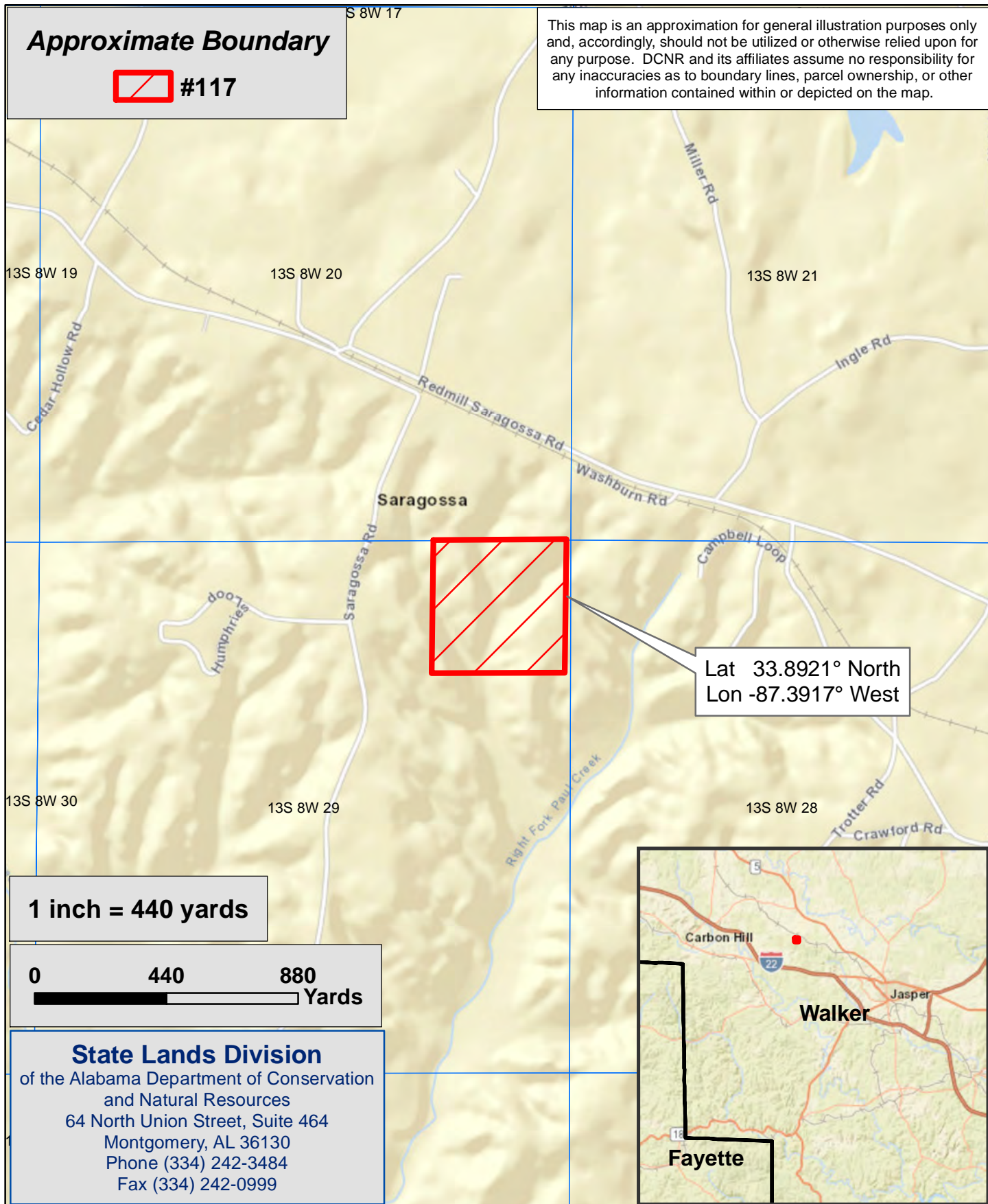


Approximate Boundary



#117

This map is an approximation for general illustration purposes only and, accordingly, should not be utilized or otherwise relied upon for any purpose. DCNR and its affiliates assume no responsibility for any inaccuracies as to boundary lines, parcel ownership, or other information contained within or depicted on the map.



1 inch = 440 yards

0 440 880
Yards

State Lands Division

of the Alabama Department of Conservation
and Natural Resources
64 North Union Street, Suite 464
Montgomery, AL 36130
Phone (334) 242-3484
Fax (334) 242-0999

State Lands Division - 2025-2030 Hunting Lease Bid Map

#118 - Walker County Approximately 34 ± Acres *NO PUBLIC ACCESS*



Approximate Boundary



This map is an approximation for general illustration purposes only and, accordingly, should not be utilized or otherwise relied upon for any purpose. DCNR and its affiliates assume no responsibility for any inaccuracies as to boundary lines, parcel ownership, or other information contained within or depicted on the map.

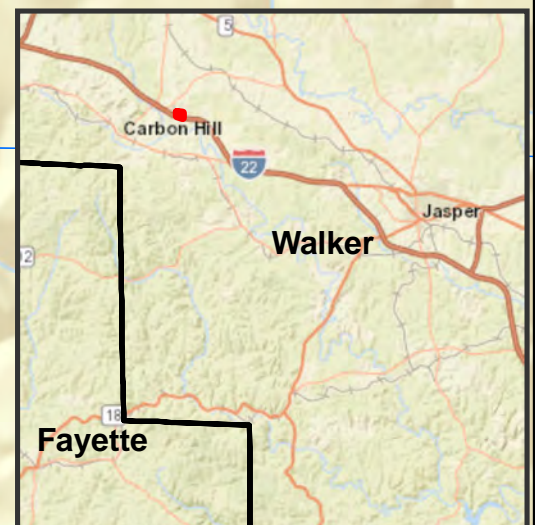


1 inch = 440 yards

0 440 880
Yards

State Lands Division

of the Alabama Department of Conservation
and Natural Resources
64 North Union Street, Suite 464
Montgomery, AL 36130
Phone (334) 242-3484
Fax (334) 242-0999



State Lands Division - 2025-2030 Hunting Lease Bid Map

#119 - Walker County Approximately 83 ± Acres *NO PUBLIC ACCESS*



Approximate Boundary



This map is an approximation for general illustration purposes only and, accordingly, should not be utilized or otherwise relied upon for any purpose. DCNR and its affiliates assume no responsibility for any inaccuracies as to boundary lines, parcel ownership, or other information contained within or depicted on the map.

Lat 33.9305° North
Lon -87.4575° West

13S 9W 10

13S 9W 11

13S 9W 12

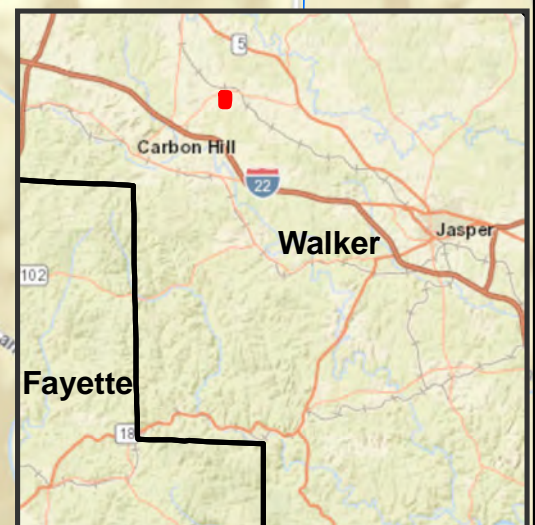
13S 9W 14

1 inch = 440 yards

0 440 880
Yards

State Lands Division

of the Alabama Department of Conservation
and Natural Resources
64 North Union Street, Suite 464
Montgomery, AL 36130
Phone (334) 242-3484
Fax (334) 242-0999



State Lands Division - 2025-2030 Hunting Lease Bid Map

#120 - Walker County

Approximately 207 ± Acres

NO PUBLIC ACCESS

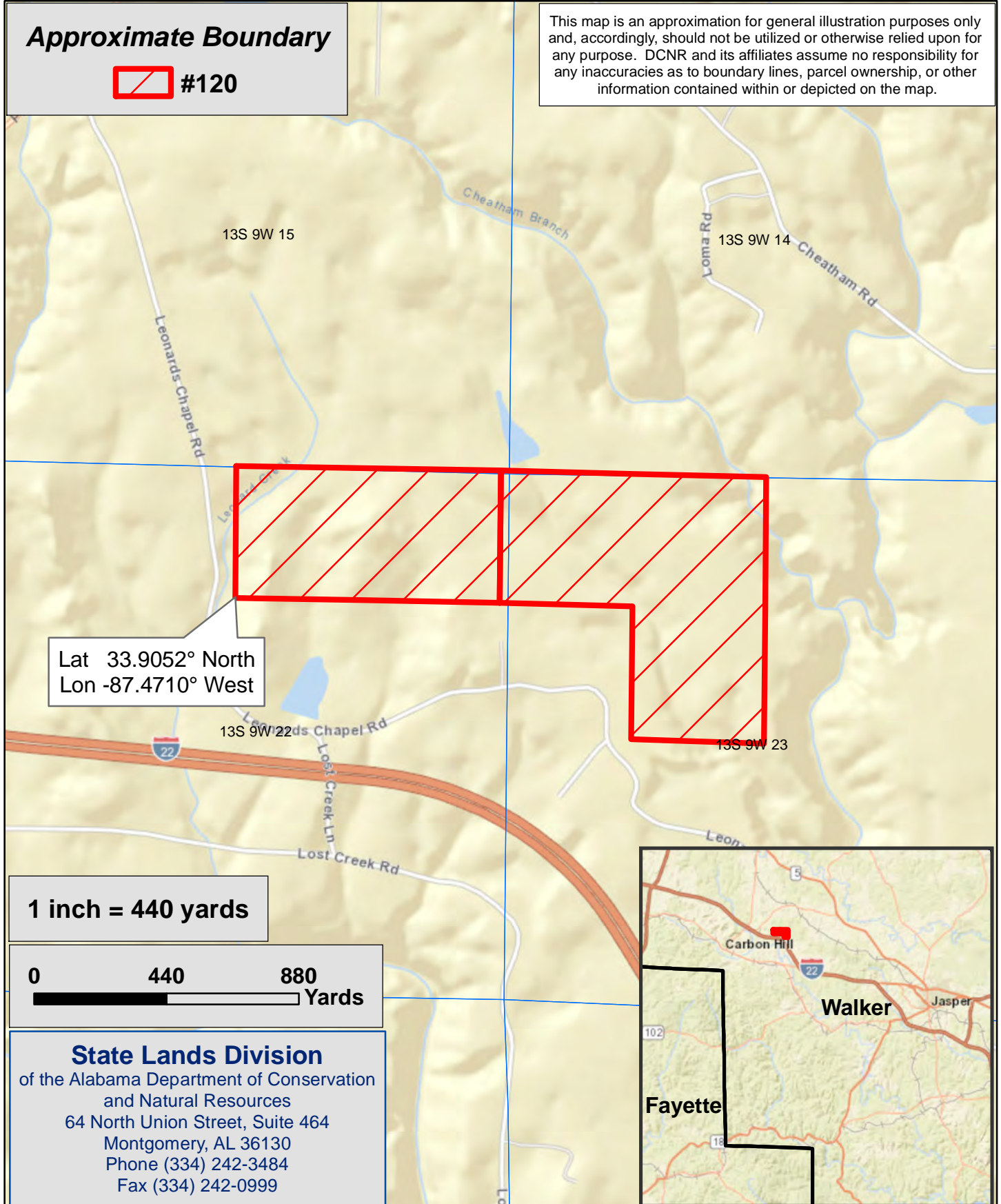


Approximate Boundary



#120

This map is an approximation for general illustration purposes only and, accordingly, should not be utilized or otherwise relied upon for any purpose. DCNR and its affiliates assume no responsibility for any inaccuracies as to boundary lines, parcel ownership, or other information contained within or depicted on the map.



State Lands Division - 2025-2030 Hunting Lease Bid Map

#121 - Walker County Approximately 75 ± Acres *NO PUBLIC ACCESS*

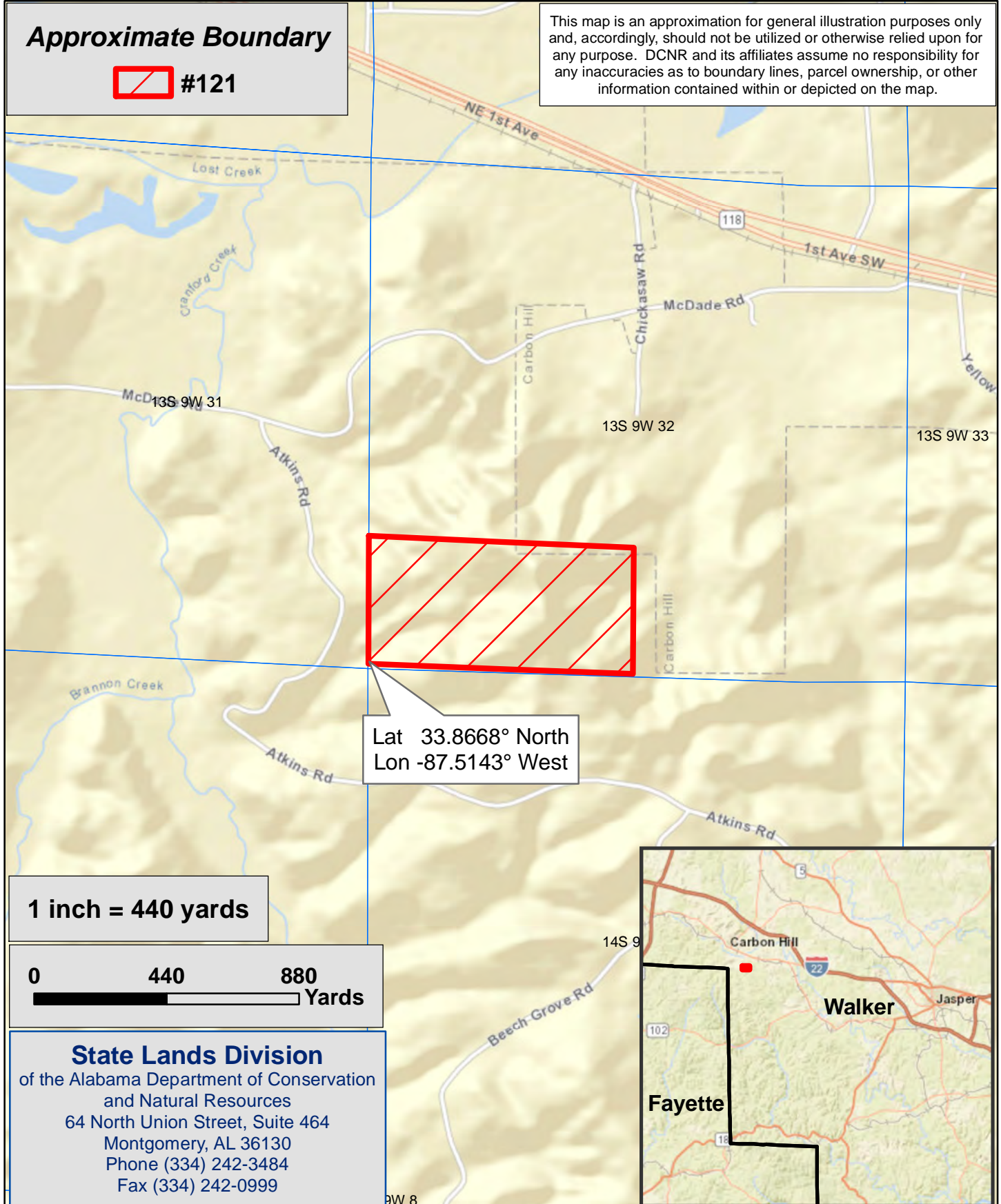


Approximate Boundary



#121

This map is an approximation for general illustration purposes only and, accordingly, should not be utilized or otherwise relied upon for any purpose. DCNR and its affiliates assume no responsibility for any inaccuracies as to boundary lines, parcel ownership, or other information contained within or depicted on the map.



1 inch = 440 yards

0 440 880
Yards

State Lands Division

of the Alabama Department of Conservation
and Natural Resources
64 North Union Street, Suite 464
Montgomery, AL 36130
Phone (334) 242-3484
Fax (334) 242-0999

State Lands Division - 2025-2030 Hunting Lease Bid Map

#122 - Walker County

Approximately 120 ± Acres

NO PUBLIC ACCESS



Approximate Boundary



#122

This map is an approximation for general illustration purposes only and, accordingly, should not be utilized or otherwise relied upon for any purpose. DCNR and its affiliates assume no responsibility for any inaccuracies as to boundary lines, parcel ownership, or other information contained within or depicted on the map.

12S 10W 35

12S 10W 36

12S 9W 31

Lat 33.9551° North
Lon -87.5446° West

13S 10W 2

13S 10W 1

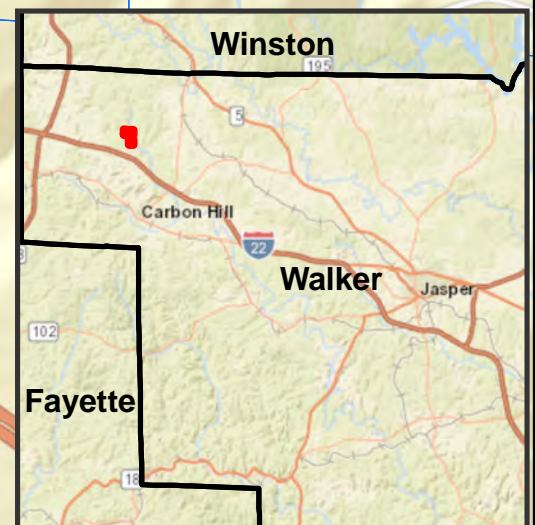
13S 9W 6

1 inch = 440 yards

0 440 880
Yards

State Lands Division

of the Alabama Department of Conservation
and Natural Resources
64 North Union Street, Suite 464
Montgomery, AL 36130
Phone (334) 242-3484
Fax (334) 242-0999



State Lands Division - 2025-2030 Hunting Lease Bid Map

#123 - Walker County

Approximately 320 ± Acres

NO PUBLIC ACCESS



Approximate Boundary



This map is an approximation for general illustration purposes only and, accordingly, should not be utilized or otherwise relied upon for any purpose. DCNR and its affiliates assume no responsibility for any inaccuracies as to boundary lines, parcel ownership, or other information contained within or depicted on the map.

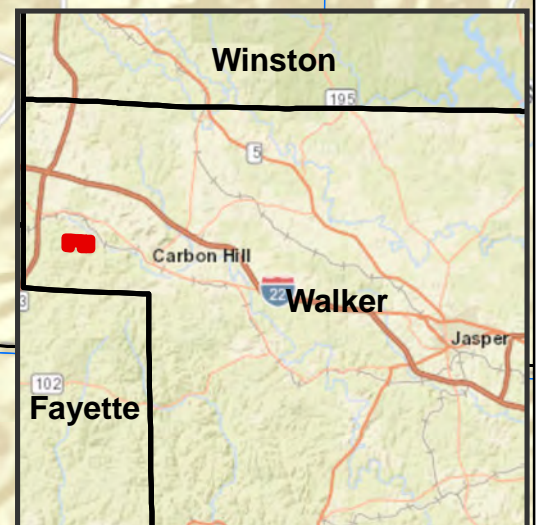
Lat 33.9068° North
Lon -87.5999° West

1 inch = 880 yards

0 440 880
Yards

State Lands Division

of the Alabama Department of Conservation
and Natural Resources
64 North Union Street, Suite 464
Montgomery, AL 36130
Phone (334) 242-3484
Fax (334) 242-0999



State Lands Division - 2025-2030 Hunting Lease Bid Map

#124 - Walker County Approximately 40 ± Acres *NO PUBLIC ACCESS*

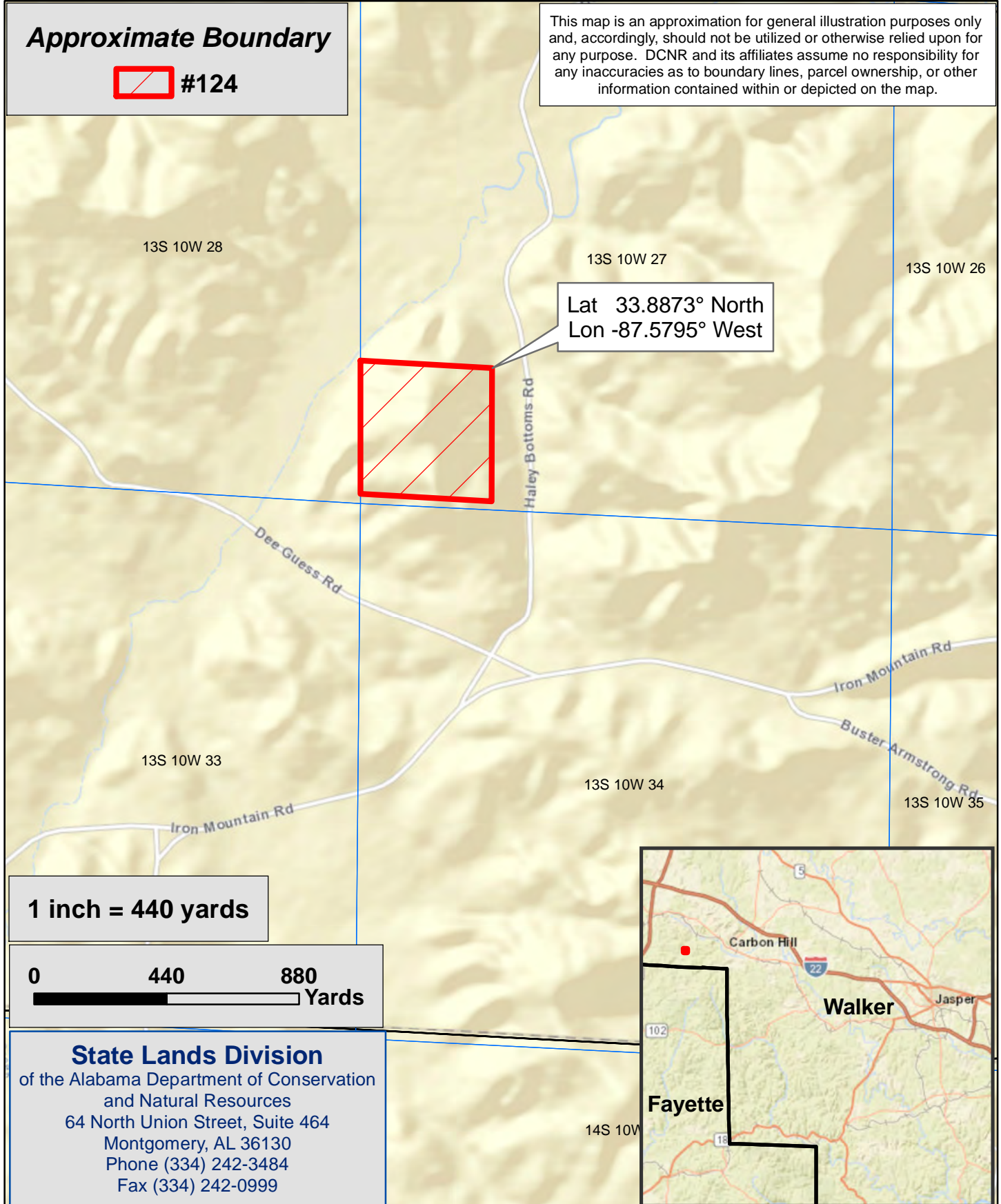


Approximate Boundary



#124

This map is an approximation for general illustration purposes only and, accordingly, should not be utilized or otherwise relied upon for any purpose. DCNR and its affiliates assume no responsibility for any inaccuracies as to boundary lines, parcel ownership, or other information contained within or depicted on the map.



State Lands Division - 2025-2030 Hunting Lease Bid Map

#125 - Walker County

Approximately 121 ± Acres

NO PUBLIC ACCESS

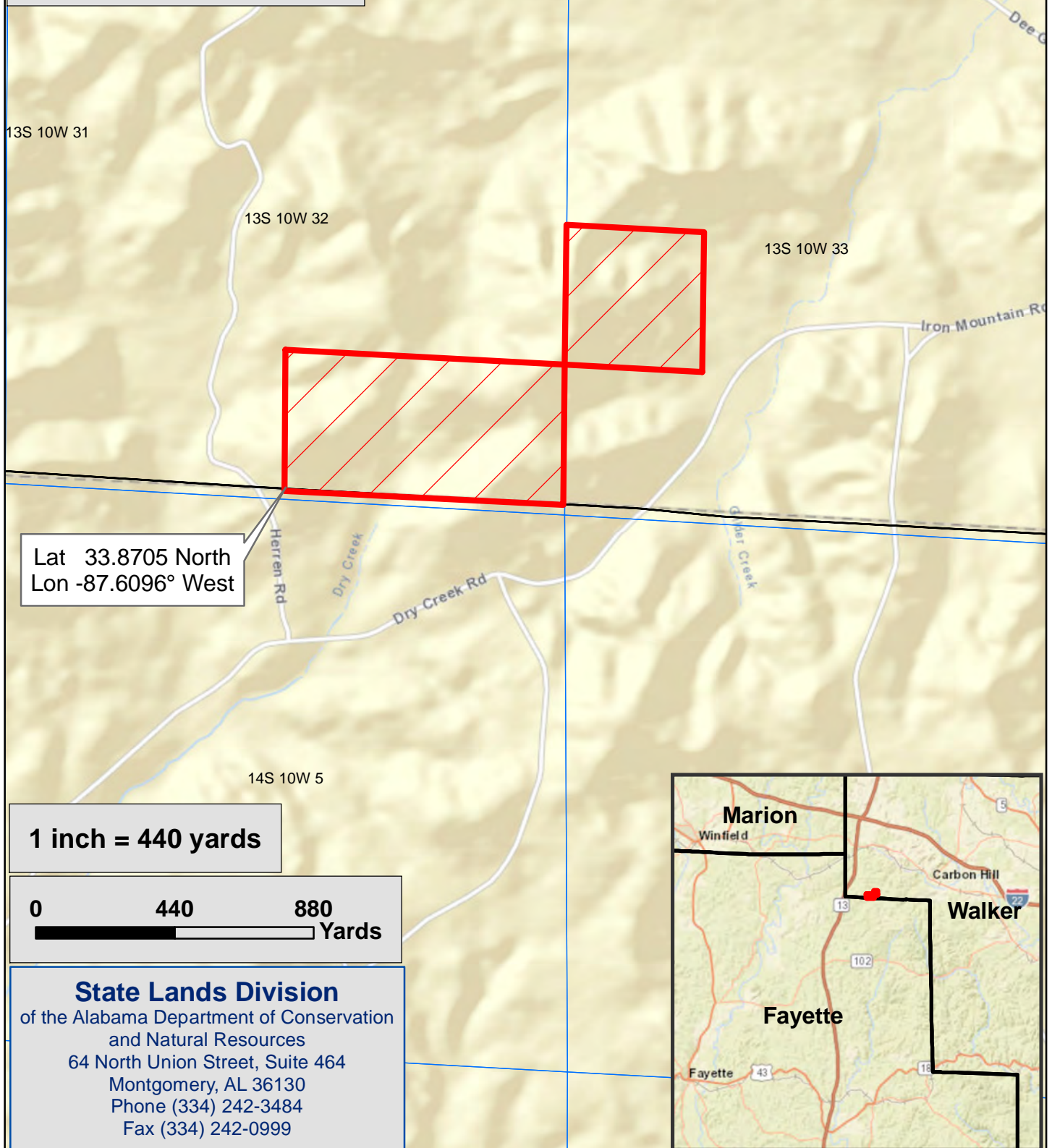


Approximate Boundary



#125

This map is an approximation for general illustration purposes only and, accordingly, should not be utilized or otherwise relied upon for any purpose. DCNR and its affiliates assume no responsibility for any inaccuracies as to boundary lines, parcel ownership, or other information contained within or depicted on the map.



Lat 33.8705 North
Lon -87.6096° West

1 inch = 440 yards

0 440 880
Yards

State Lands Division

of the Alabama Department of Conservation
and Natural Resources
64 North Union Street, Suite 464
Montgomery, AL 36130
Phone (334) 242-3484
Fax (334) 242-0999

State Lands Division - 2025-2030 Hunting Lease Bid Map

#126 - Walker County Approximately 40 ± Acres *NO PUBLIC ACCESS*

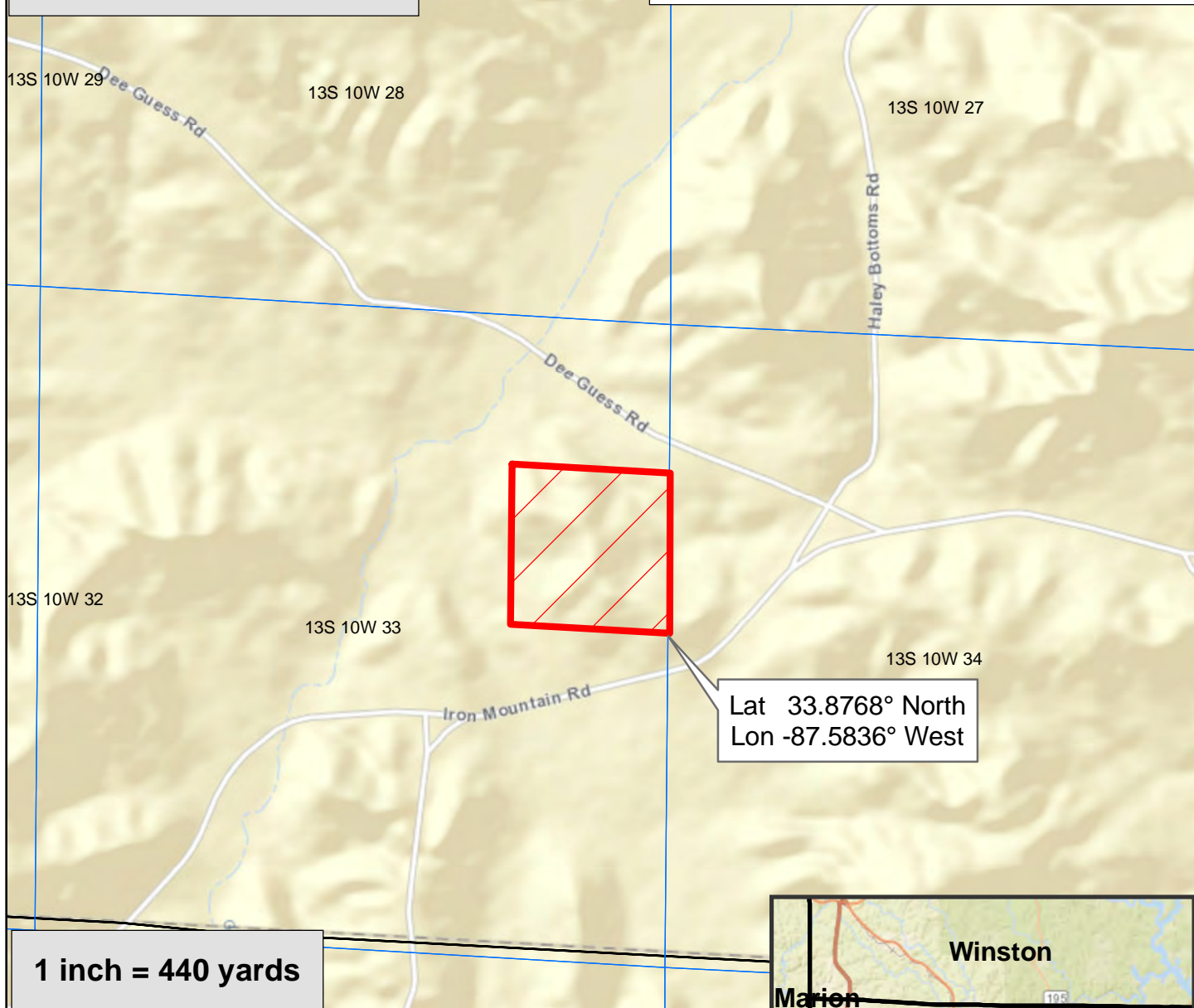


Approximate Boundary



#126

This map is an approximation for general illustration purposes only and, accordingly, should not be utilized or otherwise relied upon for any purpose. DCNR and its affiliates assume no responsibility for any inaccuracies as to boundary lines, parcel ownership, or other information contained within or depicted on the map.

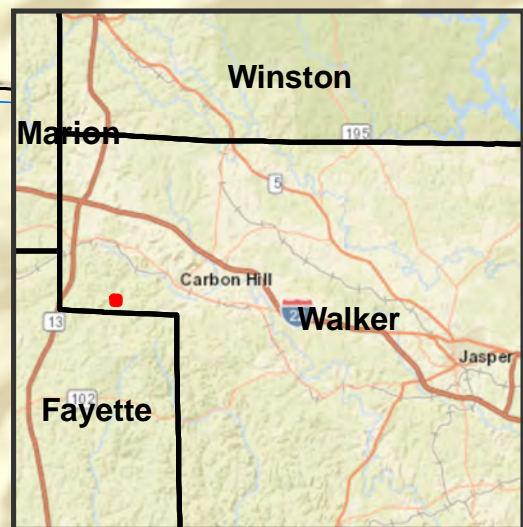


1 inch = 440 yards

0 440 880
Yards

State Lands Division

of the Alabama Department of Conservation
and Natural Resources
64 North Union Street, Suite 464
Montgomery, AL 36130
Phone (334) 242-3484
Fax (334) 242-0999



State Lands Division - 2025-2030 Hunting Lease Bid Map

#127 - Walker County Approximately 40 ± Acres *NO PUBLIC ACCESS*

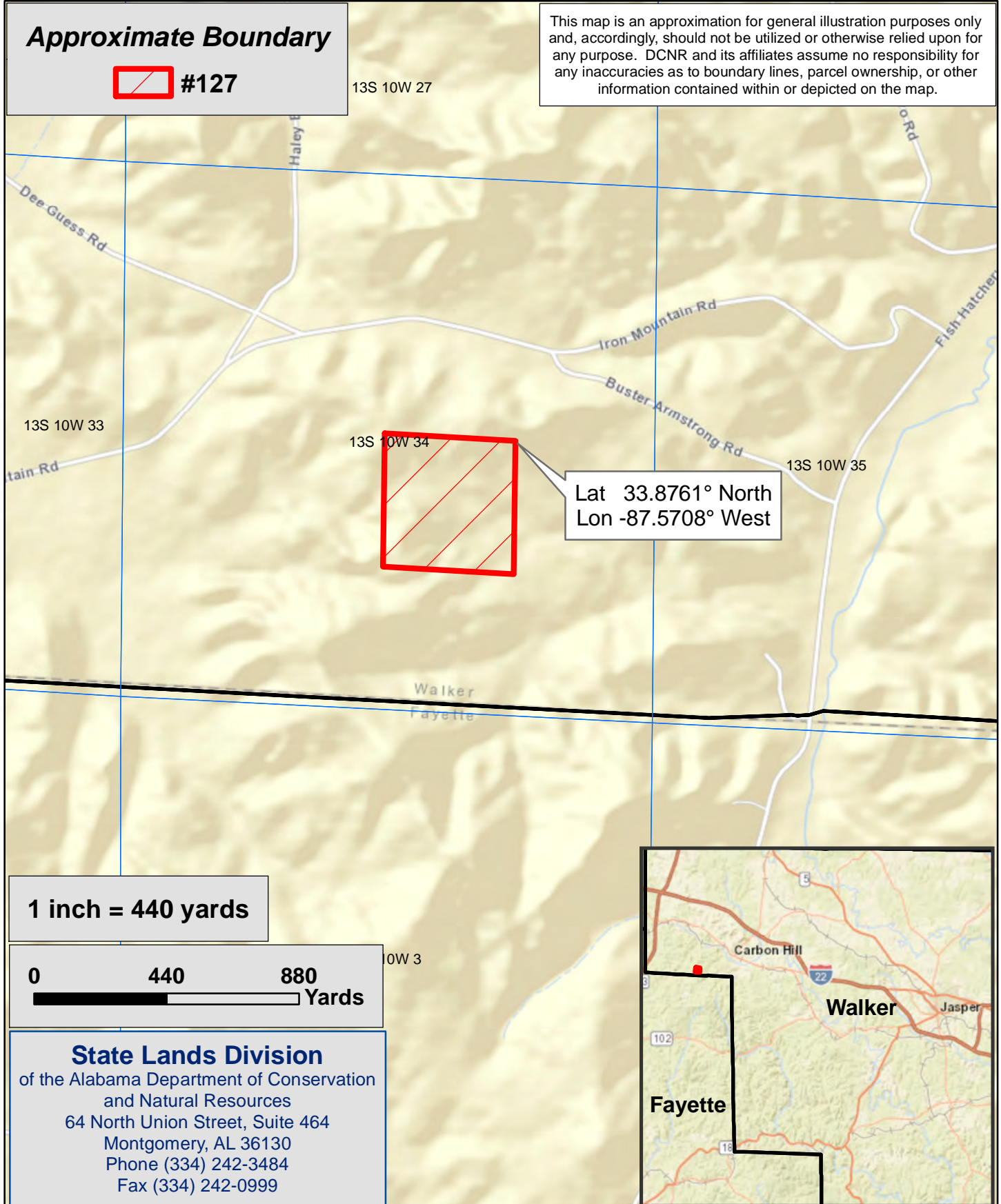


Approximate Boundary



#127

This map is an approximation for general illustration purposes only and, accordingly, should not be utilized or otherwise relied upon for any purpose. DCNR and its affiliates assume no responsibility for any inaccuracies as to boundary lines, parcel ownership, or other information contained within or depicted on the map.

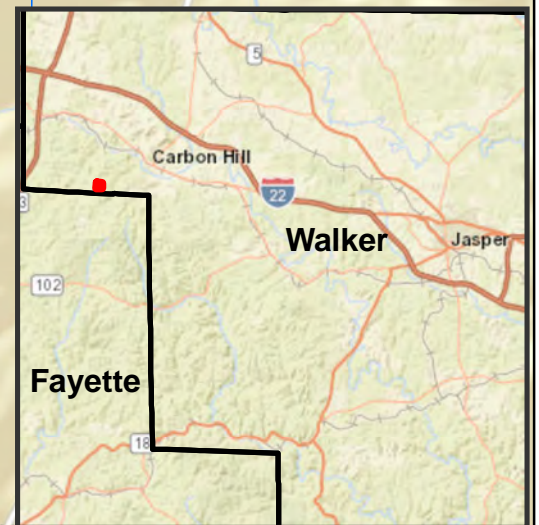


1 inch = 440 yards

0 440 880 Yards

State Lands Division

of the Alabama Department of Conservation
and Natural Resources
64 North Union Street, Suite 464
Montgomery, AL 36130
Phone (334) 242-3484
Fax (334) 242-0999



State Lands Division - 2025-2030 Hunting Lease Bid Map

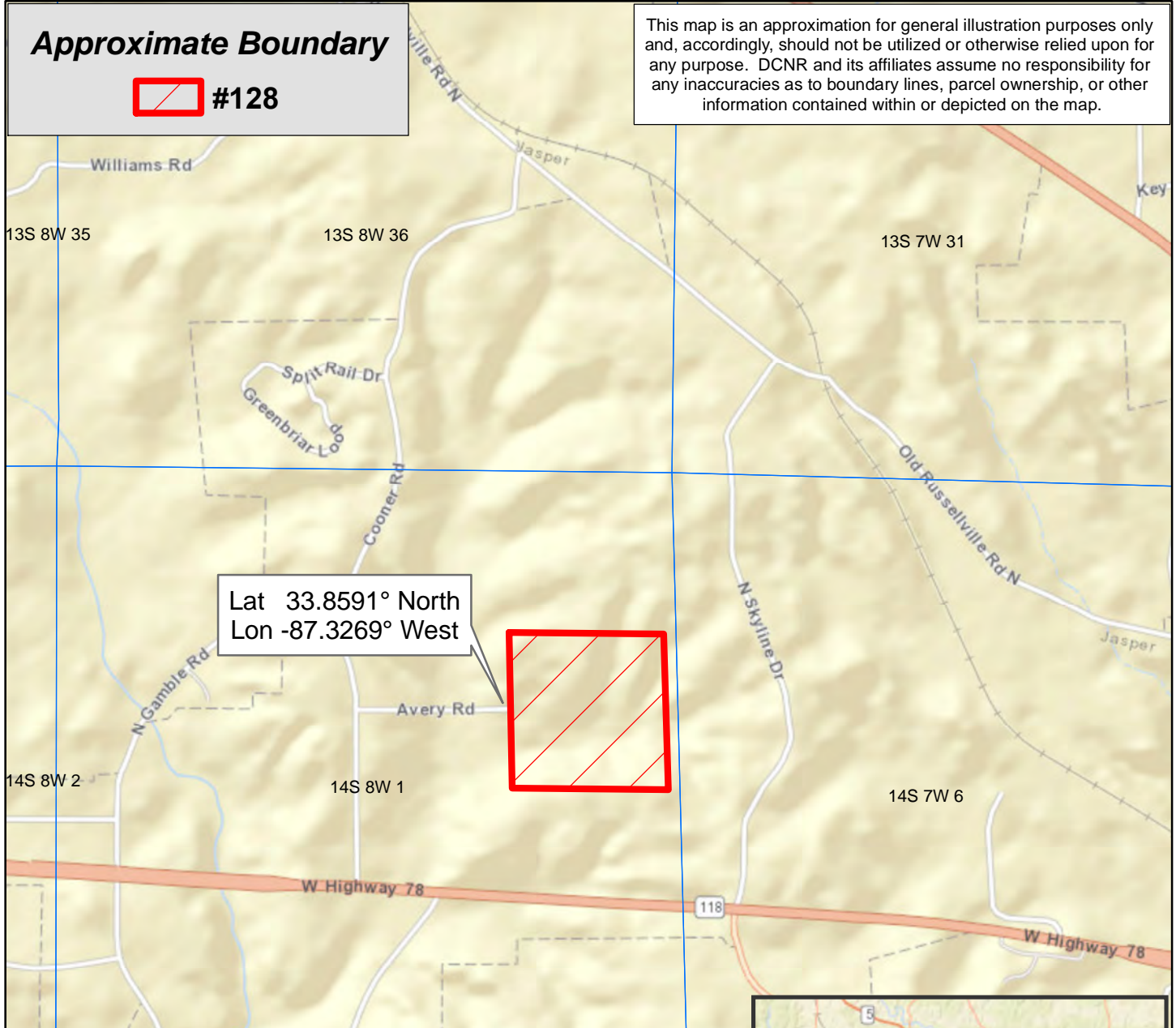
#128 - Walker County Approximately 40 ± Acres *NO PUBLIC ACCESS*



Approximate Boundary



This map is an approximation for general illustration purposes only and, accordingly, should not be utilized or otherwise relied upon for any purpose. DCNR and its affiliates assume no responsibility for any inaccuracies as to boundary lines, parcel ownership, or other information contained within or depicted on the map.

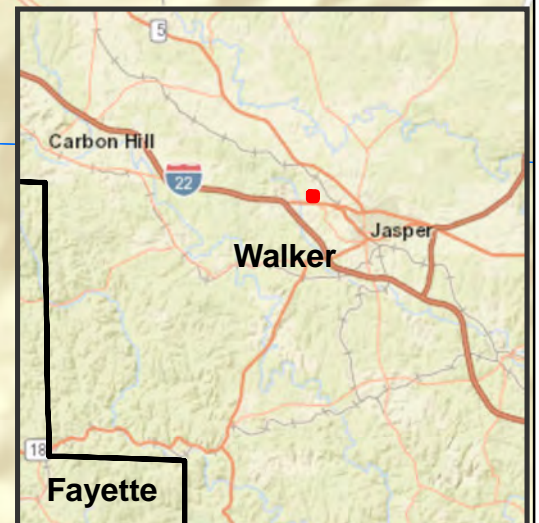


1 inch = 440 yards

0 440 880
Yards

State Lands Division

of the Alabama Department of Conservation
and Natural Resources
64 North Union Street, Suite 464
Montgomery, AL 36130
Phone (334) 242-3484
Fax (334) 242-0999



State Lands Division - 2025-2030 Hunting Lease Bid Map

#129 - Walker County Approximately 40 ± Acres *NO PUBLIC ACCESS*



Approximate Boundary



This map is an approximation for general illustration purposes only and, accordingly, should not be utilized or otherwise relied upon for any purpose. DCNR and its affiliates assume no responsibility for any inaccuracies as to boundary lines, parcel ownership, or other information contained within or depicted on the map.

14S 8W 4

14S 8W 3

14S 8W 2

Lat 33.8426° North
Lon -87.3582° West

14S 8W 9

14S 8W 10

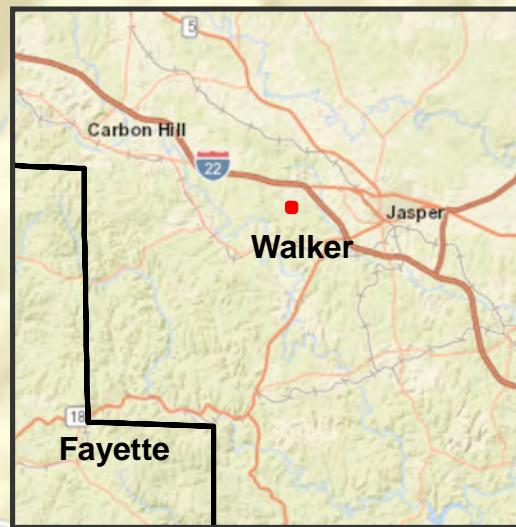
14S 8W 11

1 inch = 440 yards

0 440 880
Yards

State Lands Division

of the Alabama Department of Conservation
and Natural Resources
64 North Union Street, Suite 464
Montgomery, AL 36130
Phone (334) 242-3484
Fax (334) 242-0999



State Lands Division - 2025-2030 Hunting Lease Bid Map

#130 - Walker County

Approximately 200 ± Acres

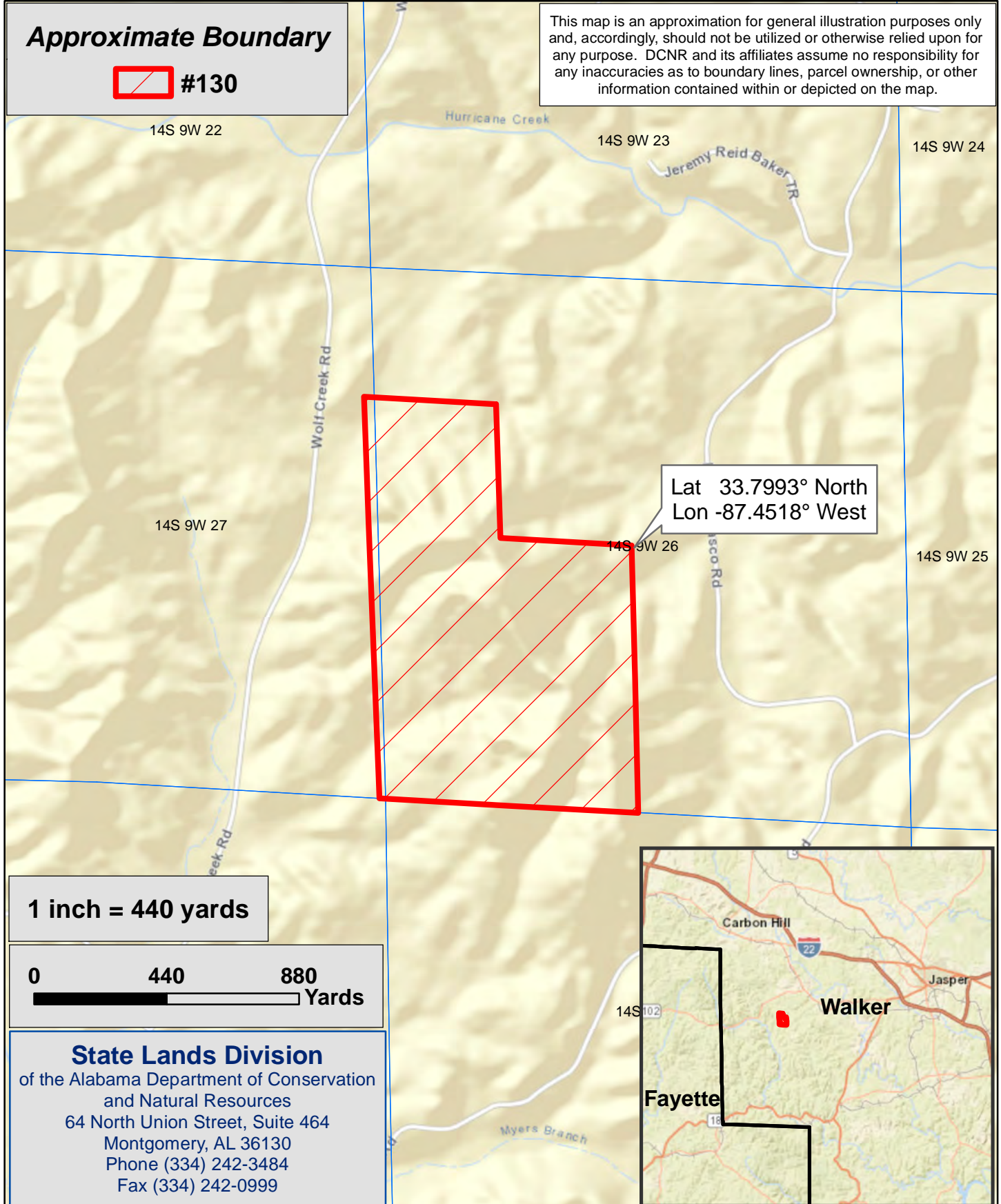
NO PUBLIC ACCESS



Approximate Boundary



This map is an approximation for general illustration purposes only and, accordingly, should not be utilized or otherwise relied upon for any purpose. DCNR and its affiliates assume no responsibility for any inaccuracies as to boundary lines, parcel ownership, or other information contained within or depicted on the map.



1 inch = 440 yards

0 440 880
Yards

State Lands Division

of the Alabama Department of Conservation
and Natural Resources
64 North Union Street, Suite 464
Montgomery, AL 36130
Phone (334) 242-3484
Fax (334) 242-0999

State Lands Division - 2025-2030 Hunting Lease Bid Map

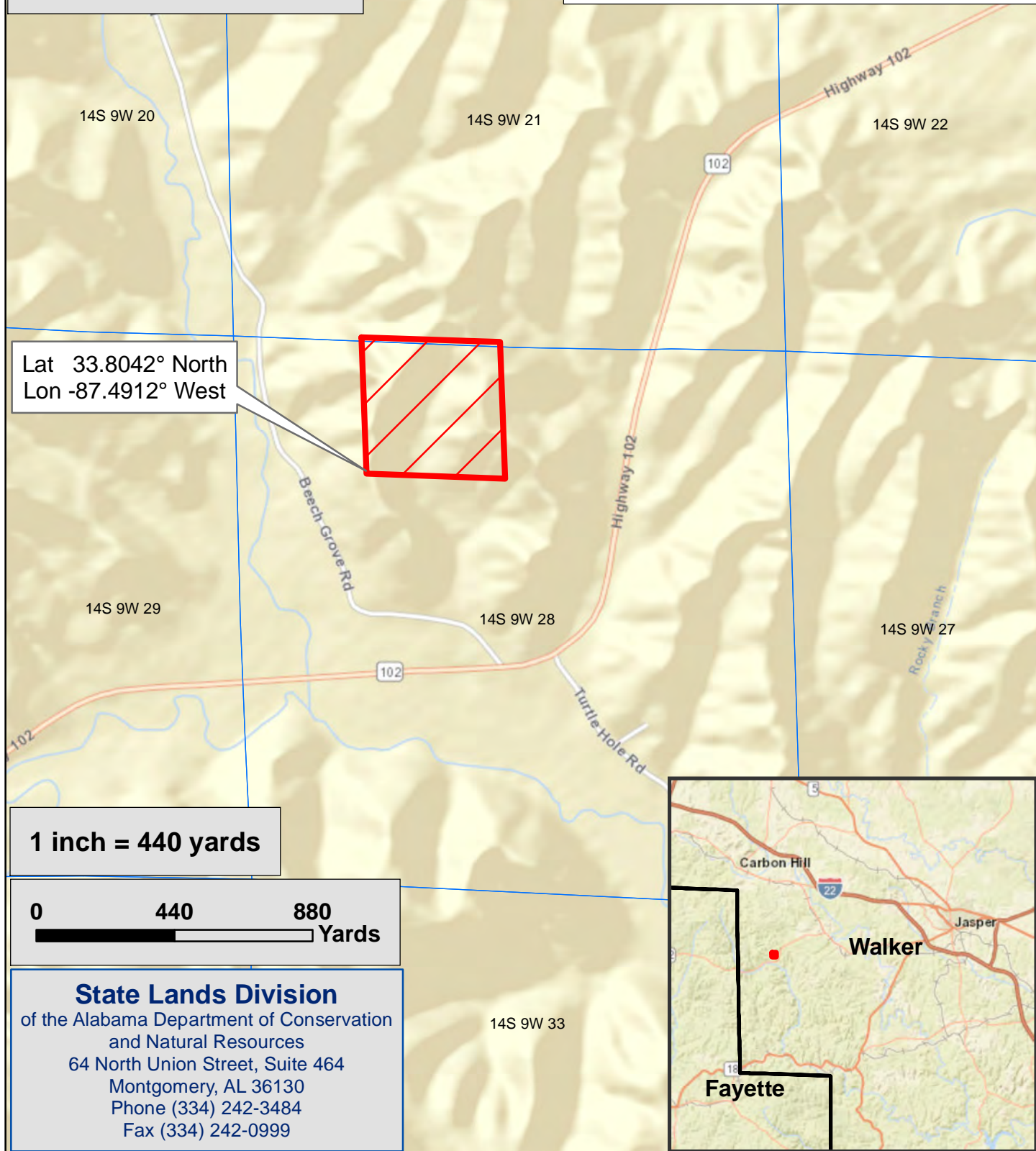
#131 - Walker County
Approximately 40 ± Acres
NO PUBLIC ACCESS



Approximate Boundary



This map is an approximation for general illustration purposes only and, accordingly, should not be utilized or otherwise relied upon for any purpose. DCNR and its affiliates assume no responsibility for any inaccuracies as to boundary lines, parcel ownership, or other information contained within or depicted on the map.



State Lands Division - 2025-2030 Hunting Lease Bid Map

#132 - Walker County Approximately 360 ± Acres *NO PUBLIC ACCESS*

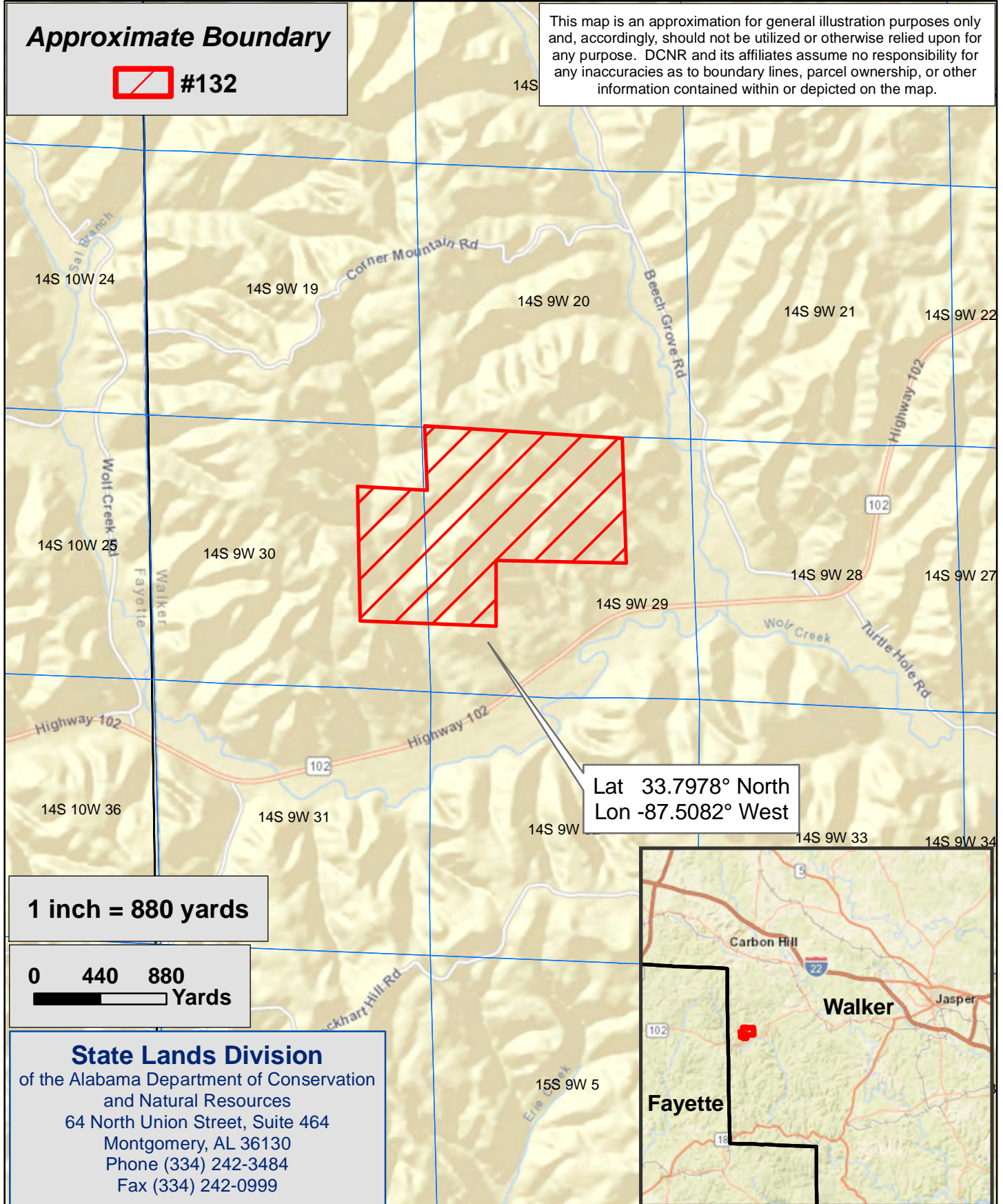


Approximate Boundary



#132

This map is an approximation for general illustration purposes only and, accordingly, should not be utilized or otherwise relied upon for any purpose. DCNR and its affiliates assume no responsibility for any inaccuracies as to boundary lines, parcel ownership, or other information contained within or depicted on the map.



State Lands Division - 2025-2030 Hunting Lease Bid Map

#133 - Walker County

Approximately 398 ± Acres

NO PUBLIC ACCESS

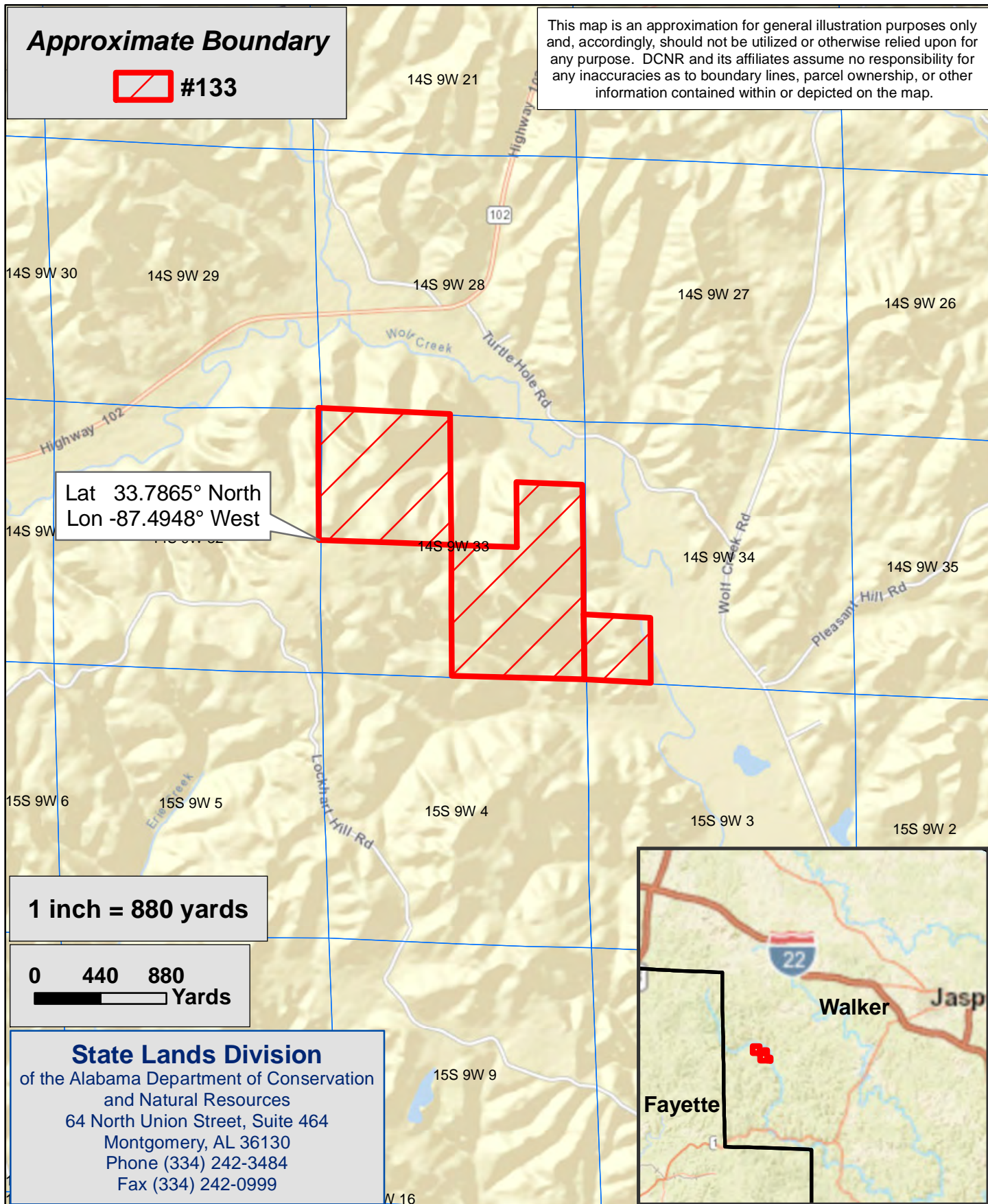


Approximate Boundary



#133

This map is an approximation for general illustration purposes only and, accordingly, should not be utilized or otherwise relied upon for any purpose. DCNR and its affiliates assume no responsibility for any inaccuracies as to boundary lines, parcel ownership, or other information contained within or depicted on the map.



Lat 33.7865° North
Lon -87.4948° West

1 inch = 880 yards

0 440 880
Yards

State Lands Division

of the Alabama Department of Conservation
and Natural Resources
64 North Union Street, Suite 464
Montgomery, AL 36130
Phone (334) 242-3484
Fax (334) 242-0999

State Lands Division - 2025-2030 Hunting Lease Bid Map

#134 - Walker County

Approximately 242 ± Acres

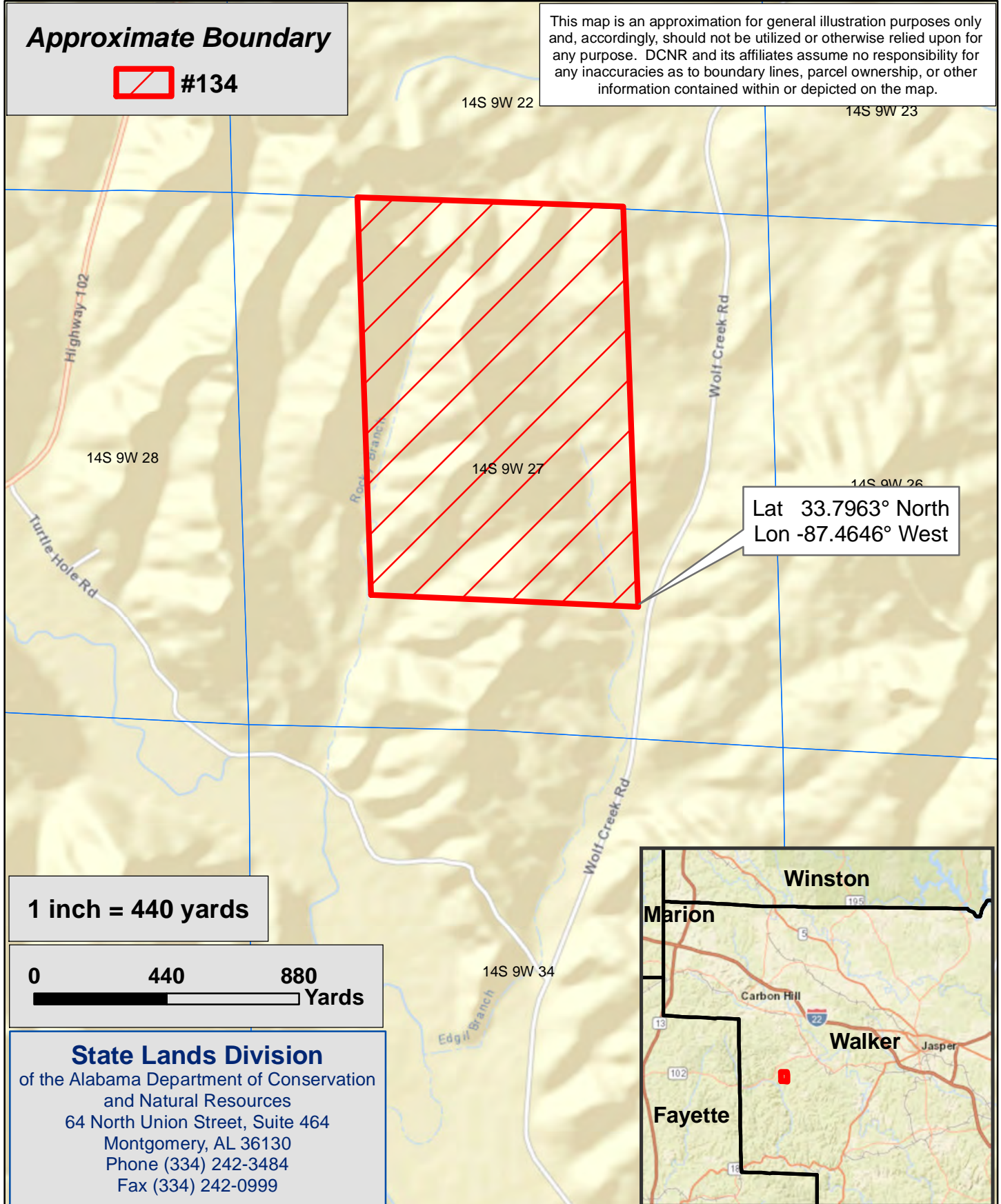
NO PUBLIC ACCESS



Approximate Boundary



This map is an approximation for general illustration purposes only and, accordingly, should not be utilized or otherwise relied upon for any purpose. DCNR and its affiliates assume no responsibility for any inaccuracies as to boundary lines, parcel ownership, or other information contained within or depicted on the map.



1 inch = 440 yards

0 440 880
Yards

State Lands Division

of the Alabama Department of Conservation
and Natural Resources
64 North Union Street, Suite 464
Montgomery, AL 36130
Phone (334) 242-3484
Fax (334) 242-0999

State Lands Division - 2025-2030 Hunting Lease Bid Map

#135 - Walker County Approximately 40 ± Acres *NO PUBLIC ACCESS*

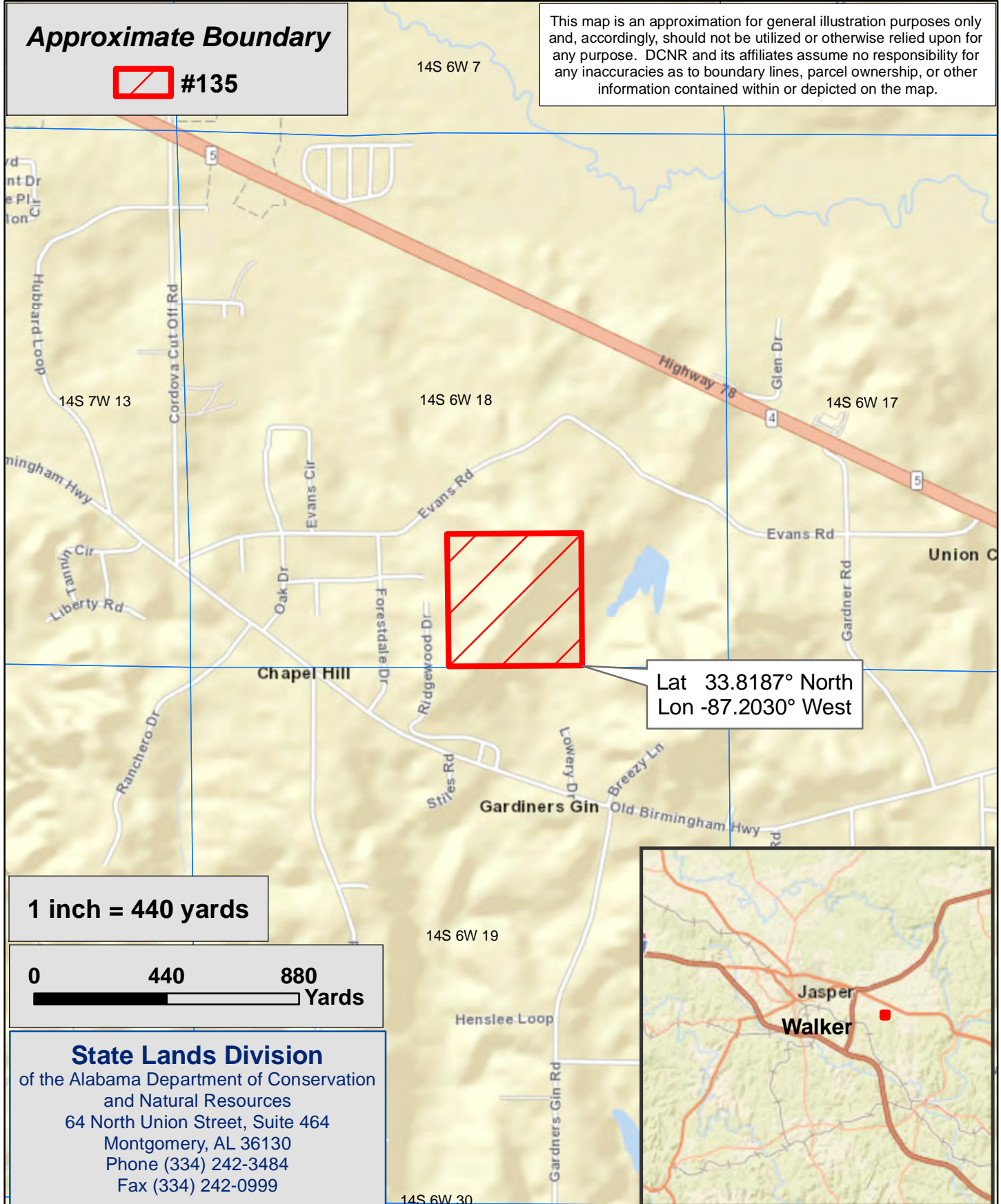


Approximate Boundary



#135

This map is an approximation for general illustration purposes only and, accordingly, should not be utilized or otherwise relied upon for any purpose. DCNR and its affiliates assume no responsibility for any inaccuracies as to boundary lines, parcel ownership, or other information contained within or depicted on the map.



State Lands Division - 2025-2030 Hunting Lease Bid Map

#136 - Washington County

Approximately 536 ± Acres

NO PUBLIC ACCESS

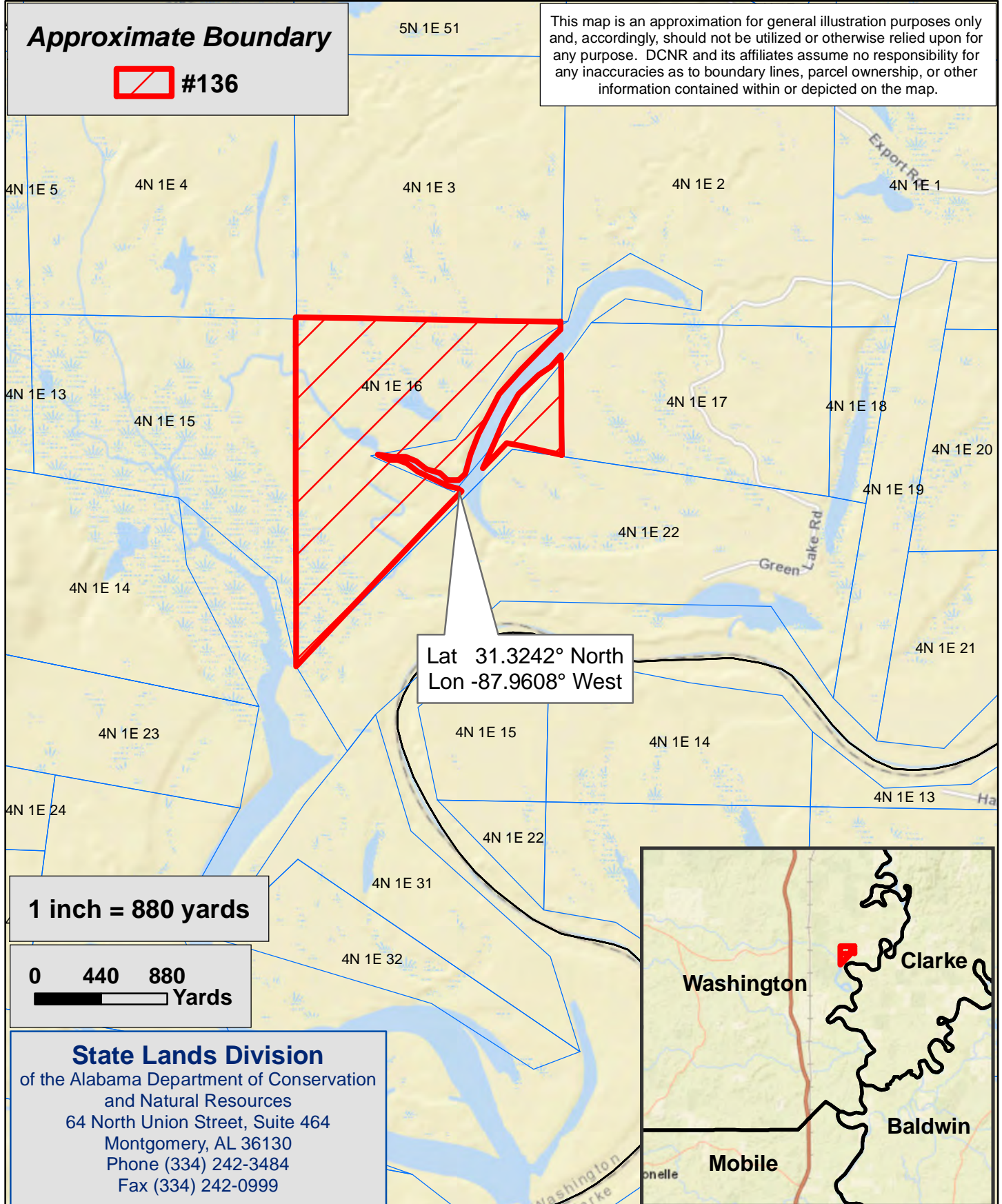


Approximate Boundary



#136

This map is an approximation for general illustration purposes only and, accordingly, should not be utilized or otherwise relied upon for any purpose. DCNR and its affiliates assume no responsibility for any inaccuracies as to boundary lines, parcel ownership, or other information contained within or depicted on the map.

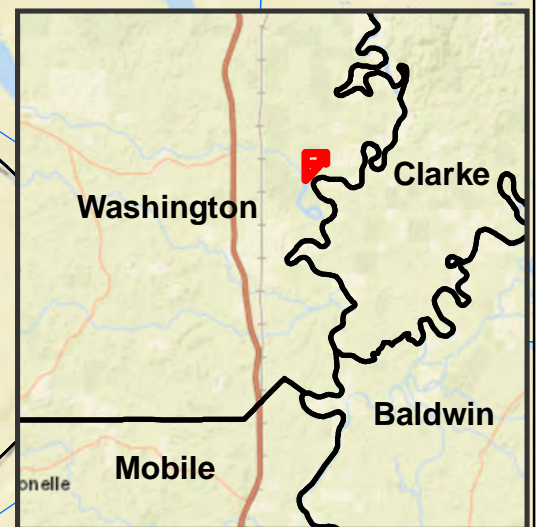


1 inch = 880 yards

0 440 880
Yards

State Lands Division

of the Alabama Department of Conservation
and Natural Resources
64 North Union Street, Suite 464
Montgomery, AL 36130
Phone (334) 242-3484
Fax (334) 242-0999



State Lands Division - 2025-2030 Hunting Lease Bid Map

#137 - Washington County

Approximately 640 ± Acres

NO PUBLIC ACCESS

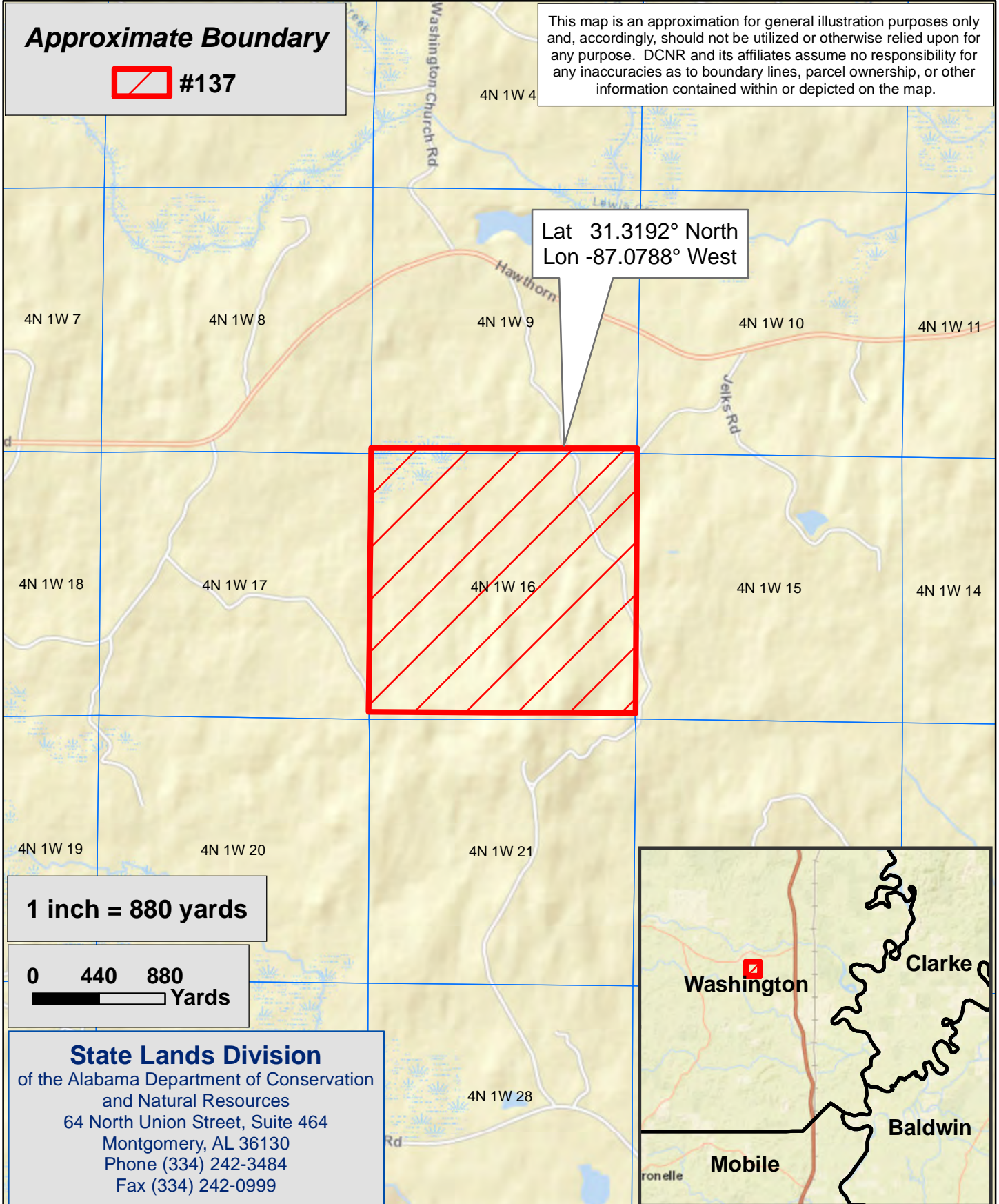


Approximate Boundary



This map is an approximation for general illustration purposes only and, accordingly, should not be utilized or otherwise relied upon for any purpose. DCNR and its affiliates assume no responsibility for any inaccuracies as to boundary lines, parcel ownership, or other information contained within or depicted on the map.

Lat 31.3192° North
Lon -87.0788° West



1 inch = 880 yards

0 440 880
Yards

State Lands Division

of the Alabama Department of Conservation
and Natural Resources
64 North Union Street, Suite 464
Montgomery, AL 36130
Phone (334) 242-3484
Fax (334) 242-0999

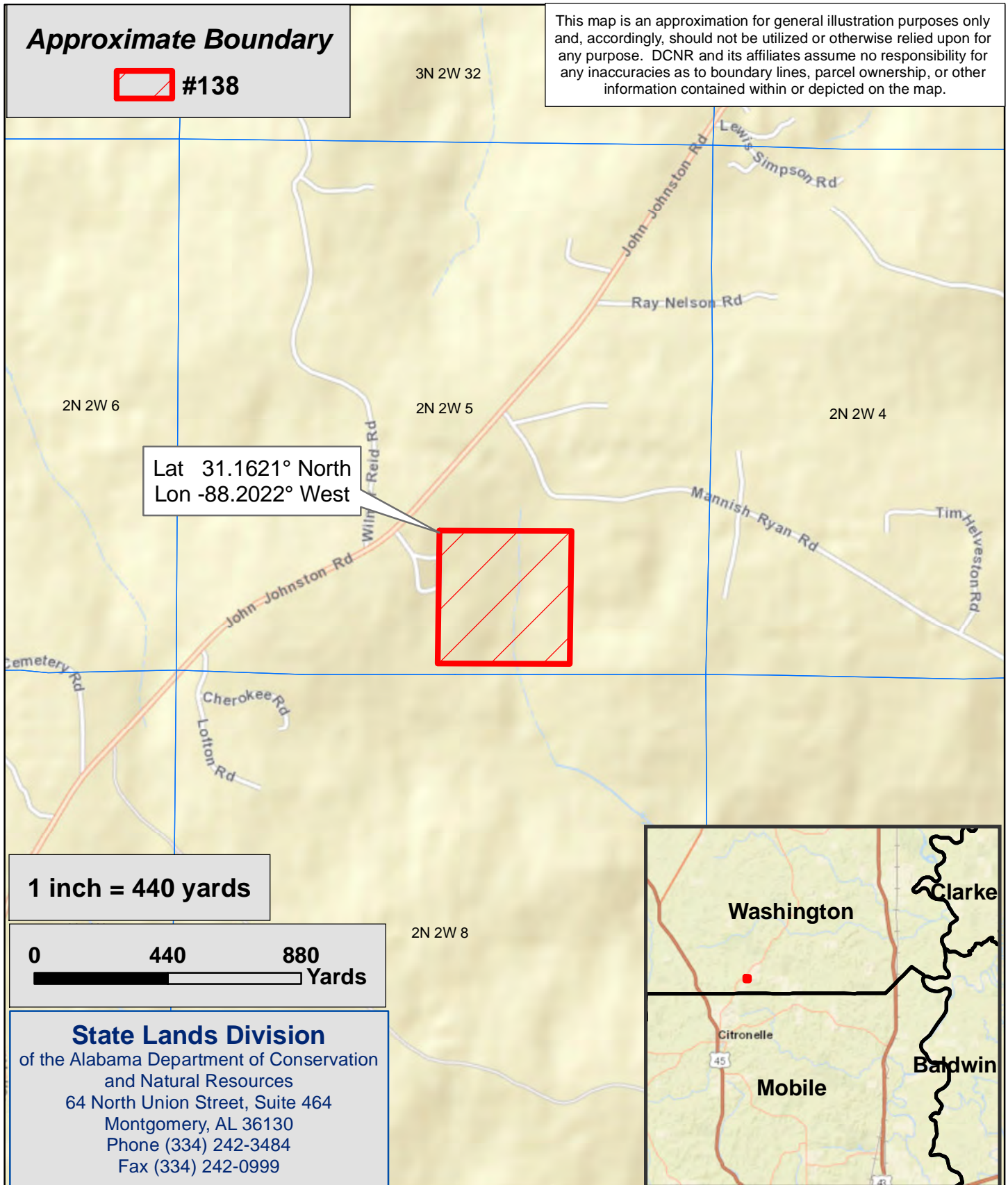
State Lands Division - 2025-2030 Hunting Lease Bid Map
#138 - Washington County
Approximately 39 ± Acres
NO PUBLIC ACCESS
BOW HUNTING ONLY!



Approximate Boundary

 **#138**

This map is an approximation for general illustration purposes only and, accordingly, should not be utilized or otherwise relied upon for any purpose. DCNR and its affiliates assume no responsibility for any inaccuracies as to boundary lines, parcel ownership, or other information contained within or depicted on the map.

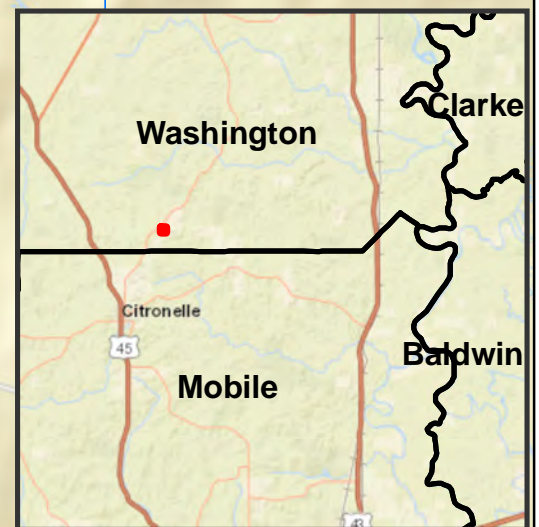


1 inch = 440 yards

0 440 880
Yards

State Lands Division

of the Alabama Department of Conservation
and Natural Resources
64 North Union Street, Suite 464
Montgomery, AL 36130
Phone (334) 242-3484
Fax (334) 242-0999



State Lands Division - 2025-2030 Hunting Lease Bid Map

#139 - Winston County Approximately 40 ± Acres

NO PUBLIC ACCESS

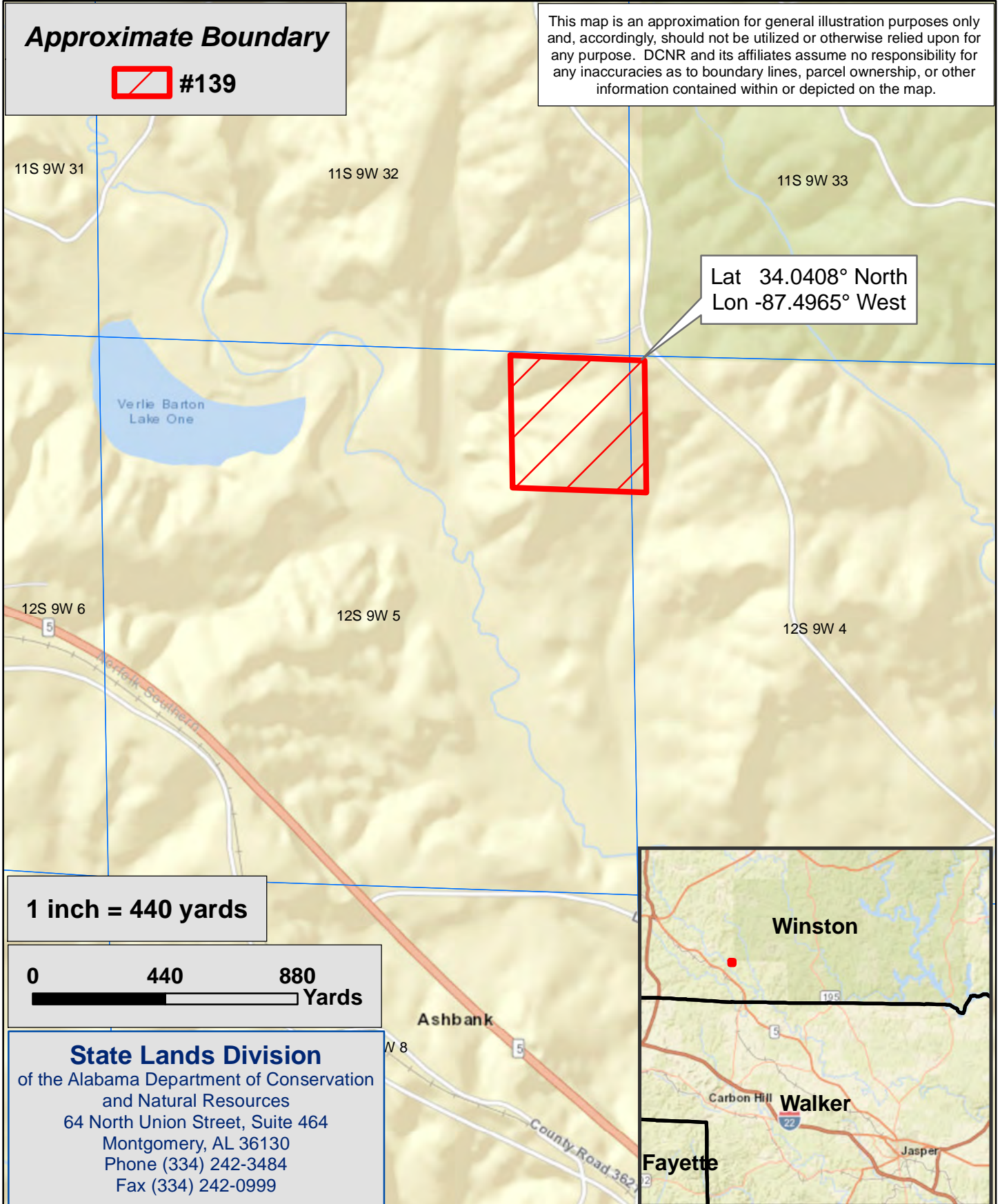


Approximate Boundary



This map is an approximation for general illustration purposes only and, accordingly, should not be utilized or otherwise relied upon for any purpose. DCNR and its affiliates assume no responsibility for any inaccuracies as to boundary lines, parcel ownership, or other information contained within or depicted on the map.

Lat 34.0408° North
Lon -87.4965° West



1 inch = 440 yards

0 440 880
Yards

State Lands Division

of the Alabama Department of Conservation
and Natural Resources
64 North Union Street, Suite 464
Montgomery, AL 36130
Phone (334) 242-3484
Fax (334) 242-0999

State Lands Division - 2025-2030 Hunting Lease Bid Map

#140 - Winston County
Approximately 320 ± Acres
NO PUBLIC ACCESS

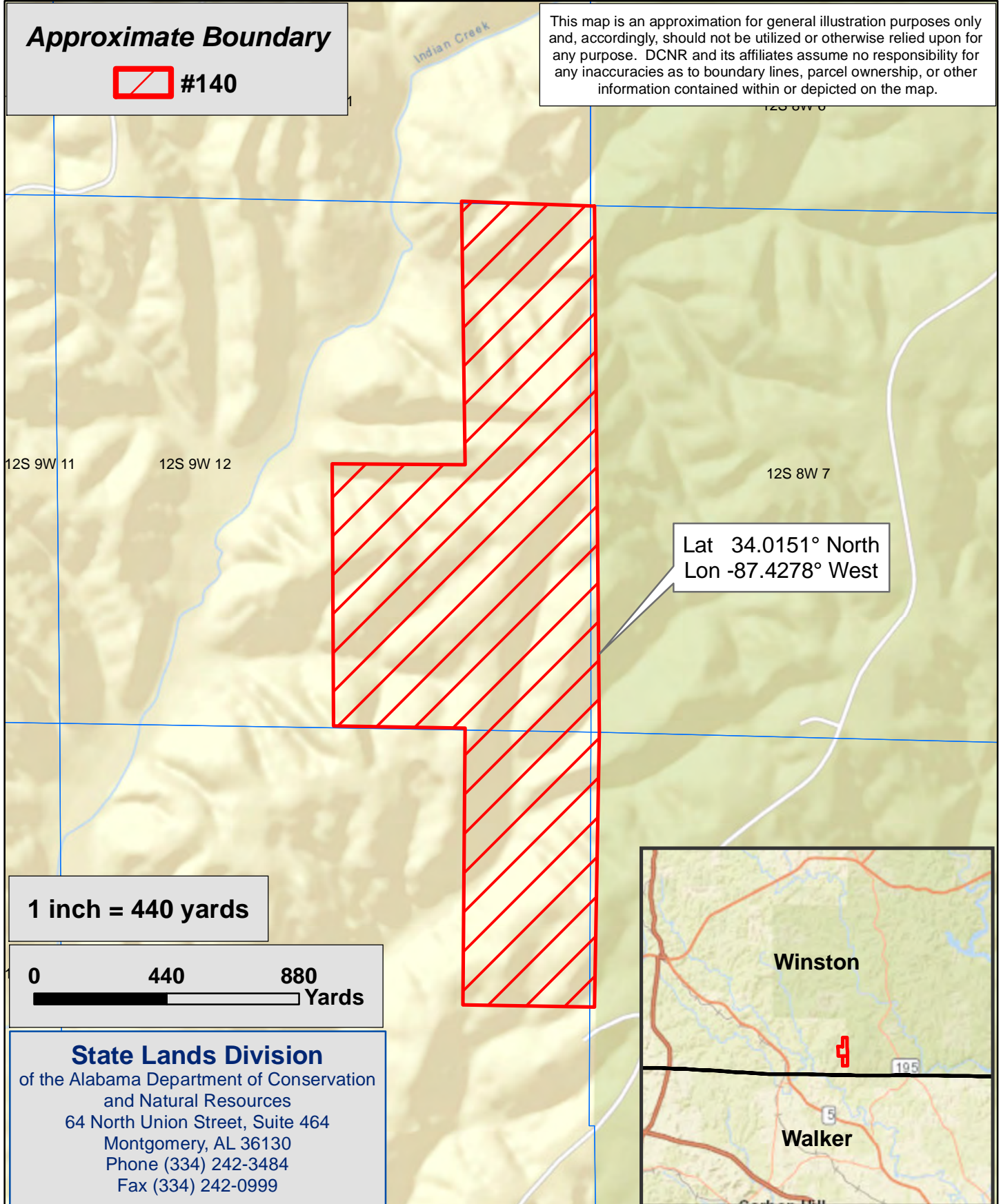


Approximate Boundary



#140

This map is an approximation for general illustration purposes only and, accordingly, should not be utilized or otherwise relied upon for any purpose. DCNR and its affiliates assume no responsibility for any inaccuracies as to boundary lines, parcel ownership, or other information contained within or depicted on the map.



1 inch = 440 yards

0 440 880
Yards

State Lands Division

of the Alabama Department of Conservation
and Natural Resources
64 North Union Street, Suite 464
Montgomery, AL 36130
Phone (334) 242-3484
Fax (334) 242-0999

Winston

Walker